#### **RESOLUTION R-5553**

A RESOLUTION OF THE CITY COUNCIL OF THE CITY OF KIRKLAND ADOPTING THE 2021 ACCOUNTABILITY REPORT FOR THE PROPOSITION 1 LEVY FOR STREET MAINTENANCE AND PEDESTRIAN SAFETY.

WHEREAS, in November 2012, Kirkland voters approved Proposition 1—Levy for Street Maintenance and Pedestrian Safety ("Streets Levy"); and

WHEREAS, Ordinance No. 4364, which was adopted by the Kirkland City Council to place Proposition 1 on the ballot, also described the restricted uses for the funding and established a requirement to produce an accountability report annually that documents the status of actions and programs funded by the Streets Levy; and

WHEREAS, the 2021 Accountability Report for the Streets Levy reflects the allocation of Streets Levy funds to fund street maintenance and safety improvements for arterial, local, and neighborhood streets, including resurfacing, pothole repair, bicycle route enhancements, pedestrian safety improvements, traffic calming projects, school walk routes, sidewalks, and crosswalks; and

WHEREAS, the 20-year targets established for the levy include \$60 million in total spending, of which \$54 million (approximately \$2.7 million per year) is to be for street preservation and \$6 million (approximately \$300,000 per year) is to be for pedestrian safety; and

WHEREAS, the City Council desires to adopt the 2021 Accountability Report for the Streets Levy.

NOW, THEREFORE, be it resolved by the City Council of the City of Kirkland as follows:

Section 1. The City Council adopts the 2021 Accountability Report for the Streets Levy, which is attached as Exhibit A and incorporated by this reference.

Section 2. The City Council authorizes the posting of the 2021 Accountability Report on the City website and the distribution of the Accountability Report through community meetings and electronic media.

Passed by majority vote of the Kirkland City Council in open meeting this 3 day of August, 2022.

Signed in authentication thereof this 3 day of August, 2022.

Penny Sweet, Mayor

Attest:

Kathi Anderson, City Clerk



# Exhibit A

A 2021 ACCOUNTABILITY REPORT OF THE STREETS LEVY


## NEIGHBORHOOD OVERLAY

Levy helps Kirkland restore residential streets PG. 17

Kirkland maintains & restores nearly 22 lanes-miles of roads in 2021 PG. 14

## WHAT THE LEVY ACHIEVES

Kirkland's residents approved the Streets Levy in 2012 to better protect their street network and improve pedestrian safety. For nine years, the Levy has been funding projects that accomplish this.




#### STREET PRESERVATION (paved and/or preserved 118 lane-miles of streets)

The fundamental goal of the Streets Levy is to keep Kirkland's street network in good condition. It achieves this by increasing the lane-mileage the City can repave and preserve every year.

In its first nine years, levy-funds have helped the City repave more than 38 lane-miles of arterials and protect nearly 80 lane-miles of residential streets. The Street Preservation Program has completed 35 percent of its 20-year investment goal. **See Pages 4 & 5.** 

### SIDEWALK ACCESS FOR ALL (ensures people of all abilities can navigate city sidewalks)

The Streets Levy has helped Kirkland rebuild more than 500 sidewalk curb ramps since 2014. See Page 7.



### PEDESTRIAN & BICYCLE SAFETY (levy funded 25 Rapid Flashing Beacons)

Kirkland's leaders made a promise to their voters when they approved the Streets Levy in 2012: Replace 32 damaged in-pavement crosswalk flashers with Rapid Flashing Beacons, and then install 18 more sets of Rapid Flashing Beacons.

Nine years in, Kirkland and its partners have installed 63 sets of Rapid Flashing Beacons. The levy has funded—wholly or partly—25 of them.

The Neighborhood Safety Program has helped Kirkland improve safety for walking and bicycling by funding more than 50 projects aimed at making walking and bicycling more feasible for more people and by implementing neighborhood traffic control devices to slow traffic on residential streets. Kirkland also leverages its overlay program to improve bicycling safety. **See Page 16.** 



An elementary school student uses Rapid Flashing Beacons on Northeast 116th Street. Kirkland is leveraging levy funding to replace 32 sets of damaged in-pavement flashing beacons with Rapid Flashing Beacons, similar to the set pictured here.

## **ANOTHER 22 LANE MILES**

Kirkland slurry sealed or paved 22 lanes-miles of streets in 2021. The levy funded nearly 11.7 of those.

The Levy helped
Kirkland add five
to eight years of life
in 2021 to 12.3 lanemiles of neighborhood
roads in the Bridle
Trails, Rose Hill, Central
Houghton, Highlands and
Everest neighborhoods.
The levy also helped Kirkly

The levy also helped Kirkland repave 3.9 lane-miles on sections of two arterials and one neighborhood road. Those three streets are:

- 112th Ave. NE (NE 87th St to NE 97th St.)
- 124th Ave. NE (NE 108th St. to NE 115th St.)
- 125th Ave. NE (NE 132nd St. to end)

#### **LEGEND**

Refer to legend on Page 5 for more details

Streets repaved with 2021 levy and City funds Streets slurry sealed with levy funds in 2021

## PROGRESS CONTINUES

The levy is on track to preserve 240 lane-miles of neighborhood roads and repave 90 lane-miles of arterials by 2032.

kirkland's residents
approved an
ambitious set of goals
in 2012 when they
passed the levy: slurry
seal every eligible
neighborhood road;
repave 90 lane-miles
of arterials; repair
potholes; and reduce longterm maintenance costs. This
map tracks progress toward
achieving those goals.



Streets repayed in 2021

Streets repayed in 2020

Streets repayed in 2018

Streets repayed in 2017

Streets repayed in 2016

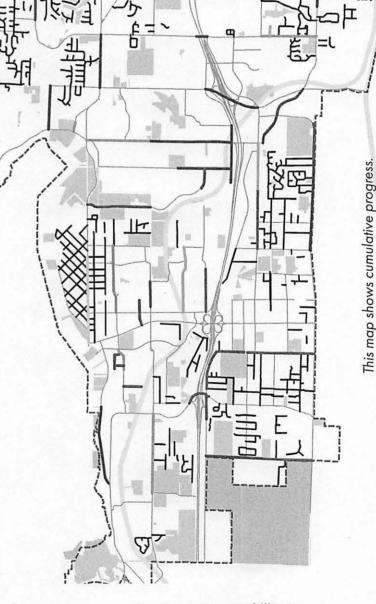
Streets repayed in 2015

Streets repayed in 2014

Streets repayed in 2013

 Neighborhood/collector roads sealed with slurry seal since 2013

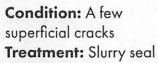
Cross Kirkland Corridor



# THE BENEFIT OF COLUMN ACTION


As road conditions decline, the costs to repair roads skyrocket. The levy is helping Kirkland preserve roads before this happens.





Cost: \*\$4,700/

city block

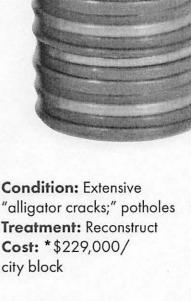


cracks"; rutting


Treatment: Crack seal/resurface

Cost: \*\$68,000/

city block



<sup>\*</sup>The costs reported on this page are based on an average block size of one-sixteenth of a mile.



A tactile warning mat uses texture to alert the visually impaired that they are about to enter the roadway. These mats have been a common feature of sidewalk access ramps since the 1990 passage of the Americans with Disabilities Act.

## IMPROVING ACCESS FOR ALL

## Rebuilding sidewalk curb ramps provides access for all travelers.

Every year, the City of Kirkland improves sidewalk access for those who travel by wheelchair, with the aid of a white cane or other forms of mobility—or sight-assistance. Kirkland's Street Preservation program has rebuilt 509 curb ramps since 2013, when Streets Levy funds first became available. The levy has paid for 229 of them.


In 2021, the Streets Levy paid for the reconstruction of 14 curb ramps.

This is part of a long-term effort to ensure all travelers

can safely ascend and descend each of Kirkland's nearly 4,000 curb ramps.

Fundamental to that effort is mounting a tactile warning strip, which is often the only clue a vision-impaired traveler is entering a traffic zone.

For those who travel by wheelchair, having a landing at the top of the curb ramp—a flat space to turn—can make the difference between traveling safely on a sidewalk or unsafely in the street.



The screenshot above depicts the City of Kirkland's dashboard entry for 132nd Square Park Playfields Renovation project. Community members can learn about each project's scope, schedule and budget by using the dashboard.

## PROJECTS DASHBOARD

Community members now have a fast and easy way to see how the City is improving their neighborhoods, one project at a time.

The City of Kirkland created a new way in 2022 for community members to engage with and learn about capital projects.

The Capital Project Dashboard, available at communityinvestment.kirklandwa.gov, allows viewers to explore all of the capital projects in their neighborhood.

Viewers can also sort project descriptions by what phase of the construction lifecycle they are in or what type of project it is. "So let's say a community member wants to see all of Kirkland's transportation projects," says Christian Knight, community engagement coordinator for the City of Kirkland. "All they have to do is click the 'Transportation' button and they'll all appear."

The Capital Projects Dashboard replaces the Capital Improvement Program's interactive map, which also allowed community members to nominate projects for \$50,000 grants from the Neighborhood Safety Program.

Community members can now nominate
Neighborhood Safety Program projects through the
Our Kirkland portal, which community members can
access at kirklandwa.qscend.com/ourkirkland.

## TAKING SUGGESTIONS

The Streets Levy is funding resident's Suggest-A-Project ideas through the Neighborhood Safety Program.

he Neighborhood Safety Program has built 53 of the 56 approved projects that residents requested since 2014. Kirkland is building the 2021 Neighborhood Safety Program's three projects in late 2022. Those projects are listed below:

■Intersection improvement at 108th Ave. NE. at NE 137th Pl.

■Rapid Flashing Beacons at 124th Ave. NE at NE 104th St.

■Rapid Flashing Beacons at 132nd Ave.

NE between NE 129th and 132nd sts.

#### LEGEND


Green icons indicate levy-contribution to the respective project.

- \* **RFB**
- Crosswalk
- Connection to CKC trail
- Left-turn pocket
- Bike improvement

- Extruded curb or walkway
- T Intersection improvement
- Speed radar sign
- Reflective pavement marking








The City of Kirkland slurry sealed in 2021 12.3 lane-miles of residential streets in five neighborhoods: Bridle Trails, South and North Rose Hill, Central Houghton and Highlands.

It was the most Kirkland has slurry sealed in a year

since 2017.

And the reason is fairly simple: By combining 2020's schedule of streets with 2021's, Kirkland allowed critical mass of streets in need of slurry seal to emerge.



## FLASHING BEACONS IN 2022

Kirkland continues to improve safety at crosswalks throughout the City.

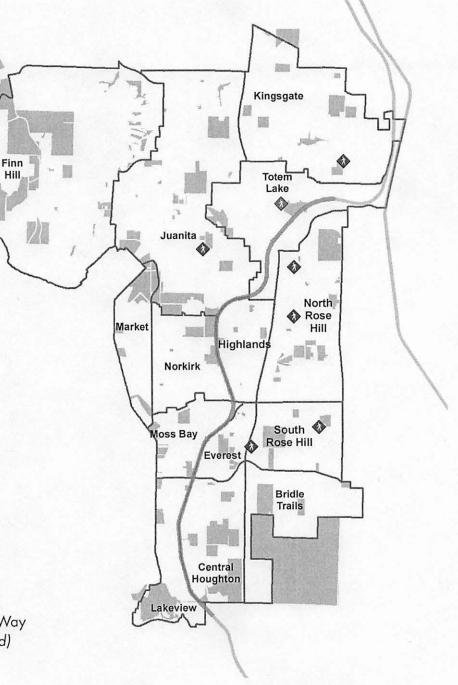
crosswalks
throughout the City
have become safer since
voters made levy funds
available to Kirkland. The
City has now installed 60
rapid flashing beacons
since 2013. And the levy
has funded 22 of them. In
2021, Kirkland funded or
installed six sets of rapid flashing
beacons.

132nd Ave. NE near 129th Pl. NE (funded, not installed)

124th Ave. NE, at NE 104th St. (funded, not installed)

124th Ave. NE at NE 112th St. (two sets; installed)

- NE 80th St. at 128th Ave. NE (installed)
- 116th Ave NE at NE 75th St. (installed)
- NE 116th St. at 108th Ave. NE (installed)
- 120th Ave NE between Totem Lake Way and NE 128th St. (three sets, installed)



## PROGRESS TOWARD THE GOAL

By 2033, the levy will have paid for 50 Rapid Flashing Beacons throughout the City.

/ith its Complete Streets Ordinance, school walk routes. Rapid Flashing Beacon Initiative, and crosswalk flag program, Kirkland has asserted its commitment to walkability. The voter-approved Levy empowers the City to improve safety at 50 crosswalks by 2033. This map shows Kirkland's completed Rapid Flashing Beacons, as well as the planned locations of future levyfunded Rapid Flashing Beacons.

(Some icons represent more than one set of Rapid Flashing Beacons.)

Refers to maps on pages 12 & 13



Planned Rapid Flashing Beacons



Rapid Flashing Beacons funded by the levy



Rapid Flashing Beacons funded by the City of Kirkland



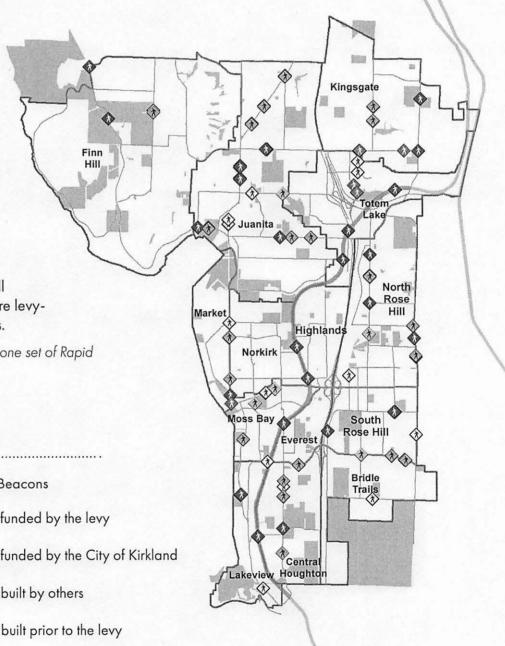
Rapid Flashing Beacons built by others



Rapid Flashing Beacons built prior to the levy



Cross Kirkland Corridor




## MAKING IT ALL POSSIBLE

The Levy allows Kirkland to complete pedestrian safety and street preservation projects that it otherwise would not be able to pursue. In 2021, the Levy helped Kirkland to pave 9.15 lane-miles of arterials, stripe 10 crosswalks and improve sidewalk access at 22 curb ramps with the Street Preservation Program. ◀

#### **TOTAL INVESTMENT**

(Progress toward levy goal)



LEGEND

Remaining on 20-year goal

2020

2018

2021


2019

2017

Street Preservation	Annual Average Pre-Levy	Total Levy Investment (2013-2020)	
Investment (in millions of dollars)	\$1.75	\$17.22	\$1
Arterials paved (in lane miles)	6.2	34.17	
Neighborhood streets paved (lane miles)	0	0	
Neighborhood/streets slurry sealed (in lane miles)	13.7	69.34	
Arterial/collector score on the pavement condition index	57	76.6	
Crosswalk striping (in crosswalks)	19.5	97	
Sidewalk access (in curb ramps)	30	215	


#### **ARTERIAL REPAVING**

(Progress toward levy goal)



#### **NEIGHBORHOOD STREET PRESERVATION**

(Progress toward levy goal)



2016

2014

2015

2013

Kirkland's 2021 Investments		20-Year Target	Total Levy Investment (2013-2021)	Levy's progress toward 20-year goal (2013-2020)		
.evy	Other Funds	Total		(2010-2021)	20 /edi gedi (2010 2020)	
.68	\$2.45	\$4.13	\$54.00	\$18.90	35.0%	
3.9	5.25	9.15	90	38.07	42%	
		.32		0.32	Not applicable	
7.8	4.5	12.3	240	77.14	32%	
		75	70	76.6		
,	4	10	230	103	45%	
.4	8	22	500	229	46%	

2021 NEIGHBORHOOD SAFETY PROGRAM							
Location	Levy	City funds	Total Project				
108th Ave. NE/NE 137th PI (intersection improvement)		\$50,000	\$50,000†				
2021 Total			\$50,000				
Previous Years	\$301,093	\$1,200,053	\$1,427,146				
Progress to Date	\$301,093	\$1,250,053	\$1,587,146				


†Budgeted

2021 RAPID FLASHING BEACONS			HOOL WALK linear feet)	INVESTMENT		
Neighborhood	No	Yes	School	Levy	Other funds	Total
132nd Ave. NE (between NE 129th and 132nd streets)	1			NSP	\$50,000†	\$50,000
124th Ave. NE at NE 104th St.	1			NSP	\$50,000†	\$50,000
124th Ave. NE at NE 112th St.	2				\$60,000*	\$60,000
NE 80th St. at 128th Ave. NE		1	Rose Hill		\$38,000*	\$38,000
116th Ave. NE at NE 75th St.	1				\$48,000*	\$48,000
NE 116th St. at 108th Ave. NE	1	1			\$48,695‡	\$48,695
120th Way NE (NE 128th St. to Totem Lk. Way)	3				Private development	
2021 Total	9	1		2	\$294,695	\$294,695
Previous Years	26	27		\$1,178,349	\$1,651,861	\$2,830,210
Progress To Date	35	28		\$1,178,349	\$1,946,556	\$3,124,905

<sup>†</sup> Budgeted

<sup>‡</sup> Includes total project costs
\*Includes rapid flashing beacon system only

2021 SIDEWALKS	SCHOOL WALK ROUTE (linear feet)			INVESTMENT			
Neighborhood	No	Yes	School	Levy	City Funds	Grant Funds	Total
Willows Road Connector	1,825				\$288,392	\$1,293,572	\$1,581,964
Totem Lake Gateway	1,100				\$ <i>7</i> 48,680	\$1,291,320	\$2,040,000
Totem Lake Park	310	MEN			\$116,070	0	\$116,070
120th Ave. NE/Totem Lk. Blvd.	425			\$902,471	\$78,475	0	\$980,947
120th Ave. NE/NE 75th St.	100				\$3,750	0	\$3,750
2021 Total	3,760			\$902,471	\$1,235,368	\$2,584,892	\$4,722,731
Previous Years	21,106			\$41,458	\$9,771,411	\$1,983,107	\$11,795,976
Progress to Date	24,866	k lan		\$943,929	\$11,006,779	\$4,567,999	\$16,518,707



Kirkland's capital improvement program used levy funding in 2021 to repave 125th Avenue Northeast.

## NEIGHBORHOOD OVERLAY

verlay—also known as repaving—is the crem de la crem of street preservation, costing in 2021 \$49,000 per city block, on average. Which is why until 2021, Kirkland's capital improvement program reserved it for the city's most traveled streets—its arterials.

In 2021, however, the capital improvement program began integrating neighborhood streets into its overlay schedule. First up was 125th Avenue Northeast, near Northeast 132nd Street.

By then, the cul de sac street's surface had already degraded too much for slurry seal to be effective. Patching the street, City engineers concluded, would



quickly become more expensive than repaving it.

"We recognized for this street and others similar to it, repaying it was actually the most cost-effective strategy for keeping it in working order," says Will Denton, Kirkland's streets engineer.

"And now we are planning to include neighborhood streets with similar characteristics: Too degraded for slurry seal and too expensive to keep patching."

Kirkland's maintenance division regularly paves shorts sections of neighborhood streets.

## WHERE

## **PROPERTY**

**TAXES** 

32.62% STATE SCHOOL FUND

GO

13.17% KING COUNTY

.94%
FLOOD
DISTRICT

1.27%

PORT DISTRICT 2.93% HOSPITAL DISTRICT



ome local governments, including Kirkland, use a measure called the Price of Government calculation to help define a range of affordability for government services. The Price of Government is the sum of all taxes, fees and charges collected by the City, divided by the aggregated personal income of its

constituents.

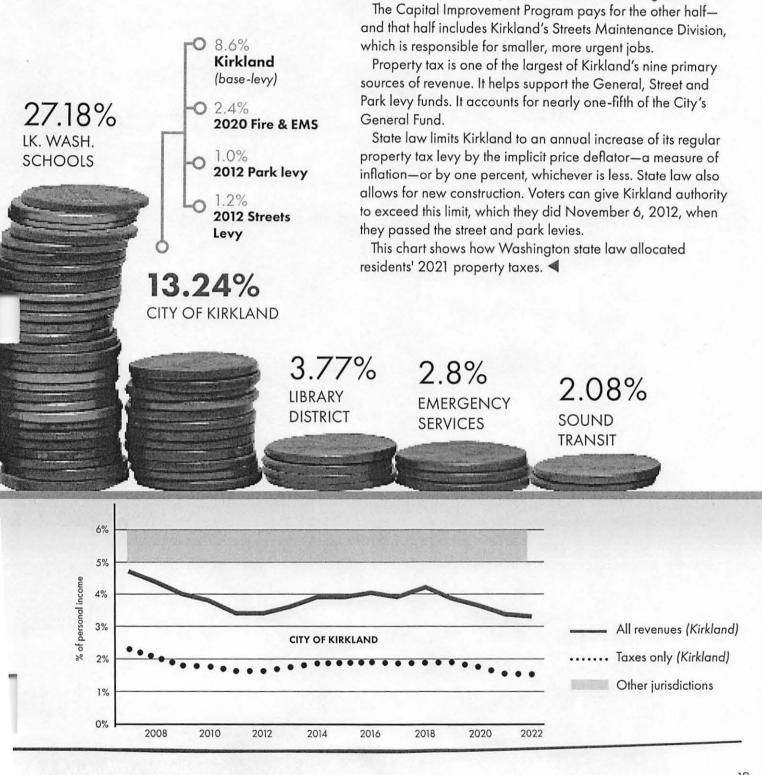
Many jurisdictions aim for a range of five to six percent. At four percent, Kirkland's Price of Government is well below that range.

The graph at the right illustrates Kirkland's Price of Government between 2007 and 2022. ◀

The Streets Levy accounts for less than 1.2 percent of

than half of the City's Street Preservation Program.

Kirkland residents' property taxes, and yet it pays for more



#### 2022 KIRKLAND CITY COUNCIL

(425) 587-3001



Mayor Penny Sweet



Deputy Mayor Jay Arnold



Amy Falcone



Jon Pascal



Toby Nixon



Kelli Curtis



Neal Black

## 2021 TRANSPORTATION COMMISSION

(425) 587-3865

Kurt Ahrensfeld, Chair

.

Faith DeBolt, Vice Chair

Shree Balamurugan ◆ Patrick Vu ◆ Brian Magee ◆ AJ Antrim ◆ Rafael Fernandez ◆ Michelle Quinton

#### 2021 CITY STAFF

#### **CITY MANAGER'S OFFICE**

Kurt Triplett, City Manager 425-587-3001

Beth Goldberg, Deputy City Manager (425) 587-3101

Jim Lopez, Deputy City Manager (425) 587-3212

#### **PUBLIC WORKS**

Julie Underwood, Director (425) 587-3802

Alternate Formats: Persons with disabilities may request materials in alternative formats. Persons with hearing impairments may access the Washington State Telecommunications Relay Service at 711. Title VI: It is the City of Kirkland's policy to ensure full compliance with Title VI of the Civil Rights Act of 1964 by prohibiting discrimination against any person

on the basis of race, color, national origin or sex in the provision of benefits and services resulting from programs and activities. Any person who believes his/her Title VI protection has been violated, may file a complaint with the City of Kirkland. To request an alternate format or for questions about Kirkland's Title VI Program Coordinator at 425-587-3831 or titlevicoordinator@kirklandwa.gov.