## **ORDINANCE 0-4754**

AN ORDINANCE OF THE CITY OF KIRKLAND AUTHORIZING AND PROVIDING FOR THE ACQUISITION OF INTERESTS IN LAND FOR THE PURPOSE OF CONSTRUCTION OF THE 124TH AVENUE NE ROADWAY IMPROVEMENTS PROJECT WITHIN THE CITY OF KIRKLAND; PROVIDING FOR CONDEMNATION AND TAKING OF TEMPORARY AND PERMANENT INTERESTS IN LAND AND REAL PROPERTY RIGHTS NECESSARY THEREFOR; PROVIDING FOR THE COST OF PROPERTY ACQUISITION; AUTHORIZING THE INITIATION OF APPROPRIATE PROCEEDINGS IN THE MANNER PROVIDED BY LAW FOR SAID CONDEMNATION.

WHEREAS, the 124th Avenue NE Roadway Improvements Project is an approved and funded project in the 2019-2024 Capital Improvement Program ("CIP"), listed in multiple project numbers:

STC0591100 – 124th Ave NE Roadway Improvements STC0591200 – 124th Ave NE North Section ROW STC0591300 – 124th Ave NE North Construction STC1040000 – General ROW Acquisition; and TRC0911100 – NE 124th/124th Ave Intersection;

WHEREAS, the 2019-2024 CIP was approved by the Kirkland City Council on December 11, 2018, by Resolution R-5436; and

WHEREAS, the Project improvements are necessary to provide additional traffic lanes improved pedestrian and transit facilities, and additional bicycle lanes, in order to accommodate present growth, development, and traffic needs and to improve safety and enhance connectivity; and

WHEREAS, it is necessary for the City to acquire temporary and permeant easements and other rights from private property owners in order to complete the Project; and

WHEREAS, the City has pursued negotiating voluntary acquisitions to acquire the necessary property rights and expects that these negotiations will be successful, but desires to ensure that property acquisitions for the Project are timely completed if such negotiations are unsuccessful; and

WHEREAS, the City Council finds that the public health, safety, necessity, and convenience require construction of the Project and acquisition of the property described in this ordinance; and

WHEREAS, the City has provided notice to affected property owners of this final action authorizing condemnation in

 accordance with RCW 8.25.290, through both mailed and published notice; and

WHEREAS, any and all interested parties had the opportunity to address the Kirkland City Council on the subject at the March 16, 2021 meeting.

NOW, THEREFORE, the City Council of the City of Kirkland do ordain as follows:

<u>Section 1</u>. <u>Acquisition for Public Use</u>. The public health, safety necessity, and convenience require the widening and improvement of 124th Avenue NE for the 124th Avenue NE Roadway Improvements Project ("Project") be constructed. The Project is a public use for which the City is authorized to condemn property and property interests under RCW 8.12.030.

Section 2. Declaration of Necessity. The City Council, after hearing the report(s) of City staff, reviewing the planned Project, issuing proper notices, is familiar with the Project and hereby declares that the temporary and permanent property rights in, under, over, along, across, and upon the identified real property within the City of Kirkland, King County, Washington, are necessary for public road purposes for construction of the Project. The property from which the temporary and permanent easements are required is listed on Exhibit A attached hereto and incorporated herein by this reference as if set forth in full. The property rights to be acquired are legally described and depicted on Exhibit B attached hereto and incorporated herein by this reference as if set forth in full.

<u>Section 3</u>. <u>Condemnation</u>. The lands and property rights described in Section 2 are hereby condemned, appropriated, taken, and damaged for public road purposes and for the purpose of constructing the Project, together with all necessary appurtenances, utilities, and related work to complete the Project in accordance with City standards. Condemnation of the lands and property rights described in Section 2 is subject to the making or paying of just compensation to the owners thereof in the manner provided by law.

<u>Section 4</u>. <u>Costs of Acquisition</u>. The Project is fully funded and the expense of acquiring said property rights shall be paid for from the appropriate funding source within the city's portion of general current revenue for each CIP project.

<u>Section 5. Authority of City Attorney.</u> The City Attorney is authorized and directed to begin and prosecute legal proceedings in the manner provided by the law to purchase, condemn, take, appropriate, and otherwise acquire the lands and other property rights and privileges necessary to carry out the purposes of this Ordinance. The City Attorney is further authorized in conducting said condemnation proceedings, and for the purpose of

minimizing damages, to stipulate as to the use of the property hereby authorized to be condemned and appropriated, and as to the reservation of any right of use of the owner or any person entitled to possession of the property, provided that such reservation does not interfere with the use of said property as provided in this ordinance. The City Attorney is further authorized to adjust the location and/or width of any portion of any of the property so taken in order to minimize damages, provided that said adjustments do not interfere with the use of said property by the City as provided in this ordinance.

<u>Section 6</u>. If any provision of this ordinance or its application to any person or circumstance is held invalid, the remainder of the ordinance or the application of the provision to other persons or circumstances is not affected.

<u>Section 7</u>. This ordinance shall be in force and effect five days from and after its passage by the Kirkland City Council and publication pursuant to Section 1.08.017, Kirkland Municipal Code in the summary form attached to the original of this ordinance and by this reference approved by the City Council.

Passed by majority vote of the Kirkland City Council in open meeting this 16th day of March, 2021.

Signed in authentication thereof this 16 day of March, 2021.

Penny Sweet, Mayor

Attest:

Kathi Anderson, City Clerk

Approved as to Form:

Kevin Raymond, City Attorney

Publication Date: 3/22/21

## PUBLICATION SUMMARY OF ORDINANCE NO. 4754

AN ORDINANCE OF THE CITY OF KIRKLAND AUTHORIZING AND PROVIDING FOR THE ACQUISITION OF INTERESTS IN LAND FOR THE PURPOSE OF CONSTRUCTION OF THE 124TH AVENUE NE ROADWAY IMPROVEMENTS PROJECT WITHIN THE CITY OF KIRKLAND; PROVIDING FOR CONDEMNATION AND TAKING OF TEMPORARY AND PERMANENT INTERESTS IN LAND AND REAL PROPERTY RIGHTS NECESSARY THEREFOR; PROVIDING FOR THE COST OF PROPERTY ACQUISITION; AUTHORIZING THE INITIATION OF APPROPRIATE PROCEEDINGS IN THE MANNER PROVIDED BY LAW FOR SAID CONDEMNATION.

<u>SECTION 1</u>. Authorizes acquisition for public use of property necessary for the improvement of 124th Avenue NE for the 124th Avenue NE Roadway Improvements Project.

<u>SECTION 2</u>. Declares the property necessary for public road purposes.

<u>SECTION 3</u>. Declares the land and property rights for the project condemned.

<u>SECTION 4</u>. Identifies the source of revenue for the acquisition.

<u>SECTION 5</u>. Authorizes the City Attorney to initiate condemnation proceedings to acquire the property necessary for the public purpose.

<u>SECTION 6.</u> Provides a severability clause for the ordinance.

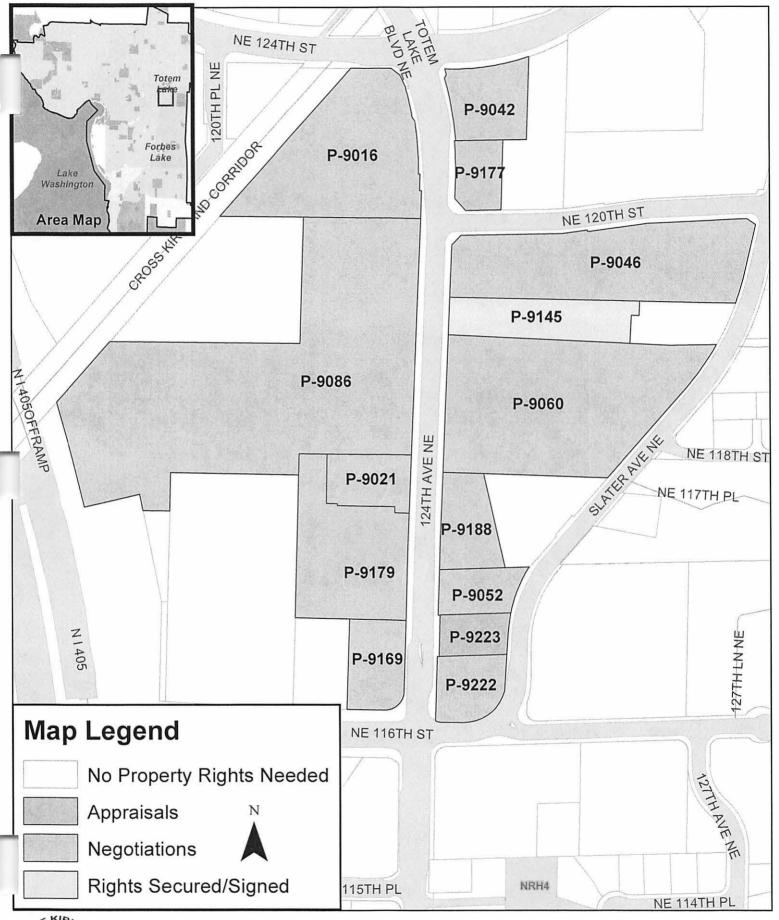
<u>SECTION 7</u>. Authorizes publication of the ordinance by summary, which summary is approved by the City Council pursuant to Section 1.08.017 Kirkland Municipal Code and establishes the effective date as five days after publication of summary.

The full text of this Ordinance will be mailed without charge to any person upon request made to the City Clerk for the City of Kirkland. The Ordinance was passed by the Kirkland City Council at its meeting on the 16 day of March, 2021.

I certify that the foregoing is a summary of Ordinance 4754 approved by the Kirkland City Council for summary publication.

Kathi Anderson, City Clerk

# Attachment A





Vicinity Map
124th Ave NE Roadway Imrpovements

124th Avenue Northeast Improvements
ATTACHMENT 8

Tracking Parcel #	Tax Parcel 6	Property Owner	Property Address	Property Rights To Be Aquired	Property Rights Occumentation	1st Request for Reponse	2nd Request for Reponse	3rd Request for Reponse	Other Notes
-				1	Right-of-Way				
				1	Acquisition (ROW), Temporary		1		ľ
				Appraisal, Appraisal	Construction Easement (TCE),		i		1
	2026050016	P S Prop XVI Inc.	12249 NE 124TH ST	Review	Slope Easement (SE)	9/3/2020	12/2/2020		1
<del>-</del>	2820039010	г з гюр хөгнц.	12243 WE 124111 31	Appraisal, Appraisal	Slope Easement (Sc)	3/3/2020	12/2/2020		<del></del>
2	2826059021	WWX LIMITED LLC	11727 124TH AVE NE	Review	ROW, TCE	9/3/2020	12/2/2020		
	1010033011	Triba camico ccc	111111111111111111111111111111111111111	Adminstrative Offer	1011,100	3/3/1010	11,1,1010		
3	2826059042	124 @ 124 LLC	12409 NE 124TH ST	Summary (AOS)	ROW, TCE	10/9/2020	12/2/2020		
	1010033041		18403 112 384111 37	Appraisal, Appraisal	1011,102	10/3/1010	1		
4	2826059046	LMJ ENTERPRISES	11930 124TH AVE NE	Review	ROW, TCE	9/3/2020	12/2/2020		
				Appraisal, Appraisal					
5	2826059052	Kirkland Totem Real Estate Partners, LLC	11800 124TH AVE NE	Review	ROW, TCE	9/2/2020			
				Appraisal, Appraisal	l''''	• •			
6	2826059060	Kirkland Totem Real Estate Partners, LLC	11800 124TH AVE NE	Review	ROW, TCE, SE	9/2/2020			
				Appraisal, Appraisal	1				
7	2826059086	Totem Square Partners	11961 124TH AVE NE	Review	ROW, TCE, SE	9/3/2020	12/2/2020		
			1	Appraisal, Appraisal					
		Sang M. & Chun O. Kim	11613 124TH AVE NE	Review	ROW, TCE, SE	9/2/2020	12/2/2020		
9	2826059177	RTLUC	12415 NE 124TH ST	AOS	TCE	9/3/2020	12/2/2020		
			1	Appraisal, Appraisal	1				
10	2826059179	WWX LIMITED LLC	11727 124TH AVE NE	Review	ROW, TCE	9/3/2020	12/2/2020		
			i	Appraisal, Appraisal	l I				
-11	2826059188	CHAPMAN DAVID	Not addressed	Review	ROW, TCE	9/3/2020	12/2/2020		
			1	Appraisal, Appraisal					
12	2826059222	YEN YIAO IEAN	11600 124TH AVE NE	Review	ROW, SE	10/15/2020	12/2/2020		
1	l	L	l	Appraisal, Appraisal	l l				
. 13	2826059223	TACO BELL OF AMERICA LLC	11624 124TH AVE NE	Review	ROW, TCE		-		21-1-465-48
			1		1				Signed City offer on
14		BUCHAN BROTHERS INVESTMENT	11902 124TH AVE N	Appraisal, Appraisal Review	ROW	9/3/2020	12/2/2021		1/22/2021. Not part of Condemnation Ordinano

Site Address	Tax Parcel No.
12249 NE 124TH STREET	282605-9016
11747 124TH AVENUE NE	282605-9021
12409 NE 124TH STREET	282605-9042
11930 124TH AVENUE NE	282605-9046
11800 124TH AVENUE NE	282605-9052
11800 124TH AVENUE NE	282605-9060
11961 124TH AVENUE NE	282605-9086
11613 124TH AVENUE NE	282605-9169
12415 NE 124TH STREET	282605-9177
11727 124TH AVENUE NE	282605-9179
NOT ADDRESSED	282605-9188
11600 124TH AVENUE NE	282605-9222
11624 124TH AVENUE	282605-9223

## Legal Description of Entire Property

OWNER: P S Prop XVI Inc.

PARCEL NO. 2826059016

THAT PORTION OF THE SOUTHWEST QUARTER OF SECTION 28, TOWNSHIP 26 NORTH, RANGE 5 EAST, WILLAMETTE MERIDIAN, IN KING COUNTY, WASHINGTON, DESCRIBED AS FOLLOWS:

BEGINNING AT THE SOUTHEAST CORNER OF SAID SUBDIVISION;

THENCE NORTH 1°43'38" EAST, ALONG THE EAST LINE OF SAID SUBDIVISION, A DISTANCE OF 1,347.20 FEET TO THE SOUTHEAST CORNER OF THE NORTHEAST QUARTER OF SAID SUBDIVISION AND THE TRUE POINT OF BEGINNING;

THENCE CONTINUING NORTH 1°43'38" EAST, ALONG THE EAST LINE OF SAID SUBDIVISION A DISTANCE OF 336.80 FEET TO THE SOUTH LINE OF THE NORTH 30 ACRES OF THE NORTHEAST OUARTER OF SAID SUBDIVISION:

THENCE NORTH 89°29'32" WEST, TO THE WEST LINE OF THE EAST 75 FEET OF THE NORTHEAST OUARTER OF SAID SUBDIVISION;

THENCE NORTH 01°43'38" EAST, ALONG SAID WEST LINE TO THE SOUTHERLY MARGIN OF NORTHEAST 124TH STREET, AS CONVEYED TO KING COUNTY BY DEED RECORDED UNDER RECORDING NUMBER 6582932;

THENCE WESTERLY ALONG SAID SOUTHERLY MARGIN TO THE SOUTHEASTERLY MARGIN OF THE NORTHERN PACIFIC RAILWAY CO. RIGHT-OF-WAY, AS CONVEYED BY DEEDS RECORDED UNDER RECORDING NUMBERS 266024 AND 268920:

THENCE SOUTHWESTERLY ALONG SAID SOUTHEASTERLY MARGIN TO A POINT BEING NORTH 89°19' WEST, 824.04 FEET, AND SOUTH 1°38'28", 328.85 FEET FROM THE NORTHEAST CORNER OF THE SOUTHEAST QUARTER OF SAID SUBDIVISION;

THENCE SOUTH 89°10' EAST, A DISTANCE OF 491.06 FEET;

THENCE NORTH 1°38'28" EAST, A DISTANCE OF 328.85 FEET;

THENCE SOUTH 89°19' EAST, A DISTANCE OF 332.98 FEET TO THE TRUE POINT OF BEGINNING;

EXCEPT THAT PORTION THEREOF LYING WITHIN 124TH AVENUE NORTHEAST, AS CONVEYED TO KING COUNTY BY DEED RECORDED UNDER RECORDING NUMBER 6582931;

AND EXCEPT THAT PORTION THEREOF DEEDED TO THE CITY OF KIRKLAND BY DEED RECORDED UNDER RECORDING NUMBER 20080611001939.

# Legal Description of Right of Way Acquisition

A PORTION OF THE FOLLOWING DESCRIBED PARCEL;

THAT PORTION OF THE SOUTHWEST QUARTER OF SECTION 28, TOWNSHIP 26 NORTH, RANGE 5 EAST, WILLAMETTE MERIDIAN, IN KING COUNTY, WASHINGTON, DESCRIBED AS FOLLOWS:

BEGINNING AT THE SOUTHEAST CORNER OF SAID SUBDIVISION;

THENCE NORTH 1°43'38" EAST, ALONG THE EAST LINE OF SAID SUBDIVISION, A DISTANCE OF 1,347.20 FEET TO THE SOUTHEAST CORNER OF THE NORTHEAST QUARTER OF SAID SUBDIVISION AND THE TRUE POINT OF BEGINNING:

THENCE CONTINUING NORTH 1°43'38" EAST, ALONG THE EAST LINE OF SAID SUBDIVISION A DISTANCE OF 336.80 FEET TO THE SOUTH LINE OF THE NORTH 30 ACRES OF THE NORTHEAST QUARTER OF SAID SUBDIVISION;

THENCE NORTH 89°29'32" WEST, TO THE WEST LINE OF THE EAST 75 FEET OF THE NORTHEAST OUARTER OF SAID SUBDIVISION;

THENCE NORTH 01°43'38" EAST, ALONG SAID WEST LINE TO THE SOUTHERLY MARGIN OF NORTHEAST 124TH STREET, AS CONVEYED TO KING COUNTY BY DEED RECORDED UNDER RECORDING NUMBER 6582932;

THENCE WESTERLY ALONG SAID SOUTHERLY MARGIN TO THE SOUTHEASTERLY MARGIN OF THE NORTHERN PACIFIC RAILWAY CO. RIGHT-OF-WAY, AS CONVEYED BY DEEDS RECORDED UNDER RECORDING NUMBERS 266024 AND 268920;

THENCE SOUTHWESTERLY ALONG SAID SOUTHEASTERLY MARGIN TO A POINT BEING NORTH 89°19' WEST, 824.04 FEET, AND SOUTH 1°38'28", 328.85 FEET FROM THE NORTHEAST CORNER OF THE SOUTHEAST QUARTER OF SAID SUBDIVISION;

THENCE SOUTH 89°10' EAST, A DISTANCE OF 491.06 FEET;

THENCE NORTH 1°38'28" EAST, A DISTANCE OF 328.85 FEET;

THENCE SOUTH 89°19' EAST, A DISTANCE OF 332.98 FEET TO THE TRUE POINT OF BEGINNING;

EXCEPT THAT PORTION THEREOF LYING WITHIN 124TH AVENUE NORTHEAST, AS CONVEYED TO KING COUNTY BY DEED RECORDED UNDER RECORDING NUMBER 6582931:

AND EXCEPT THAT PORTION THEREOF DEEDED TO THE CITY OF KIRKLAND BY DEED RECORDED UNDER RECORDING NUMBER 20080611001939.

SAID ACQUISITION DESCRIBED AS FOLLOWS:

BEGINNING AT THE SOUTHEAST CORNER OF THE ABOVE DESCRIBED PARCEL; THENCE NORTH 02°26'23" EAST, ALONG THE WEST RIGHT OF WAY MARGIN OF 124TH AVENUE

NORTHEAST, A DISTANCE OF 71.67 FEET TO AN ANGLE POINT IN SAID MARGIN;

THENCE NORTH 89°17'28" WEST, ALONG SAID MARGIN, A DISTANCE OF 5.50 FEET TO AN ANGLE POINT IN SAID MARGIN;

THENCE NORTH 02°26'23" EAST, ALONG SAID MARGIN, A DISTANCE OF 26.49 FEET TO A TANGENT CURVE TO THE LEFT WITH A RADIUS OF 783.35 FEET;

THENCE NORTHERLY, ALONG SAID CURVE AND MARGIN, THROUGH A CENTRAL ANGLE OF 01°11'58" AND AN ARC LENGTH OF 16.40 FEET TO AN ANGLE POINT IN SAID MARGIN;

THENCE NORTH 89°17'28" WEST, ALONG SAID MARGIN, A DISTANCE OF 4.00 FEET TO AN ANGLE POINT IN SAID MARGIN AND A NON-TANGENT CURVE TO THE LEFT WITH A RADIUS OF 779.35 FEET. THE CENTER OF WHICH BEARS NORTH 88°45'25" WEST:

THENCE NORTHERLY ALONG SAID CURVE AND MARGIN, THROUGH A CENTRAL ANGLE OF 10°08'50" AND AN ARC LENGTH OF 138.03 FEET TO AN ANGLE POINT IN SAID MARGIN; THENCE NORTH 36°01'32" WEST, ALONG SAID MARGIN, A DISTANCE OF 12.23 FEET TO AN ANGLE POINT IN SAID MARGIN AND A NON-TANGENT CURVE TO THE LEFT WITH A RADIUS OF 773.85 FEET. THE CENTER OF WHICH BEARS SOUTH 80°17'23" WEST:

THENCE NORTHERLY, ALONG SAID CURVE AND MARGIN, THROUGH A CENTRAL ANGLE OF 06°04'21" AND AN ARC LENGTH OF 82.02 FEET TO AN ANGLE POINT IN SAID MARGIN; THENCE NORTH 24°22'29" WEST, ALONG SAID MARGIN, A DISTANCE OF 33.84 FEET TO AN ANGLE POINT IN SAID MARGIN:

THENCE NORTH 52°27'28" WEST, ALONG SAID MARGIN, A DISTANCE OF 9.63 FEET TO A NON-TANGENT CURVE TO THE RIGHT WITH A RADIUS OF 25.00 FEET, THE CENTER OF WHICH BEARS SOUTH 59°40'40" WEST:

THENCE SOUTHEASTERLY, ALONG SAID CURVE, THROUGH A CENTRAL ANGLE OF 14°48'56" AND AN ARC LENGTH OF 6.46 FEET;

THENCE SOUTH 15°30'24" EAST, A DISTANCE OF 47.06 FEET TO A TANGENT CURVE TO THE RIGHT WITH A RADIUS OF 978.00 FEET;

THENCE SOUTHERLY, ALONG SAID CURVE, THROUGH A CENTRAL ANGLE OF 01°54'77" AND AN ARC LENGTH OF 26.42 FEET;

THENCE SOUTH 76°01'57" WEST, A DISTANCE OF 5.00 FEET TO A NON-TANGENT CURVE TO THE RIGHT WITH A RADIUS OF 974.06 FEET, THE CENTER OF WHICH BEARS SOUTH 76°01'57" WEST; THENCE SOUTHERLY, ALONG SAID CURVE, THROUGH A CENTRAL ANGLE OF 02°48'56" AND AN ARC LENGTH OF 47.87 FEET TO A NON-TANGENT CURVE TO THE RIGHT WITH A RADIUS OF 966.97 FEET, THE CENTER OF WHICH BEARS SOUTH 78°50'24" WEST;

THENCE SOUTHERLY, ALONG SAID CURVE, THROUGH A CENTRAL ANGLE OF 04°20'09" AND AN ARC LENGTH OF 70.90 FEET;


THENCE NORTH 82°36'26" EAST, A DISTANCE OF 4.98 FEET TO A NON-TANGENT CURVE TO THE RIGHT WITH A RADIUS OF 268.31 FEET, THE CENTER OF WHICH BEARS SOUTH 80°56'44" WEST; THENCE SOUTHERLY, ALONG SAID CURVE, THROUGH A CENTRAL ANGLE OF 05°45'01" AND AN ARC LENGTH OF 26.93 FEET;

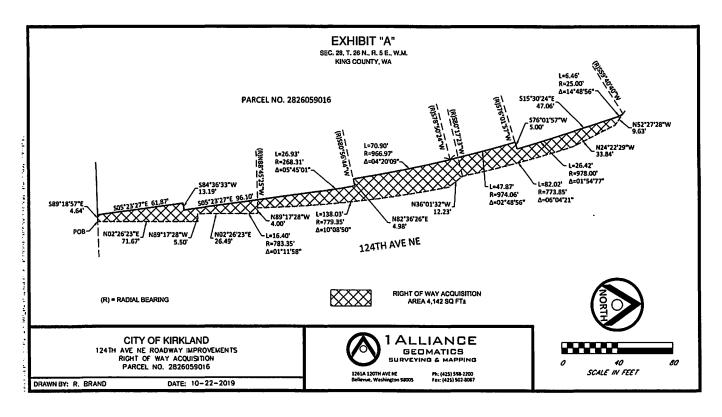
THENCE SOUTH 05°23'27" EAST, A DISTANCE OF 96.10 FEET;

THENCE SOUTH 84°36'33" WEST, A DISTANCE OF 13.19 FEET;

THENCE SOUTH 05°23'27" EAST, A DISTANCE OF 61.87 FEET TO THE SOUTH LINE OF SAID PARCEL; THENCE SOUTH 89°18'57" EAST, ALONG THE SOUTH LINE OF SAID PARCEL, A DISTANCE OF 4.64 FEET TO THE POINT OF BEGINNING.

CONTAINING 4,142 SQUARE FEET, MORE OR LESS.





## Legal Description of Entire Property

OWNER: P S Prop XVI Inc.

PARCEL NO. 2826059016

THAT PORTION OF THE SOUTHWEST QUARTER OF SECTION 28, TOWNSHIP 26 NORTH, RANGE 5 EAST, WILLAMETTE MERIDIAN, IN KING COUNTY, WASHINGTON, DESCRIBED AS FOLLOWS:

BEGINNING AT THE SOUTHEAST CORNER OF SAID SUBDIVISION;

THENCE NORTH 1°43'38" EAST, ALONG THE EAST LINE OF SAID SUBDIVISION, A DISTANCE OF 1,347.20 FEET TO THE SOUTHEAST CORNER OF THE NORTHEAST QUARTER OF SAID SUBDIVISION AND THE TRUE POINT OF BEGINNING;

THENCE CONTINUING NORTH 1°43'38" EAST, ALONG THE EAST LINE OF SAID SUBDIVISION A DISTANCE OF 336.80 FEET TO THE SOUTH LINE OF THE NORTH 30 ACRES OF THE NORTHEAST QUARTER OF SAID SUBDIVISION;

THENCE NORTH 89°29'32" WEST, TO THE WEST LINE OF THE EAST 75 FEET OF THE NORTHEAST QUARTER OF SAID SUBDIVISION;

THENCE NORTH 01°43'38" EAST, ALONG SAID WEST LINE TO THE SOUTHERLY MARGIN OF NORTHEAST 124TH STREET, AS CONVEYED TO KING COUNTY BY DEED RECORDED UNDER RECORDING NUMBER 6582932;

THENCE WESTERLY ALONG SAID SOUTHERLY MARGIN TO THE SOUTHEASTERLY MARGIN OF THE NORTHERN PACIFIC RAILWAY CO. RIGHT-OF-WAY, AS CONVEYED BY DEEDS RECORDED UNDER RECORDING NUMBERS 266024 AND 268920;

THENCE SOUTHWESTERLY ALONG SAID SOUTHEASTERLY MARGIN TO A POINT BEING NORTH 89°19' WEST, 824.04 FEET, AND SOUTH 1°38'28", 328.85 FEET FROM THE NORTHEAST CORNER OF THE SOUTHEAST QUARTER OF SAID SUBDIVISION;

THENCE SOUTH 89°10' EAST, A DISTANCE OF 491.06 FEET;

THENCE NORTH 1°38'28" EAST, A DISTANCE OF 328.85 FEET;

THENCE SOUTH 89°19' EAST, A DISTANCE OF 332.98 FEET TO THE TRUE POINT OF BEGINNING;

EXCEPT THAT PORTION THEREOF LYING WITHIN 124TH AVENUE NORTHEAST, AS CONVEYED TO KING COUNTY BY DEED RECORDED UNDER RECORDING NUMBER 6582931;

AND EXCEPT THAT PORTION THEREOF DEEDED TO THE CITY OF KIRKLAND BY DEED RECORDED UNDER RECORDING NUMBER 20080611001939.

# Legal Description of Temporary Construction Easement

A PORTION OF THE FOLLOWING DESCRIBED PARCEL;

THAT PORTION OF THE SOUTHWEST QUARTER OF SECTION 28, TOWNSHIP 26 NORTH, RANGE 5 EAST, WILLAMETTE MERIDIAN, IN KING COUNTY, WASHINGTON, DESCRIBED AS FOLLOWS:

BEGINNING AT THE SOUTHEAST CORNER OF SAID SUBDIVISION:

THENCE NORTH 1°43'38" EAST, ALONG THE EAST LINE OF SAID SUBDIVISION, A DISTANCE OF 1,347.20 FEET TO THE SOUTHEAST CORNER OF THE NORTHEAST QUARTER OF SAID SUBDIVISION AND THE TRUE POINT OF BEGINNING;

THENCE CONTINUING NORTH 1°43'38" EAST, ALONG THE EAST LINE OF SAID SUBDIVISION A DISTANCE OF 336.80 FEET TO THE SOUTH LINE OF THE NORTH 30 ACRES OF THE NORTHEAST OUARTER OF SAID SUBDIVISION;

THENCE NORTH 89°29'32" WEST, TO THE WEST LINE OF THE EAST 75 FEET OF THE NORTHEAST OUARTER OF SAID SUBDIVISION:

THENCE NORTH 01°43'38" EAST, ALONG SAID WEST LINE TO THE SOUTHERLY MARGIN OF NORTHEAST 124TH STREET, AS CONVEYED TO KING COUNTY BY DEED RECORDED UNDER RECORDING NUMBER 6582932;

THENCE WESTERLY ALONG SAID SOUTHERLY MARGIN TO THE SOUTHEASTERLY MARGIN OF THE NORTHERN PACIFIC RAILWAY CO. RIGHT-OF-WAY, AS CONVEYED BY DEEDS RECORDED UNDER RECORDING NUMBERS 266024 AND 268920;

THENCE SOUTHWESTERLY ALONG SAID SOUTHEASTERLY MARGIN TO A POINT BEING NORTH 89°19' WEST, 824.04 FEET, AND SOUTH 1°38'28", 328.85 FEET FROM THE NORTHEAST CORNER OF THE SOUTHEAST QUARTER OF SAID SUBDIVISION;

THENCE SOUTH 89°10' EAST, A DISTANCE OF 491.06 FEET;

THENCE NORTH 1°38'28" EAST, A DISTANCE OF 328.85 FEET;

THENCE SOUTH 89°19' EAST, A DISTANCE OF 332.98 FEET TO THE TRUE POINT OF BEGINNING:

EXCEPT THAT PORTION THEREOF LYING WITHIN 124TH AVENUE NORTHEAST, AS CONVEYED TO KING COUNTY BY DEED RECORDED UNDER RECORDING NUMBER 6582931;

AND EXCEPT THAT PORTION THEREOF DEEDED TO THE CITY OF KIRKLAND BY DEED RECORDED UNDER RECORDING NUMBER 20080611001939.

SAID EASEMENT DESCRIBED AS FOLLOWS:

COMMENCING AT THE SOUTHEAST CORNER OF THE ABOVE DESCRIBED PARCEL; THENCE NORTH 89°18'57" WEST, ALONG THE SOUTH LINE OF SAID PARCEL, A DISTANCE OF 4.64 FEET:

THENCE NORTH 05°23'27" WEST, A DISTANCE OF 61.87 FEET;

THENCE NORTH 84°36'33" EAST, A DISTANCE OF 4.98 FEET;

THENCE NORTH 05°23'27" WEST, A DISTANCE OF 96.10 FEET TO A NON-TANGENT CURVE TO THE LEFT WITH A RADIUS OF 268.31 FEET, THE CENTER OF WHICH BEARS SOUTH 86°41'45" WEST; THENCE NORTHERLY, ALONG SAID CURVE, THROUGH A CENTRAL ANGLE OF 05°45'01" AND AN ARC LENGTH OF 26.93 FEET;

THENCE SOUTH 82°36'25" WEST, A DISTANCE OF 4.98 FEET TO A NON-TANGENT CURVE TO THE LEFT WITH A RADIUS OF 966.97 FEET, THE CENTER OF WHICH BEARS SOUTH 83°02'27" WEST; THENCE NORTHERLY, ALONG SAID CURVE, THROUGH A CENTRAL ANGLE OF 01°28'27" AND AN ARC LENGTH OF 24.88 FEET TO THE POINT OF BEGINNING;

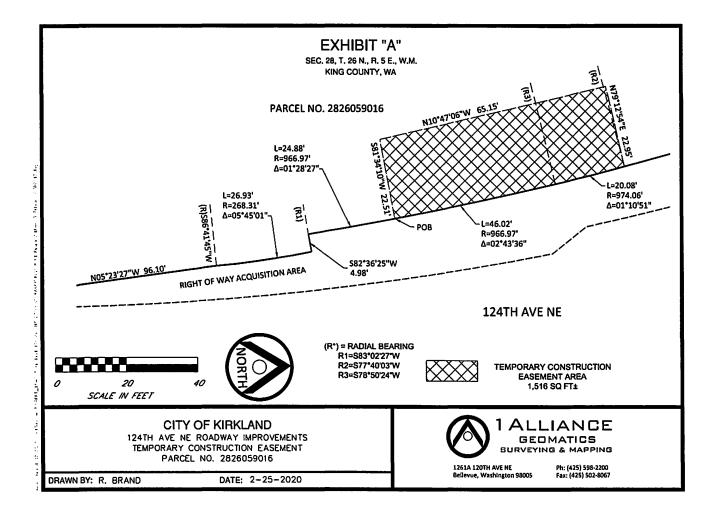
THENCE SOUTH 81°34'10" WEST, A DISTANCE OF 22.51 FEET; THENCE NORTH 10°47'06" WEST, A DISTANCE OF 65.15 FEET;

THENCE NORTH 79°12'54" EAST, A DISTANCE OF 22.95 FEET TO A NON-TANGENT CURVE TO THE RIGHT WITH A RADIUS OF 974.06 FEET, THE CENTER OF WHICH BEARS SOUTH 77°40'03" WEST; THENCE SOUTHERLY, ALONG SAID CURVE, THROUGH A CENTRAL ANGLE OF 01°10'51" AND AN ARC LENGTH OF 20.08 FEET TO A NON-TANGENT CURVE TO THE RIGHT WITH A RADIUS OF 966.97 FEET, THE CENTER OF WHICH BEARS SOUTH 78°50'24" WEST;

THENCE SOUTHERLY, ALONG SAID CURVE, THROUGH A CENTRAL ANGLE OF 02°43'36" AND AN ARC LENGTH OF 46.02 FEET TO THE POINT OF BEGINNING.

CONTAINING 1,516 SQUARE FEET, MORE OR LESS.





# Legal Description of Entire Property

OWNER: P S Prop XVI Inc.

PARCEL NO. 2826059016

THAT PORTION OF THE SOUTHWEST QUARTER OF SECTION 28, TOWNSHIP 26 NORTH, RANGE 5 EAST, WILLAMETTE MERIDIAN, IN KING COUNTY, WASHINGTON, DESCRIBED AS FOLLOWS:

BEGINNING AT THE SOUTHEAST CORNER OF SAID SUBDIVISION;

THENCE NORTH 1°43'38" EAST, ALONG THE EAST LINE OF SAID SUBDIVISION, A DISTANCE OF 1,347.20 FEET TO THE SOUTHEAST CORNER OF THE NORTHEAST QUARTER OF SAID SUBDIVISION AND THE TRUE POINT OF BEGINNING;

THENCE CONTINUING NORTH 1°43'38" EAST, ALONG THE EAST LINE OF SAID SUBDIVISION A DISTANCE OF 336.80 FEET TO THE SOUTH LINE OF THE NORTH 30 ACRES OF THE NORTHEAST QUARTER OF SAID SUBDIVISION;

THENCE NORTH 89°29'32" WEST, TO THE WEST LINE OF THE EAST 75 FEET OF THE NORTHEAST OUARTER OF SAID SUBDIVISION:

THENCE NORTH 01°43'38" EAST, ALONG SAID WEST LINE TO THE SOUTHERLY MARGIN OF NORTHEAST 124TH STREET, AS CONVEYED TO KING COUNTY BY DEED RECORDED UNDER RECORDING NUMBER 6582932;

THENCE WESTERLY ALONG SAID SOUTHERLY MARGIN TO THE SOUTHEASTERLY MARGIN OF THE NORTHERN PACIFIC RAILWAY CO. RIGHT-OF-WAY, AS CONVEYED BY DEEDS RECORDED UNDER RECORDING NUMBERS 266024 AND 268920;

THENCE SOUTHWESTERLY ALONG SAID SOUTHEASTERLY MARGIN TO A POINT BEING NORTH 89°19' WEST, 824.04 FEET, AND SOUTH 1°38'28", 328.85 FEET FROM THE NORTHEAST CORNER OF THE SOUTHEAST QUARTER OF SAID SUBDIVISION;

THENCE SOUTH 89°10' EAST, A DISTANCE OF 491.06 FEET;

THENCE NORTH 1°38'28" EAST, A DISTANCE OF 328.85 FEET;

THENCE SOUTH 89°19' EAST, A DISTANCE OF 332.98 FEET TO THE TRUE POINT OF BEGINNING;

EXCEPT THAT PORTION THEREOF LYING WITHIN 124TH AVENUE NORTHEAST, AS CONVEYED TO KING COUNTY BY DEED RECORDED UNDER RECORDING NUMBER 6582931;

AND EXCEPT THAT PORTION THEREOF DEEDED TO THE CITY OF KIRKLAND BY DEED RECORDED UNDER RECORDING NUMBER 20080611001939.

# Legal Description of Slope Easement

A PORTION OF THE FOLLOWING DESCRIBED PARCEL;

THAT PORTION OF THE SOUTHWEST QUARTER OF SECTION 28, TOWNSHIP 26 NORTH, RANGE 5 EAST, WILLAMETTE MERIDIAN, IN KING COUNTY, WASHINGTON, DESCRIBED AS FOLLOWS:

BEGINNING AT THE SOUTHEAST CORNER OF SAID SUBDIVISION;

THENCE NORTH 1°43'38" EAST, ALONG THE EAST LINE OF SAID SUBDIVISION, A DISTANCE OF 1,347.20 FEET TO THE SOUTHEAST CORNER OF THE NORTHEAST QUARTER OF SAID SUBDIVISION AND THE TRUE POINT OF BEGINNING;

THENCE CONTINUING NORTH 1°43'38" EAST, ALONG THE EAST LINE OF SAID SUBDIVISION A DISTANCE OF 336.80 FEET TO THE SOUTH LINE OF THE NORTH 30 ACRES OF THE NORTHEAST OUARTER OF SAID SUBDIVISION;

THENCE NORTH 89°29'32" WEST, TO THE WEST LINE OF THE EAST 75 FEET OF THE NORTHEAST QUARTER OF SAID SUBDIVISION;

THENCE NORTH 01°43'38" EAST, ALONG SAID WEST LINE TO THE SOUTHERLY MARGIN OF NORTHEAST 124TH STREET, AS CONVEYED TO KING COUNTY BY DEED RECORDED UNDER RECORDING NUMBER 6582932;

THENCE WESTERLY ALONG SAID SOUTHERLY MARGIN TO THE SOUTHEASTERLY MARGIN OF THE NORTHERN PACIFIC RAILWAY CO. RIGHT-OF-WAY, AS CONVEYED BY DEEDS RECORDED UNDER RECORDING NUMBERS 266024 AND 268920:

THENCE SOUTHWESTERLY ALONG SAID SOUTHEASTERLY MARGIN TO A POINT BEING NORTH 89°19' WEST, 824.04 FEET, AND SOUTH 1°38'28", 328.85 FEET FROM THE NORTHEAST CORNER OF THE SOUTHEAST QUARTER OF SAID SUBDIVISION;

THENCE SOUTH 89°10' EAST, A DISTANCE OF 491.06 FEET;

THENCE NORTH 1°38'28" EAST, A DISTANCE OF 328.85 FEET;

THENCE SOUTH 89°19' EAST, A DISTANCE OF 332.98 FEET TO THE TRUE POINT OF BEGINNING;

EXCEPT THAT PORTION THEREOF LYING WITHIN 124TH AVENUE NORTHEAST, AS CONVEYED TO KING COUNTY BY DEED RECORDED UNDER RECORDING NUMBER 6582931;

AND EXCEPT THAT PORTION THEREOF DEEDED TO THE CITY OF KIRKLAND BY DEED RECORDED UNDER RECORDING NUMBER 20080611001939.

#### SAID EASEMENT DESCRIBED AS FOLLOWS:

COMMENCING AT THE SOUTHEAST CORNER OF THE ABOVE DESCRIBED PARCEL; THENCE NORTH 02°26'23" EAST, ALONG THE WEST RIGHT OF WAY MARGIN OF 124TH AVENUE NORTHEAST, A DISTANCE OF 71.67 FEET TO AN ANGLE POINT IN SAID MARGIN; THENCE NORTH 89°17'28" WEST, ALONG SAID MARGIN, A DISTANCE OF 5.50 FEET TO AN ANGLE POINT IN SAID MARGIN;

THENCE NORTH 02°26'23" EAST, ALONG SAID MARGIN, A DISTANCE OF 26.49 FEET TO A TANGENT CURVE TO THE LEFT WITH A RADIUS OF 783.35 FEET;

THENCE NORTHERLY, ALONG SAID CURVE AND MARGIN, THROUGH A CENTRAL ANGLE OF 01°11'58" AND AN ARC LENGTH OF 16.40 FEET TO AN ANGLE POINT IN SAID MARGIN;

THENCE NORTH 89°17'28" WEST, ALONG SAID MARGIN, A DISTANCE OF 4.00 FEET TO AN ANGLE POINT IN SAID MARGIN AND A NON-TANGENT CURVE TO THE LEFT WITH A RADIUS OF 779.35 FEET, THE CENTER OF WHICH BEARS NORTH 88°45'25" WEST;

THENCE NORTHERLY ALONG SAID CURVE AND MARGIN, THROUGH A CENTRAL ANGLE OF 10°08'50" AND AN ARC LENGTH OF 138.03 FEET TO AN ANGLE POINT IN SAID MARGIN; THENCE NORTH 36°01'32" WEST, ALONG SAID MARGIN, A DISTANCE OF 12.23 FEET TO AN ANGLE POINT IN SAID MARGIN AND A NON-TANGENT CURVE TO THE LEFT WITH A RADIUS OF 773.85 FEET, THE CENTER OF WHICH BEARS SOUTH 80°17'23" WEST;

THENCE NORTHERLY, ALONG SAID CURVE AND MARGIN, THROUGH A CENTRAL ANGLE OF 06°04'21" AND AN ARC LENGTH OF 26.42 FEET TO AN ANGLE POINT IN SAID MARGIN; THENCE NORTH 24°22'29" WEST, ALONG SAID MARGIN, A DISTANCE OF 33.84 FEET TO AN ANGLE POINT IN SAID MARGIN;

THENCE NORTH 52°27'28" WEST, ALONG SAID MARGIN, A DISTANCE OF 9.63 FEET TO A NON-TANGENT CURVE TO THE RIGHT WITH A RADIUS OF 25.00 FEET, THE CENTER OF WHICH BEARS SOUTH 59°40'40" WEST AND THE POINT OF BEGINNING;

THENCE SOUTHEASTERLY, ALONG SAID CURVE, THROUGH A CENTRAL ANGLE OF 14°48'56" AND AN ARC LENGTH OF 6.46 FEET;

THENCE SOUTH 15°30'24" EAST, A DISTANCE OF 47.06 FEET TO A TANGENT CURVE TO THE RIGHT WITH A RADIUS OF 978.00 FEET;

THENCE SOUTHERLY, ALONG SAID CURVE, THROUGH A CENTRAL ANGLE OF 01°54'77" AND AN ARC LENGTH OF 26.42 FEET;

THENCE SOUTH 76°01'57" WEST, A DISTANCE OF 5.31 FEET;


THENCE NORTH 16°56'43" WEST, A DISTANCE OF 73.35 FEET TO A NON-TANGENT CURVE TO THE LEFT WITH A RADIUS OF 25.63 FEET, THE CENTER OF WHICH BEARS SOUTH 73°19'02" WEST; THENCE NORTHWESTERLY, ALONG SAID CURVE THOUGH A CENTRAL ANGLE OF 55°10'55" AND AN ARC LENGTH OF 24.65 FEET;

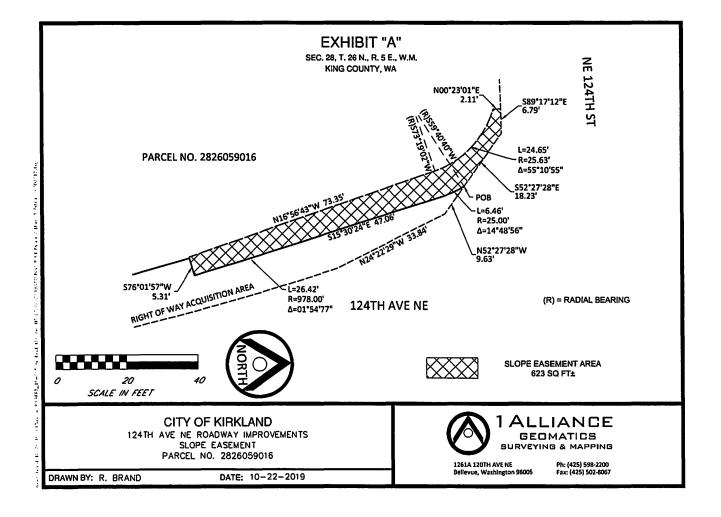
THENCE NORTH 00°23'01" EAST, A DISTANCE OF 2.11 FEET TO THE SOUTH RIGHT OF WAY MARGIN OF NORTHEAST 124TH STREET;

THENCE SOUTH 89°17'12" EAST, ALONG SAID MARGIN, A DISTANCE OF 6.79 FEET TO AN ANGLE POINT IN SAID MARGIN;

THENCE SOUTH 52°27'28" EAST, ALONG SAID MARGIN, A DISTANCE OF 18.23 FEET TO THE POINT OF BEGINNING.

CONTAINING 623 SQUARE FEET, MORE OR LESS.





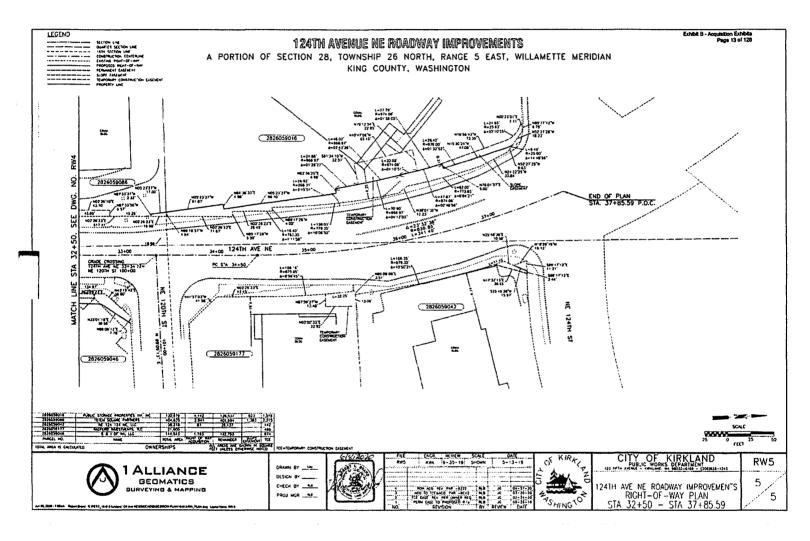
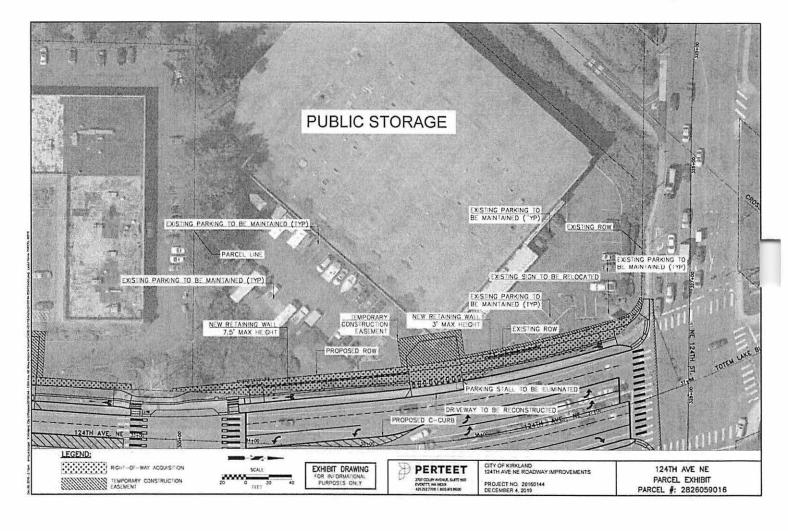


Exhibit B - Acquisition Exhibits Page 14 of 128



# Legal Description of Entire Property

OWNER: WWX Limited LLC

PARCEL NO. 2826059021

PARCEL 3 OF KIRKLAND LOT LINE ADJUSTMENT NUMBER LL-84-28, RECORDED UNDER RECORDING NUMBER 8405010750, MORE PARTICULARLY DESCRIBED AS FOLLOWS:

THAT PORTION OF THE SOUTHEAST QUARTER OF THE SOUTHWEST QUARTER OF SECTION 28, TOWNSHIP 26 NORTH, RANGE 5 EAST, W.M., IN KING COUNTY, WASHINGTON, DESCRIBED AS FOLLOWS:

COMMENCING AT THE SOUTHEAST CORNER OF SAID SUBDIVISION;
THENCE NORTH 01°43'38" EAST ALONG THE EAST LINE THEREOF TO THE INTERSECTION POINT
WITH THE NORTH LINE OF THE SOUTH 300 FEET OF SAID SUBDIVISION;
THENCE NORTH 88°36'29" WEST ALONG SAID NORTH LINE A DISTANCE OF 42.00 FEET TO A POINT
ON THE WESTERLY MARGIN LINE OF 124TH AVENUE NORTHEAST;
THENCE NORTH 01°43'38" EAST ALONG SAID WESTERLY MARGIN 200.77 FEET;
THENCE NORTH 02°26'36" EAST ALONG SAID WESTERLY MARGIN 77.25 FEET TO THE TRUE POINT
OF BEGINNING;

THENCE CONTINUING NORTH 02°26'36" EAST ALONG SAID WESTERLY MARGIN 151.74 FEET;

THENCE NORTH 89°19'00" WEST 219.90 FEET;

THENCE SOUTH 01°23'31" WEST 128.00 FEET;

THENCE SOUTH 88°36'29" EAST 29.00 FEET;

THENCE SOUTH 01°23'31" WEST 5.00 FEET;

THENCE SOUTH 88°36'29" EAST 150.00 FEET;

THENCE SOUTH 01°23'31" WEST 16.00 FEET;

THENCE SOUTH 88°36'29" EAST 38.10 FEET TO THE TRUE POINT OF BEGINNING.

## Legal Description of Temporary Construction Easement

## A PORTION OF THE FOLLOWING DESCRIBED PARCEL;

THAT PORTION OF THE SOUTHEAST QUARTER OF THE SOUTHWEST QUARTER OF SECTION 28, TOWNSHIP 26 NORTH, RANGE 5 EAST, W.M., IN KING COUNTY, WASHINGTON, DESCRIBED AS FOLLOWS:

COMMENCING AT THE SOUTHEAST CORNER OF SAID SUBDIVISION;
THENCE NORTH 01°43'38" EAST ALONG THE EAST LINE THEREOF TO THE INTERSECTION POINT
WITH THE NORTH LINE OF THE SOUTH 300 FEET OF SAID SUBDIVISION;
THENCE NORTH 88°36'29" WEST ALONG SAID NORTH LINE A DISTANCE OF 42.00 FEET TO A
POINT ON THE WESTERLY MARGIN LINE OF 124TH AVENUE NORTHEAST;
THENCE NORTH 01°43'38" EAST ALONG SAID WESTERLY MARGIN 200.77 FEET;
THENCE NORTH 02°26'36" EAST ALONG SAID WESTERLY MARGIN 77.25 FEET TO THE TRUE
POINT OF BEGINNING:

THENCE CONTINUING NORTH 02°26'36" EAST ALONG SAID WESTERLY MARGIN 151.74 FEET,

THENCE NORTH 89°19'00" WEST 219.90 FEET;

THENCE SOUTH 01°23'31" WEST 128.00 FEET;

THENCE SOUTH 88°36'29" EAST 29.00 FEET;

THENCE SOUTH 01°23'31" WEST 5.00 FEET;

THENCE SOUTH 88°36'29" EAST 150.00 FEET;

THENCE SOUTH 01°23'31" WEST 16.00 FEET;

THENCE SOUTH 88°36'29" EAST 38.10 FEET TO THE TRUE POINT OF BEGINNING.

### SAID EASEMENT DESCRIBED AS FOLLOWS:

COMMENCING AT THE NORTHEAST CORNER OF THE ABOVE DESCRIBED PARCEL; THENCE NORTH 89°18'56" WEST, ALONG THE NORTH LINE OF SAID PARCEL, A DISTANCE OF 7.99 FEET TO THE POINT OF BEGINNING;

THENCE CONTINUING NORTH 89°18'56" WEST, ALONG SAID NORTH LINE, A DISTANCE OF 23.00 FEET;

THENCE SOUTH 02°27'36" WEST, A DISTANCE OF 27.06 FEET;

THENCE SOUTH 88°44'47" EAST, A DISTANCE OF 23.00 FEET;

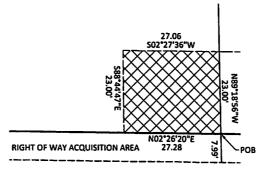
THENCE NORTH 02°26'20" EAST, A DISTANCE OF 27.28 FEET TO THE POINT OF BEGINNING.

#### CONTAINING 624 SQUARE FEET, MORE OR LESS.

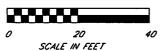


SEC. 28, T. 26 N., R. 5 E., W.M. KING COUNTY, WA

#### PARCEL NO. 2826059021



124TH AVE NE







TEMPORARY CONSTRUCTION EASEMENT AREA 624 SQ FT±

## CITY OF KIRKLAND

124TH AVE NE ROADWAY IMPROVEMENTS TEMPORARY CONSTRUCTION EASEMENT PARCEL NO. 2826059021

DRAWN BY: R. BRAND

DATE: 10-22-2019



1 ALLIANCE GEOMATICS SURVEYING & MAPPING

1261A 120TH AVE NE Bellevue, Washington 98005 Ph: (425) 598-2200 Fax: (425) 502-8067

# Legal Description of Entire Property

OWNER: WWX Limited LLC

PARCEL NO. 2826059179

PARCEL 2 OF KIRKLAND LOT LINE ADJUSTMENT NUMBER LL-84-28, RECORDED UNDER RECORDING NUMBER 8405010750, MORE PARTICULARLY DESCRIBED AS FOLLOWS:

THAT PORTION OF THE SOUTHEAST QUARTER OF THE SOUTHWEST QUARTER OF SECTION 28, TOWNSHIP 26 NORTH, RANGE 5 EAST, W.M., IN KING COUNTY, WASHINGTON, DESCRIBED AS FOLLOWS:

COMMENCING AT THE SOUTHEAST CORNER OF SAID SUBDIVISION;

THENCE NORTH 01°43'38" EAST ALONG THE EAST LINE THEREOF TO THE INTERSECTION POINT WITH THE NORTH LINE OF THE SOUTH 300 FEET OF SAID SUBDIVISION;

THENCE NORTH 88°36'29" WEST ALONG SAID NORTH LINE A DISTANCE OF 42.00 FEET TO A POINT ON THE WESTERLY MARGIN LINE OF 124TH AVENUE NORTHEAST AND THE TRUE POINT OF BEGINNING;

THENCE NORTH 88°36'29" WEST A DISTANCE OF 289.37 FEET ALONG THE NORTH LINE OF THE SOUTH 300 FEET OF SAID SUBDIVISION TO A POINT ON THE WEST LINE OF THE EAST HALF OF THE SOUTHEAST QUARTER OF THE SOUTHWEST QUARTER OF SAID SECTION 28;

THENCE NORTH 01°38'29" EAST ALONG SAID WEST LINE A DISTANCE OF 426.10 FEET;

THENCE SOUTH 89°19'00" EAST A DISTANCE OF 292.91 FEET TO THE WESTERLY MARGIN LINE 124TH AVENUE NORTHEAST;

THENCE SOUTH 02°26'36" WEST A DISTANCE OF 228.99 FEET ALONG SAID WESTERLY ROAD MARGIN LINE;

THENCE CONTINUING ALONG SAID WESTERLY ROAD MARGIN LINE SOUTH 01°43'38" WEST A DISTANCE OF 200.77 FEET TO THE TRUE POINT OF BEGINNING;

#### **EXCEPT THE FOLLOWING DESCRIBED PARCEL:**

THAT PORTION OF THE SOUTHEAST QUARTER OF THE SOUTHWEST QUARTER OF SECTION 28, TOWNSHIP 26 NORTH, RANGE 5 EAST, W.M., IN KING COUNTY, WASHINGTON, DESCRIBED AS FOLLOWS:

COMMENCING AT THE SOUTHEAST CORNER OF SAID SUBDIVISION;

THENCE NORTH 01°43'38" EAST ALONG THE EAST LINE THEREOF TO THE INTERSECTION POINT WITH THE NORTH LINE OF THE SOUTH 300 FEET OF SAID SUBDIVISION;

THENCE NORTH 88°36'29" WEST ALONG SAID NORTH LINE A DISTANCE OF 42.00 FEET TO A POINT ON THE WESTERLY MARGIN LINE OF 124TH AVENUE NORTHEAST:

THENCE NORTH 01°43'38" EAST ALONG SAID WESTERLY MARGIN 200.77 FEET;

THENCE NORTH 02°26'36" EAST ALONG SAID WESTERLY MARGIN 77.25 FEET TO THE TRUE POINT OF BEGINNING;

THENCE CONTINUING NORTH 02°26'36" EAST ALONG SAID WESTERLY MARGIN 151.74 FEET:

THENCE NORTH 89°19'00" WEST 219.90 FEET;

THENCE SOUTH 01°23'31" WEST 128.00 FEET;

THENCE SOUTH 88°36'29" EAST 29.00 FEET;
THENCE SOUTH 01°23'31" WEST 5.00 FEET;
THENCE SOUTH 88°36'29" EAST 150.00 FEET;
THENCE SOUTH 01°23'31" WEST 16.00 FEET;
THENCE SOUTH 88°36'29" EAST 38.10 FEET TO THE TRUE POINT OF BEGINNING.

# Legal Description of Temporary Construction Easement

A PORTION OF THE FOLLOWING DESCRIBED PARCEL:

PARCEL 2 OF KIRKLAND LOT LINE ADJUSTMENT NUMBER LL-84-28, RECORDED UNDER RECORDING NUMBER 8405010750, MORE PARTICULARLY DESCRIBED AS FOLLOWS:

THAT PORTION OF THE SOUTHEAST QUARTER OF THE SOUTHWEST QUARTER OF SECTION 28, TOWNSHIP 26 NORTH, RANGE 5 EAST, W.M., IN KING COUNTY, WASHINGTON, DESCRIBED AS FOLLOWS:

COMMENCING AT THE SOUTHEAST CORNER OF SAID SUBDIVISION;

THENCE NORTH 01°43'38" EAST ALONG THE EAST LINE THEREOF TO THE INTERSECTION POINT WITH THE NORTH LINE OF THE SOUTH 300 FEET OF SAID SUBDIVISION;

THENCE NORTH 88°36'29" WEST ALONG SAID NORTH LINE A DISTANCE OF 42.00 FEET TO A POINT ON THE WESTERLY MARGIN LINE OF 124TH AVENUE NORTHEAST AND THE TRUE POINT OF BEGINNING:

THENCE NORTH 88°36'29" WEST A DISTANCE OF 289.37 FEET ALONG THE NORTH LINE OF THE SOUTH 300 FEET OF SAID SUBDIVISION TO A POINT ON THE WEST LINE OF THE EAST HALF OF THE SOUTHEAST QUARTER OF THE SOUTHWEST QUARTER OF SAID SECTION 28;

THENCE NORTH 01°38'29" EAST ALONG SAID WEST LINE A DISTANCE OF 426.10 FEET;

THENCE SOUTH 89°19'00" EAST A DISTANCE OF 292.91 FEET TO THE WESTERLY MARGIN LINE 124TH AVENUE NORTHEAST;

THENCE SOUTH 02°26'36" WEST A DISTANCE OF 228.99 FEET ALONG SAID WESTERLY ROAD MARGIN LINE;

THENCE CONTINUING ALONG SAID WESTERLY ROAD MARGIN LINE SOUTH 01°43'38" WEST A DISTANCE OF 200.77 FEET TO THE TRUE POINT OF BEGINNING;

#### EXCEPT THE FOLLOWING DESCRIBED PARCEL:

THAT PORTION OF THE SOUTHEAST QUARTER OF THE SOUTHWEST QUARTER OF SECTION 28, TOWNSHIP 26 NORTH, RANGE 5 EAST, W.M., IN KING COUNTY, WASHINGTON, DESCRIBED AS FOLLOWS:

COMMENCING AT THE SOUTHEAST CORNER OF SAID SUBDIVISION;

THENCE NORTH 01°43'38" EAST ALONG THE EAST LINE THEREOF TO THE INTERSECTION POINT WITH THE NORTH LINE OF THE SOUTH 300 FEET OF SAID SUBDIVISION:

THENCE NORTH 88°36'29" WEST ALONG SAID NORTH LINE A DISTANCE OF 42.00 FEET TO A POINT ON THE WESTERLY MARGIN LINE OF 124TH AVENUE NORTHEAST;

THENCE NORTH 01°43'38" EAST ALONG SAID WESTERLY MARGIN 200.77 FEET;

THENCE NORTH 02°26'36" EAST ALONG SAID WESTERLY MARGIN 77.25 FEET TO THE TRUE POINT OF BEGINNING;

THENCE CONTINUING NORTH 02°26'36" EAST ALONG SAID WESTERLY MARGIN 151.74 FEET;

THENCE NORTH 89°19'00" WEST 219.90 FEET;

THENCE SOUTH 01°23'31" WEST 128.00 FEET;

THENCE SOUTH 88°36'29" EAST 29.00 FEET;

THENCE SOUTH 01°23'31" WEST 5.00 FEET;

THENCE SOUTH 88°36'29" EAST 150.00 FEET;

THENCE SOUTH 01°23'31" WEST 16.00 FEET;

THENCE SOUTH 88°36'29" EAST 38.10 FEET TO THE TRUE POINT OF BEGINNING.

#### SAID EASEMENT DESCRIBED AS FOLLOWS:

COMMENCING AT THE SOUTHEAST CORNER OF THE ABOVE DESCRIBED PARCEL;

THENCE NORTH 88°36'29" WEST, ALONG THE SOUTH LINE OF SAID PARCEL, A DISTANCE OF 11.27 FEET:

THENCE NORTH 03°08'04" EAST, A DISTANCE OF 31.61 FEET;

THENCE NORTH 01°43'36" EAST, A DISTANCE OF 98.73 FEET;

THENCE NORTH 88°16'24" WEST, A DISTANCE OF 5.00 FEET TO THE POINT OF BEGINNING;

THENCE NORTH 01°43'36" EAST, A DISTANCE OF 30.00 FEET;

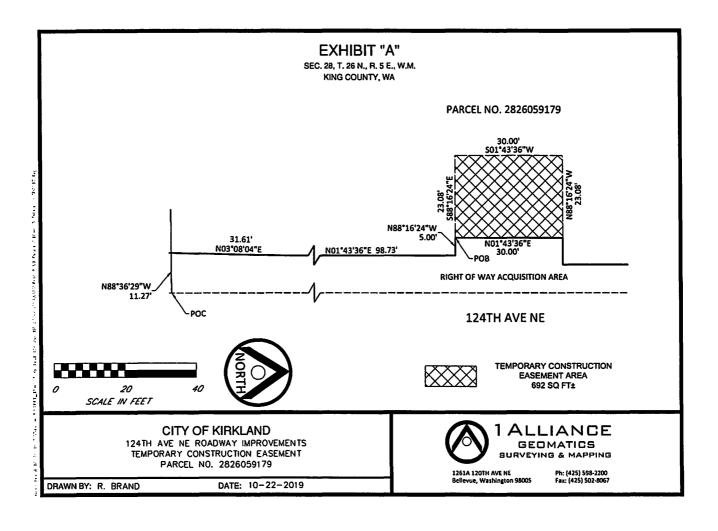
THENCE NORTH 88°16'24" WEST, A DISTANCE OF 23.08 FEET;

THENCE SOUTH 01°43'36" WEST, A DISTANCE OF 30.00 FEET;

THENCE SOUTH 88°16'24" EAST, A DISTANCE OF 23.08 FEET TO THE POINT OF BEGINNING.

CONTAINING 692 SQUARE FEET, MORE OR LESS.





## Legal Description of Entire Property

**OWNER: WWX Limited LLC** 

PARCEL NO. 2826059021

PARCEL 3 OF KIRKLAND LOT LINE ADJUSTMENT NUMBER LL-84-28, RECORDED UNDER RECORDING NUMBER 8405010750, MORE PARTICULARLY DESCRIBED AS FOLLOWS:

THAT PORTION OF THE SOUTHEAST QUARTER OF THE SOUTHWEST QUARTER OF SECTION 28, TOWNSHIP 26 NORTH, RANGE 5 EAST, W.M., IN KING COUNTY, WASHINGTON, DESCRIBED AS FOLLOWS:

COMMENCING AT THE SOUTHEAST CORNER OF SAID SUBDIVISION;

THENCE NORTH 01°43'38" EAST ALONG THE EAST LINE THEREOF TO THE INTERSECTION POINT WITH THE NORTH LINE OF THE SOUTH 300 FEET OF SAID SUBDIVISION;

THENCE NORTH 88°36'29" WEST ALONG SAID NORTH LINE A DISTANCE OF 42.00 FEET TO A POINT ON THE WESTERLY MARGIN LINE OF 124TH AVENUE NORTHEAST;

THENCE NORTH 01°43'38" EAST ALONG SAID WESTERLY MARGIN 200.77 FEET;

THENCE NORTH 02°26'36" EAST ALONG SAID WESTERLY MARGIN 77.25 FEET TO THE TRUE POINT OF BEGINNING:

THENCE CONTINUING NORTH 02°26'36" EAST ALONG SAID WESTERLY MARGIN 151.74 FEET;

THENCE NORTH 89°19'00" WEST 219.90 FEET;

THENCE SOUTH 01°23'31" WEST 128.00 FEET;

THENCE SOUTH 88°36'29" EAST 29.00 FEET;

THENCE SOUTH 01°23'31" WEST 5.00 FEET;

THENCE SOUTH 88°36'29" EAST 150.00 FEET;

THENCE SOUTH 01°23'31" WEST 16.00 FEET;

THENCE SOUTH 88°36'29" EAST 38.10 FEET TO THE TRUE POINT OF BEGINNING.

## Legal Description of Right of Way Acquisition

#### A PORTION OF THE FOLLOWING DESCRIBED PARCEL;

THAT PORTION OF THE SOUTHEAST QUARTER OF THE SOUTHWEST QUARTER OF SECTION 28, TOWNSHIP 26 NORTH, RANGE 5 EAST, W.M., IN KING COUNTY, WASHINGTON, DESCRIBED AS FOLLOWS:

COMMENCING AT THE SOUTHEAST CORNER OF SAID SUBDIVISION;
THENCE NORTH 01°43'38" EAST ALONG THE EAST LINE THEREOF TO THE INTERSECTION POINT
WITH THE NORTH LINE OF THE SOUTH 300 FEET OF SAID SUBDIVISION;
THENCE NORTH 88°36'29" WEST ALONG SAID NORTH LINE A DISTANCE OF 42.00 FEET TO A
POINT ON THE WESTERLY MARGIN LINE OF 124TH AVENUE NORTHEAST;
THENCE NORTH 01°43'38" EAST ALONG SAID WESTERLY MARGIN 200.77 FEET;
THENCE NORTH 02°26'36" EAST ALONG SAID WESTERLY MARGIN 77.25 FEET TO THE TRUE
POINT OF BEGINNING:

THENCE CONTINUING NORTH 02°26'36" EAST ALONG SAID WESTERLY MARGIN 151.74 FEET;

THENCE NORTH 89°19'00" WEST 219.90 FEET;

THENCE SOUTH 01°23'31" WEST 128.00 FEET;

THENCE SOUTH 88°36'29" EAST 29.00 FEET;

THENCE SOUTH 01°23'31" WEST 5.00 FEET;

THENCE SOUTH 88°36'29" EAST 150.00 FEET;

THENCE SOUTH 01°23'31" WEST 16.00 FEET;

THENCE SOUTH 88°36'29" EAST 38.10 FEET TO THE TRUE POINT OF BEGINNING.


## SAID ACQUISITION DESCRIBED AS FOLLOWS:

BEGINNING AT THE SOUTHEAST CORNER OF THE ABOVE DESCRIBED PARCEL; THENCE NORTH 02°26'23" EAST, ALONG THE WEST MARGIN OF 124TH AVENUE NORTHEAST, A DISTANCE OF 151.52 FEET TO THE NORTHEAST CORNER OF SAID PARCEL; THENCE NORTH 89°18'56" WEST, ALONG THE NORTH LINE OF SAID PARCEL, A DISTANCE OF 7.99 FEET:

THENCE SOUTH 02°26'20" WEST, A DISTANCE OF 151.42 FEET TO THE SOUTH LINE OF SAID PARCEL:

THENCE SOUTH 88°36'30" EAST, ALONG SAID SOUTH LINE, A DISTANCE OF 7.99 FEET TO THE POINT OF BEGINNING.

CONTAINING 1,210 SQUARE FEET, MORE OR LESS.



# **EXHIBIT "A"** SEC. 28, T. 26 N., R. 5 E., W.M. KING COUNTY, WA PARCEL NO. 2826059021 N89\*18'56"W 7.99 \_S88\*36'30"E 7.99' 124TH AVE NE RIGHT OF WAY ACQUISITION AREA 1,210 SQ FT± 0 20 SCALE IN FEET CITY OF KIRKLAND 1 ALLIANCE 124TH AVE NE ROADWAY IMPROVEMENTS GEOMATICS RIGHT OF WAY ACQUISITION SURVEYING & MAPPING PARCEL NO. 2826059021 1261A 120TH AVE NE Bellevue, Washington 98005 Ph: (425) 598-2200 Fax: (425) 502-8067 DATE: 10-22-2019 DRAWN BY: R. BRAND

# Legal Description of Entire Property

OWNER: WWX Limited LLC

PARCEL NO. 2826059179

PARCEL 2 OF KIRKLAND LOT LINE ADJUSTMENT NUMBER LL-84-28, RECORDED UNDER RECORDING NUMBER 8405010750, MORE PARTICULARLY DESCRIBED AS FOLLOWS:

THAT PORTION OF THE SOUTHEAST QUARTER OF THE SOUTHWEST QUARTER OF SECTION 28, TOWNSHIP 26 NORTH, RANGE 5 EAST, W.M., IN KING COUNTY, WASHINGTON, DESCRIBED AS FOLLOWS:

COMMENCING AT THE SOUTHEAST CORNER OF SAID SUBDIVISION;

THENCE NORTH 01°43'38" EAST ALONG THE EAST LINE THEREOF TO THE INTERSECTION POINT WITH THE NORTH LINE OF THE SOUTH 300 FEET OF SAID SUBDIVISION;

THENCE NORTH 88°36'29" WEST ALONG SAID NORTH LINE A DISTANCE OF 42.00 FEET TO A POINT ON THE WESTERLY MARGIN LINE OF 124TH AVENUE NORTHEAST AND THE TRUE POINT OF BEGINNING;

THENCE NORTH 88°36'29" WEST A DISTANCE OF 289.37 FEET ALONG THE NORTH LINE OF THE SOUTH 300 FEET OF SAID SUBDIVISION TO A POINT ON THE WEST LINE OF THE EAST HALF OF THE SOUTHEAST QUARTER OF THE SOUTHWEST QUARTER OF SAID SECTION 28;

THENCE NORTH 01°38'29" EAST ALONG SAID WEST LINE A DISTANCE OF 426.10 FEET;

THENCE SOUTH 89°19'00" EAST A DISTANCE OF 292.91 FEET TO THE WESTERLY MARGIN LINE 124TH AVENUE NORTHEAST;

THENCE SOUTH 02°26'36" WEST A DISTANCE OF 228.99 FEET ALONG SAID WESTERLY ROAD MARGIN LINE:

THENCE CONTINUING ALONG SAID WESTERLY ROAD MARGIN LINE SOUTH 01°43'38" WEST A DISTANCE OF 200.77 FEET TO THE TRUE POINT OF BEGINNING;

## EXCEPT THE FOLLOWING DESCRIBED PARCEL:

THAT PORTION OF THE SOUTHEAST QUARTER OF THE SOUTHWEST QUARTER OF SECTION 28, TOWNSHIP 26 NORTH, RANGE 5 EAST, W.M., IN KING COUNTY, WASHINGTON, DESCRIBED AS FOLLOWS:

COMMENCING AT THE SOUTHEAST CORNER OF SAID SUBDIVISION:

THENCE NORTH 01°43'38" EAST ALONG THE EAST LINE THEREOF TO THE INTERSECTION POINT WITH THE NORTH LINE OF THE SOUTH 300 FEET OF SAID SUBDIVISION;

THENCE NORTH 88°36'29" WEST ALONG SAID NORTH LINE A DISTANCE OF 42.00 FEET TO A POINT ON THE WESTERLY MARGIN LINE OF 124TH AVENUE NORTHEAST;

THENCE NORTH 01°43'38" EAST ALONG SAID WESTERLY MARGIN 200.77 FEET;

THENCE NORTH 02°26'36" EAST ALONG SAID WESTERLY MARGIN 77.25 FEET TO THE TRUE POINT OF BEGINNING:

THENCE CONTINUING NORTH 02°26'36" EAST ALONG SAID WESTERLY MARGIN 151.74 FEET; THENCE NORTH 89°19'00" WEST 219.90 FEET;

THENCE SOUTH 01°23'31" WEST 128.00 FEET;

THENCE SOUTH 88°36'29" EAST 29.00 FEET;
THENCE SOUTH 01°23'31" WEST 5.00 FEET;
THENCE SOUTH 88°36'29" EAST 150.00 FEET;
THENCE SOUTH 01°23'31" WEST 16.00 FEET;
THENCE SOUTH 88°36'29" EAST 38.10 FEET TO THE TRUE POINT OF BEGINNING.

# Legal Description of Right of Way Acquisition

A PORTION OF THE FOLLOWING DESCRIBED PARCEL;

PARCEL 2 OF KIRKLAND LOT LINE ADJUSTMENT NUMBER LL-84-28, RECORDED UNDER RECORDING NUMBER 8405010750, MORE PARTICULARLY DESCRIBED AS FOLLOWS:

THAT PORTION OF THE SOUTHEAST QUARTER OF THE SOUTHWEST QUARTER OF SECTION 28, TOWNSHIP 26 NORTH, RANGE 5 EAST, W.M., IN KING COUNTY, WASHINGTON, DESCRIBED AS FOLLOWS:

COMMENCING AT THE SOUTHEAST CORNER OF SAID SUBDIVISION:

THENCE NORTH 01°43'38" EAST ALONG THE EAST LINE THEREOF TO THE INTERSECTION POINT WITH THE NORTH LINE OF THE SOUTH 300 FEET OF SAID SUBDIVISION;

THENCE NORTH 88°36'29" WEST ALONG SAID NORTH LINE A DISTANCE OF 42.00 FEET TO A POINT ON THE WESTERLY MARGIN LINE OF 124TH AVENUE NORTHEAST AND THE TRUE POINT OF BEGINNING:

THENCE NORTH 88°36'29" WEST A DISTANCE OF 289.37 FEET ALONG THE NORTH LINE OF THE SOUTH 300 FEET OF SAID SUBDIVISION TO A POINT ON THE WEST LINE OF THE EAST HALF OF THE SOUTHEAST QUARTER OF THE SOUTHWEST QUARTER OF SAID SECTION 28;

THENCE NORTH 01°38'29" EAST ALONG SAID WEST LINE A DISTANCE OF 426.10 FEET;

THENCE SOUTH 89°19'00" EAST A DISTANCE OF 292.91 FEET TO THE WESTERLY MARGIN LINE 124TH AVENUE NORTHEAST;

THENCE SOUTH 02°26'36" WEST A DISTANCE OF 228.99 FEET ALONG SAID WESTERLY ROAD MARGIN LINE;

THENCE CONTINUING ALONG SAID WESTERLY ROAD MARGIN LINE SOUTH 01°43'38" WEST A DISTANCE OF 200.77 FEET TO THE TRUE POINT OF BEGINNING:

### EXCEPT THE FOLLOWING DESCRIBED PARCEL:

THAT PORTION OF THE SOUTHEAST QUARTER OF THE SOUTHWEST QUARTER OF SECTION 28, TOWNSHIP 26 NORTH, RANGE 5 EAST, W.M., IN KING COUNTY, WASHINGTON, DESCRIBED AS FOLLOWS:

COMMENCING AT THE SOUTHEAST CORNER OF SAID SUBDIVISION;

THENCE NORTH 01°43'38" EAST ALONG THE EAST LINE THEREOF TO THE INTERSECTION POINT WITH THE NORTH LINE OF THE SOUTH 300 FEET OF SAID SUBDIVISION:

THENCE NORTH 88°36'29" WEST ALONG SAID NORTH LINE A DISTANCE OF 42.00 FEET TO A POINT ON THE WESTERLY MARGIN LINE OF 124TH AVENUE NORTHEAST;

THENCE NORTH 01°43'38" EAST ALONG SAID WESTERLY MARGIN 200.77 FEET;

THENCE NORTH 02°26'36" EAST ALONG SAID WESTERLY MARGIN 77.25 FEET TO THE TRUE POINT OF BEGINNING;

THENCE CONTINUING NORTH 02°26'36" EAST ALONG SAID WESTERLY MARGIN 151.74 FEET;

THENCE NORTH 89°19'00" WEST 219.90 FEET;

THENCE SOUTH 01°23'31" WEST 128.00 FEET;

THENCE SOUTH 88°36'29" EAST 29.00 FEET;

THENCE SOUTH 01°23'31" WEST 5.00 FEET;

THENCE SOUTH 88°36'29" EAST 150.00 FEET;

THENCE SOUTH 01°23'31" WEST 16.00 FEET;

THENCE SOUTH 88°36'29" EAST 38.10 FEET TO THE TRUE POINT OF BEGINNING.

#### SAID ACQUISITION DESCRIBED AS FOLLOWS:

BEGINNING AT THE SOUTHEAST CORNER OF THE ABOVE DESCRIBED PARCEL; THENCE NORTH 01°43'25" EAST, ALONG THE WEST RIGHT OF WAY MARGIN OF 124TH AVENUE NORTHEAST, A DISTANCE OF 200.50 FEET TO AN ANGLE POINT IS SAID MARGIN; THENCE NORTH 02°26'23" EAST, ALONG SAID MARGIN, A DISTANCE OF 77.51 FEET TO THE NORTHEAST CORNER OF SAID PARCEL;

THENCE NORTH 88°36'30" WEST, ALONG THE NORTH LINE OF SAID PARCEL, A DISTANCE OF 7.99 FEET:

THENCE SOUTH 02°26'20" WEST, A DISTANCE OF 77.42 FEET;

THENCE SOUTH 01°43'36" WEST, A DISTANCE OF 40.27 FEET;

THENCE NORTH 88°16'24" WEST, A DISTANCE OF 7.50 FEET;

THENCE SOUTH 01°43'36" WEST, A DISTANCE OF 30.00 FEET;

THENCE SOUTH 88°16'24" EAST, A DISTANCE OF 5.00 FEET;

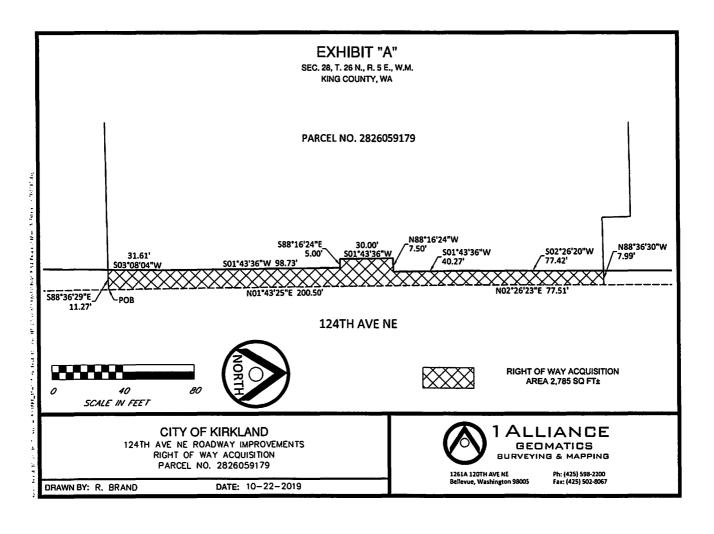
THENCE SOUTH 01°43'36" WEST, A DISTANCE OF 98.73 FEET;

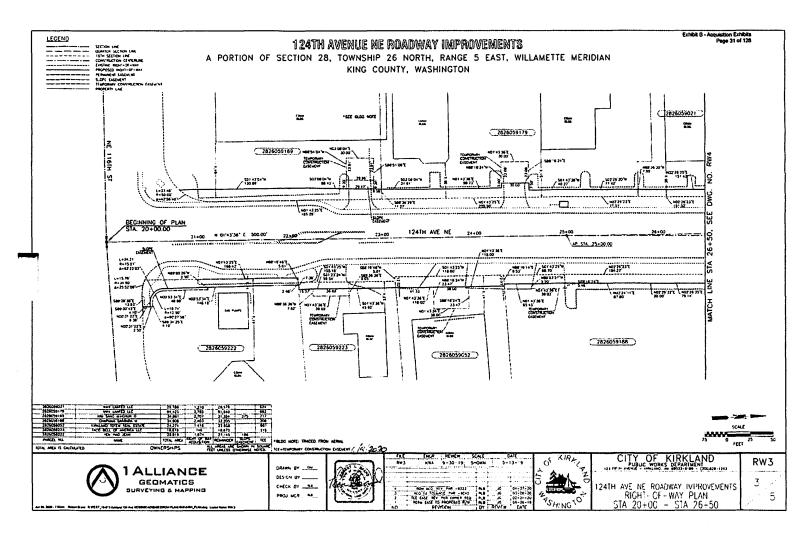
THENCE SOUTH 03°08'04" WEST, A DISTANCE OF 31.61 FEET TO THE SOUTH LINE OF SAID PARCEL;

THENCE SOUTH 88°36'29" EAST, ALONG SAID SOUTH LINE, A DISTANCE OF 11.27 FEET TO THE POINT OF BEGINNING.

CONTAINING 2,785 SQUARE FEET, MORE OR LESS.







# Legal Description of Entire Property

OWNER. 124 @ 124 LLC

PARCEL NO. 2826059042

THAT PORTION OF THE NORTHWEST QUARTER OF THE SOUTHEAST QUARTER OF SECTION 28, TOWNSHIP 26 NORTH, RANGE 5 EAST, W.M., IN KING COUNTY, WASHINGTON, DESCRIBED AS FOLLOWS;

COMMENCING AT THE SOUTHWEST CORNER OF SAID SUBDIVISION;

THENCE NORTH 89°08'55" EAST ALONG THE SOUTH LINE THEREOF 338.81 FEET;

THENCE NORTH 1°43'38" EAST PARALLEL WITH THE WEST LINE OF SAID SUBDIVISION 468.52 FEET TO A POINT ON THE SOUTH LINE OF NORTHEAST 124TH STREET AS ESTABLISHED BY KING COUNTY SURVEY NO. 28-26-5-11, SAID LINE BEING A 614.96 FOOT RADIUS CURVE CONCAVE TO THE NORTHWEST, A RADIAL AT SAID POINT BEARING NORTH 30°21'52" WEST; THENCE SOUTHWESTERLY ALONG SAID SOUTH LINE AN ARC DISTANCE OF 157.05 FEET TO THE

THENCE SOUTHWESTERLY ALONG SAID SOUTH LINE AN ARC DISTANCE OF 157.05 FEET TO THE POINT OF BEGINNING:

THENCE SOUTH 11°40'00" EAST 164.14 FEET;

THENCE SOUTH 89°08'55" WEST 192.2 FEET TO A POINT ON THE EAST LINE OF 124TH AVENUE NORTHEAST AS ESTABLISHED BY KING COUNTY SURVEY NO. 4-25-5-21, SAID EAST LINE BEING AN 872.85 FOOT RADIUS CURVE CONCAVE TO THE WEST, A RADIAL AT SAID POINT BEARING SOUTH 82°19'52" WEST;

THENCE NORTHERLY ALONG SAID EAST LINE 143.76 FEET TO THE SAID SOUTH LINE OF NORTHEAST 124TH STREET:

THENCE NORTH 89°17'14" EAST ALONG SAID SOUTH LINE 30.80 FEET TO THE POINT OF CURVATURE OF SAID 614.96 FOOT RADIUS CURVE;

THENCE EASTERLY ALONG SAID CURVE 162.20 FEET TO THE POINT OF BEGINNING.

#### TOGETHER WITH;

COMMENCING AT THE SOUTHWEST CORNER OF SAID SUBDIVISION;
THENCE NORTH 89°08'55" EAST ALONG THE SOUTH LINE THEREOF 338.81 FEET;
THENCE NORTH 1°43'38" EAST PARALLEL WITH THE WEST LINE OF SAID SUBDIVISION 468.52 FEET
TO A POINT ON THE SOUTH LINE OF NORTHEAST 124TH STREET AS ESTABLISHED BY KING
COUNTY SURVEY NO. 28-26-5-11, SAID LINE BEING A 614.96 FOOT RADIUS CURVE CONCAVE TO
THE NORTHWEST, A RADIAL AT SAID POINT BEARING NORTH 30°21'52" WEST;
THENCE SOUTHWESTERLY ALONG SAID SOUTH LINE AN ARC DISTANCE OF 112.20 FEET TO THE
POINT OF BEGINNING;

THENCE SOUTHWESTERLY ALONG SAID SOUTH LINE 44.85 FEET;

THENCE SOUTH 11°40'00" EAST 164.14 FEET:

THENCE SOUTH 89°08'55" WEST 192.2 FEET TO A POINT ON THE EAST LINE OF 124TH AVENUE NORTHEAST AS ESTABLISHED BY KING COUNTY SURVEY NO. 4-25-5-21;

THENCE SOUTHERLY ALONG SAID EAST LINE 48.04 FEET, MORE OR LESS TO THE NORTH LINE OF THE SOUTH 200.01 FEET OF SAID SUBDIVISION (AS MEASURED ALONG THE WEST LINE THEREOF);

THENCE NORTH 89°08'55" EAST 189.99 FEET TO A POINT WHICH BEARS SOUTH 1°43'38" WEST FROM THE POINT OF BEGINNING:

THENCE NORTH 1°43'38" EAST 222.38 FEET TO THE POINT OF BEGINNING.

EXCEPT THAT PORTION CONVEYED TO KING COUNTY BY DEED RECORDED UNDER RECORDING NUMBER 7101110276;

EXCEPT THAT PORTION CONVEYED TO KING COUNTY BY DEED RECORDED UNDER RECORDING NUMBER 7101110275;

AND EXCEPT THAT PORTION CONVEYED TO THE CITY OF KIRKLAND BY DEED RECORDED UNDER RECORDING NUMBER 8304050912.

# Legal Description of Right of Way Acquisition

A PORTION OF THE FOLLOWING DESCRIBED PARCEL;

THAT PORTION OF THE NORTHWEST QUARTER OF THE SOUTHEAST QUARTER OF SECTION 28, TOWNSHIP 26 NORTH, RANGE 5 EAST, W.M., IN KING COUNTY, WASHINGTON, DESCRIBED AS FOLLOWS;

COMMENCING AT THE SOUTHWEST CORNER OF SAID SUBDIVISION;
THENCE NORTH 89°08'55" EAST ALONG THE SOUTH LINE THEREOF 338.81 FEET;
THENCE NORTH 1°43'38" EAST PARALLEL WITH THE WEST LINE OF SAID SUBDIVISION 468.52 FEET
TO A POINT ON THE SOUTH LINE OF NORTHEAST 124TH STREET AS ESTABLISHED BY KING
COUNTY SURVEY NO. 28-26-5-11, SAID LINE BEING A 614.96 FOOT RADIUS CURVE CONCAVE TO
THE NORTHWEST, A RADIAL AT SAID POINT BEARING NORTH 30°21'52" WEST;
THENCE SOUTHWESTERLY ALONG SAID SOUTH LINE AN ARC DISTANCE OF 157.05 FEET TO THE
POINT OF BEGINNING;

THENCE SOUTH 11°40'00" EAST 164.14 FEET;

THENCE SOUTH 89°08'55" WEST 192.2 FEET TO A POINT ON THE EAST LINE OF 124TH AVENUE NORTHEAST AS ESTABLISHED BY KING COUNTY SURVEY NO. 4-25-5-21, SAID EAST LINE BEING AN 872.85 FOOT RADIUS CURVE CONCAVE TO THE WEST, A RADIAL AT SAID POINT BEARING SOUTH 82°19'52" WEST;

THENCE NORTHERLY ALONG SAID EAST LINE 143.76 FEET TO THE SAID SOUTH LINE OF NORTHEAST 124TH STREET;

THENCE NORTH 89°17'14" EAST ALONG SAID SOUTH LINE 30.80 FEET TO THE POINT OF CURVATURE OF SAID 614.96 FOOT RADIUS CURVE;

THENCE EASTERLY ALONG SAID CURVE 162.20 FEET TO THE POINT OF BEGINNING.

#### TOGETHER WITH;

COMMENCING AT THE SOUTHWEST CORNER OF SAID SUBDIVISION;
THENCE NORTH 89°08'55" EAST ALONG THE SOUTH LINE THEREOF 338.81 FEET;
THENCE NORTH 1°43'38" EAST PARALLEL WITH THE WEST LINE OF SAID SUBDIVISION 468.52 FEET
TO A POINT ON THE SOUTH LINE OF NORTHEAST 124TH STREET AS ESTABLISHED BY KING
COUNTY SURVEY NO. 28-26-5-11, SAID LINE BEING A 614.96 FOOT RADIUS CURVE CONCAVE TO
THE NORTHWEST, A RADIAL AT SAID POINT BEARING NORTH 30°21'52" WEST;
THENCE SOUTHWESTERLY ALONG SAID SOUTH LINE AN ARC DISTANCE OF 112.20 FEET TO THE
POINT OF BEGINNING;

THENCE SOUTHWESTERLY ALONG SAID SOUTH LINE 44.85 FEET;

THENCE SOUTH 11°40'00" EAST 164.14 FEET:

THENCE SOUTH 89°08'55" WEST 192.2 FEET TO A POINT ON THE EAST LINE OF 124TH AVENUE NORTHEAST AS ESTABLISHED BY KING COUNTY SURVEY NO. 4-25-5-21;

THENCE SOUTHERLY ALONG SAID EAST LINE 48.04 FEET, MORE OR LESS TO THE NORTH LINE OF THE SOUTH 200.01 FEET OF SAID SUBDIVISION (AS MEASURED ALONG THE WEST LINE THEREOF); THENCE NORTH 89°08'55" EAST 189.99 FEET TO A POINT WHICH BEARS SOUTH 1°43'38" WEST FROM THE POINT OF BEGINNING;

THENCE NORTH 1°43'38" EAST 222,38 FEET TO THE POINT OF BEGINNING.

EXCEPT THAT PORTION CONVEYED TO KING COUNTY BY DEED RECORDED UNDER RECORDING NUMBER 7101110276;

EXCEPT THAT PORTION CONVEYED TO KING COUNTY BY DEED RECORDED UNDER RECORDING NUMBER 7101110275;

AND EXCEPT THAT PORTION CONVEYED TO THE CITY OF KIRKLAND BY DEED RECORDED UNDER RECORDING NUMBER 8304050912.

SAID ACQUISITION DESCRIBED AS FOLLOWS:

COMMENCING AT THE SOUTHWEST CORNER OF SAID PARCEL, WITH A RADIAL BEARING OF SOUTH 85°30'31" WEST AND A RADIUS OF 879.35 FEET;

THENCE NORTHERLY ALONG SAID CURVE AND EAST MARGIN OF 124TH AVENUE NORTHEAST, THROUGH A CENTRAL ANGLE OF 15°19'50" AND AN ARC DISTANCE OF 166.35 FEET TO AN ANGLE POINT IN THE EAST MARGIN:

THENCE NORTH 25°48'38" EAST, ALONG SAID EAST MARGIN, A DISTANCE OF 10.59 FEET TO AN ANGLE POINT IN SAID EAST MARGIN AND THE POINT OF BEGINNING;

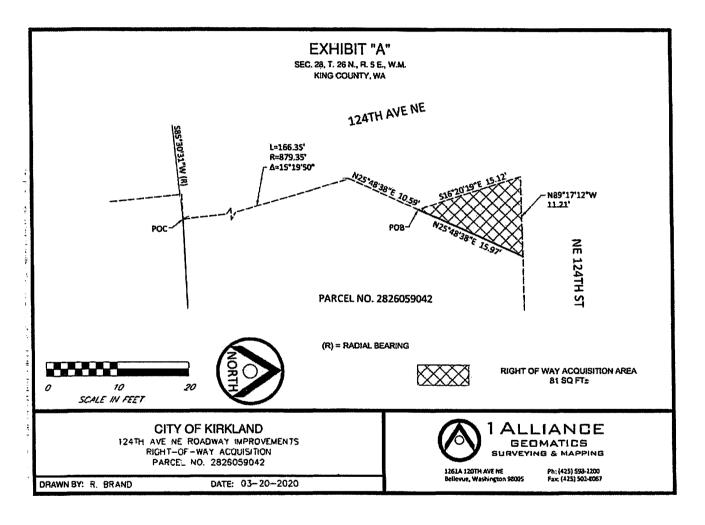
THENCE CONTINUING NORTH 25°48'38" EAST, A DISTANCE OF 15.97 FEET TO THE SOUTH MARGIN OF NORTHEAST 124TH STREET;

THENCE NORTH 89°17'12" WEST, ALONG SAID SOUTH MARGIN, A DISTANCE OF 11.21 FEET TO AN INTERSECTION WITH THE EAST MARGIN OF 124<sup>TH</sup> AVENUE NORTHEAST;

THENCE SOUTH 16°20'19" EAST, ALONG SAID EAST MARGIN, A DISTANCE OF 15.12 FEET TO THE POINT OF BEGINNING.

CONTAINING 81 SQUARE FEET, MORE OR LESS.





#### Legal Description of Entire Property

OWNER: 124 @ 124 LLC

PARCEL NO. 2826059042

THAT PORTION OF THE NORTHWEST QUARTER OF THE SOUTHEAST QUARTER OF SECTION 28, TOWNSHIP 26 NORTH, RANGE 5 EAST, W.M., IN KING COUNTY, WASHINGTON, DESCRIBED AS FOLLOWS:

COMMENCING AT THE SOUTHWEST CORNER OF SAID SUBDIVISION;
THENCE NORTH 89°08'55" EAST ALONG THE SOUTH LINE THEREOF 338.81 FEET;
THENCE NORTH 1°43'38" EAST PARALLEL WITH THE WEST LINE OF SAID SUBDIVISION 468.52 FEET
TO A POINT ON THE SOUTH LINE OF NORTHEAST 124TH STREET AS ESTABLISHED BY KING
COUNTY SURVEY NO. 28-26-5-11, SAID LINE BEING A 614.96 FOOT RADIUS CURVE CONCAVE TO
THE NORTHWEST, A RADIAL AT SAID POINT BEARING NORTH 30°21'52" WEST;
THENCE SOUTHWESTERLY ALONG SAID SOUTH LINE AN ARC DISTANCE OF 157.05 FEET TO THE
POINT OF BEGINNING:

THENCE SOUTH 11°40'00" EAST 164.14 FEET;

THENCE SOUTH 89°08'55" WEST 192.2 FEET TO A POINT ON THE EAST LINE OF 124TH AVENUE NORTHEAST AS ESTABLISHED BY KING COUNTY SURVEY NO. 4-25-5-21, SAID EAST LINE BEING AN 872.85 FOOT RADIUS CURVE CONCAVE TO THE WEST, A RADIAL AT SAID POINT BEARING SOUTH 82°19'52" WEST:

THENCE NORTHERLY ALONG SAID EAST LINE 143.76 FEET TO THE SAID SOUTH LINE OF NORTHEAST 124TH STREET:

THENCE NORTH 89°17'14" EAST ALONG SAID SOUTH LINE 30.80 FEET TO THE POINT OF CURVATURE OF SAID 614.96 FOOT RADIUS CURVE;

THENCE EASTERLY ALONG SAID CURVE 162.20 FEET TO THE POINT OF BEGINNING.

#### TOGETHER WITH,

COMMENCING AT THE SOUTHWEST CORNER OF SAID SUBDIVISION;
THENCE NORTH 89°08'55" EAST ALONG THE SOUTH LINE THEREOF 338.81 FEET;
THENCE NORTH 1°43'38" EAST PARALLEL WITH THE WEST LINE OF SAID SUBDIVISION 468.52 FEET
TO A POINT ON THE SOUTH LINE OF NORTHEAST 124TH STREET AS ESTABLISHED BY KING
COUNTY SURVEY NO. 28-26-5-11, SAID LINE BEING A 614.96 FOOT RADIUS CURVE CONCAVE TO
THE NORTHWEST, A RADIAL AT SAID POINT BEARING NORTH 30°21'52" WEST;
THENCE SOUTHWESTERLY ALONG SAID SOUTH LINE AN ARC DISTANCE OF 112.20 FEET TO THE
POINT OF BEGINNING;

THENCE SOUTHWESTERLY ALONG SAID SOUTH LINE 44.85 FEET;

THENCE SOUTH 11°40'00" EAST 164.14 FEET;

THENCE SOUTH 89°08'55" WEST 192.2 FEET TO A POINT ON THE EAST LINE OF 124TH AVENUE NORTHEAST AS ESTABLISHED BY KING COUNTY SURVEY NO. 4-25-5-21:

THENCE SOUTHERLY ALONG SAID EAST LINE 48.04 FEET, MORE OR LESS TO THE NORTH LINE OF THE SOUTH 200.01 FEET OF SAID SUBDIVISION (AS MEASURED ALONG THE WEST LINE THEREOF);

THENCE NORTH 89°08'55" EAST 189.99 FEET TO A POINT WHICH BEARS SOUTH 1°43'38" WEST FROM THE POINT OF BEGINNING;

THENCE NORTH 1°43'38" EAST 222.38 FEET TO THE POINT OF BEGINNING.

EXCEPT THAT PORTION CONVEYED TO KING COUNTY BY DEED RECORDED UNDER RECORDING NUMBER 7101110276;

EXCEPT THAT PORTION CONVEYED TO KING COUNTY BY DEED RECORDED UNDER RECORDING NUMBER 7101110275:

AND EXCEPT THAT PORTION CONVEYED TO THE CITY OF KIRKLAND BY DEED RECORDED UNDER RECORDING NUMBER 8304050912.

# Legal Description of Temporary Construction Easement

A PORTION OF THE FOLLOWING DESCRIBED PARCEL:

THAT PORTION OF THE NORTHWEST QUARTER OF THE SOUTHEAST QUARTER OF SECTION 28, TOWNSHIP 26 NORTH, RANGE 5 EAST, W.M., IN KING COUNTY, WASHINGTON, DESCRIBED AS FOLLOWS;

COMMENCING AT THE SOUTHWEST CORNER OF SAID SUBDIVISION;
THENCE NORTH 89°08'55" EAST ALONG THE SOUTH LINE THEREOF 338.81 FEET;
THENCE NORTH 1°43'38" EAST PARALLEL WITH THE WEST LINE OF SAID SUBDIVISION 468.52 FEET
TO A POINT ON THE SOUTH LINE OF NORTHEAST 124TH STREET AS ESTABLISHED BY KING
COUNTY SURVEY NO. 28-26-5-11, SAID LINE BEING A 614,96 FOOT RADIUS CURVE CONCAVE TO
THE NORTHWEST, A RADIAL AT SAID POINT BEARING NORTH 30°21'52" WEST;
THENCE SOUTHWESTERLY ALONG SAID SOUTH LINE AN ARC DISTANCE OF 157.05 FEET TO THE
POINT OF BEGINNING:

THENCE SOUTH 11°40'00" EAST 164.14 FEET:

THENCE SOUTH 89°08'55" WEST 192.2 FEET TO A POINT ON THE EAST LINE OF 124TH AVENUE NORTHEAST AS ESTABLISHED BY KING COUNTY SURVEY NO. 4-25-5-21, SAID EAST LINE BEING AN 872.85 FOOT RADIUS CURVE CONCAVE TO THE WEST, A RADIAL AT SAID POINT BEARING SOUTH 82°19'52" WEST;

THENCE NORTHERLY ALONG SAID EAST LINE 143.76 FEET TO THE SAID SOUTH LINE OF NORTHEAST 124TH STREET;

THENCE NORTH 89°17'14" EAST ALONG SAID SOUTH LINE 30.80 FEET TO THE POINT OF CURVATURE OF SAID 614.96 FOOT RADIUS CURVE:

THENCE EASTERLY ALONG SAID CURVE 162.20 FEET TO THE POINT OF BEGINNING.

#### TOGETHER WITH;

COMMENCING AT THE SOUTHWEST CORNER OF SAID SUBDIVISION;
THENCE NORTH 89°08'55" EAST ALONG THE SOUTH LINE THEREOF 338.81 FEET;
THENCE NORTH 1°43'38" EAST PARALLEL WITH THE WEST LINE OF SAID SUBDIVISION 468.52 FEET
TO A POINT ON THE SOUTH LINE OF NORTHEAST 124TH STREET AS ESTABLISHED BY KING
COUNTY SURVEY NO. 28-26-5-11, SAID LINE BEING A 614.96 FOOT RADIUS CURVE CONCAVE TO
THE NORTHWEST, A RADIAL AT SAID POINT BEARING NORTH 30°21'52" WEST;
THENCE SOUTHWESTERLY ALONG SAID SOUTH LINE AN ARC DISTANCE OF 112.20 FEET TO THE
POINT OF BEGINNING;

THENCE SOUTHWESTERLY ALONG SAID SOUTH LINE 44.85 FEET:

THENCE SOUTH 11°40'00" EAST 164.14 FEET;

THENCE SOUTH 89°08'55" WEST 192.2 FEET TO A POINT ON THE EAST LINE OF 124TH AVENUE NORTHEAST AS ESTABLISHED BY KING COUNTY SURVEY NO. 4-25-5-21;

THENCE SOUTHERLY ALONG SAID EAST LINE 48.04 FEET, MORE OR LESS TO THE NORTH LINE OF THE SOUTH 200.01 FEET OF SAID SUBDIVISION (AS MEASURED ALONG THE WEST LINE THEREOF); THENCE NORTH 89°08'55" EAST 189.99 FEET TO A POINT WHICH BEARS SOUTH 1°43'38" WEST FROM THE POINT OF BEGINNING;

THENCE NORTH 1°43'38" EAST 222.38 FEET TO THE POINT OF BEGINNING.

EXCEPT THAT PORTION CONVEYED TO KING COUNTY BY DEED RECORDED UNDER RECORDING NUMBER 7101110276;

EXCEPT THAT PORTION CONVEYED TO KING COUNTY BY DEED RECORDED UNDER RECORDING NUMBER 7101110275:

AND EXCEPT THAT PORTION CONVEYED TO THE CITY OF KIRKLAND BY DEED RECORDED UNDER. RECORDING NUMBER 8304050912.

#### SAID EASEMENT DESCRIBED AS FOLLOWS:

BEGINNING AT THE SOUTHWEST CORNER OF SAID PROPERTY, WITH A RADIAL BEARING OF SOUTH 85°30'31" WEST AND A RADIUS OF 879.35 FEET;

THENCE NORTHERLY ALONG SAID CURVE CONCAVE TO THE WEST AND EAST MARGIN OF 124TH AVENUE NORTHEAST, THROUGH A CENTRAL ANGLE OF 10°50°21" AND AN ARC DISTANCE OF 166.35 FEET TO AN ANGLE POINT IN THE EAST MARGIN;

THENCE NORTH 25°48'38" EAST, ALONG SAID EAST MARGIN, A DISTANCE OF 10.59 FEET TO AN ANGLE POINT IN SAID EAST MARGIN:

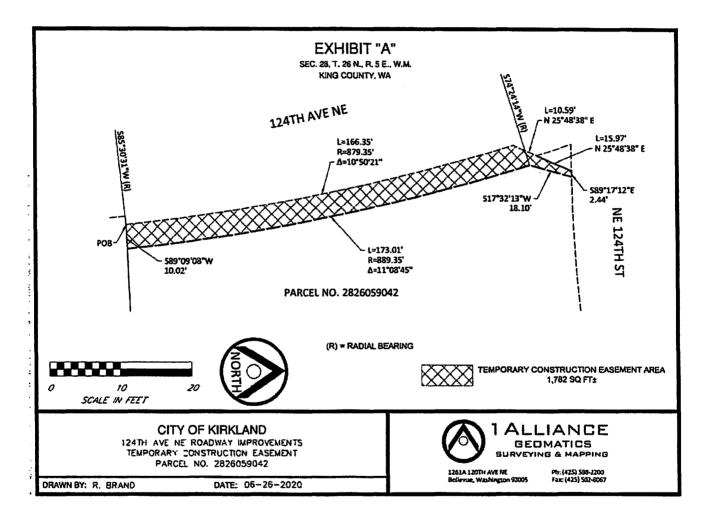
THENCE CONTINUING NORTH 25°48'38" EAST, A DISTANCE OF 15.97 FEET TO THE SOUTH MARGIN OF NE 124TH STREET;

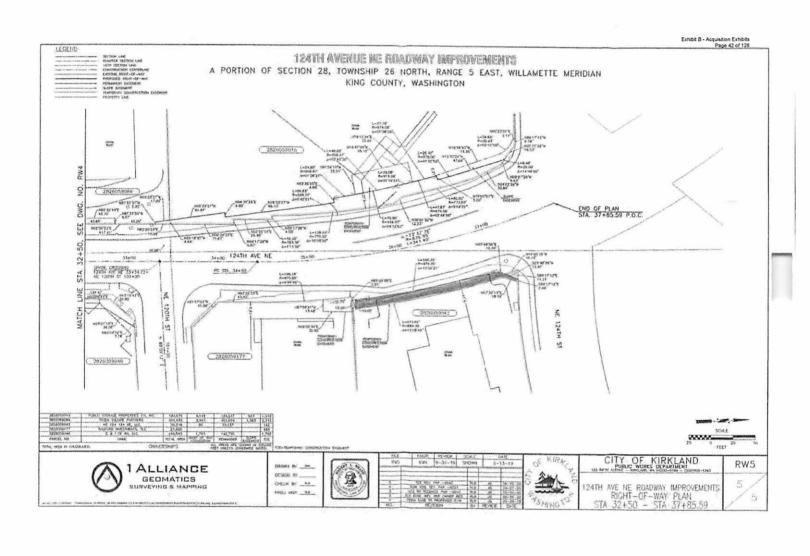
THENCE SOUTH 89°17'12" EAST, ALONG SAID SOUTH MARGIN, A DISTANCE OF 2.44 FEET; THENCE SOUTH 17°32'13" WEST, A DISTANCE OF 18.10 FEET TO A NON-TANGENT CURVE CONCAVE TO THE WEST TO WITH A RADIUS OF 889.35 AND A RADIAL BEARING OF SOUTH 74°24'14" WEST; THENCE SOUTHERLY ALONG SAID CURVE, THROUGH A CENTRAL ANGLE OF 11°08'45" AND AN ARC LENGTH OF 173.01 TO THE SOUTH PROPERTY LINE;

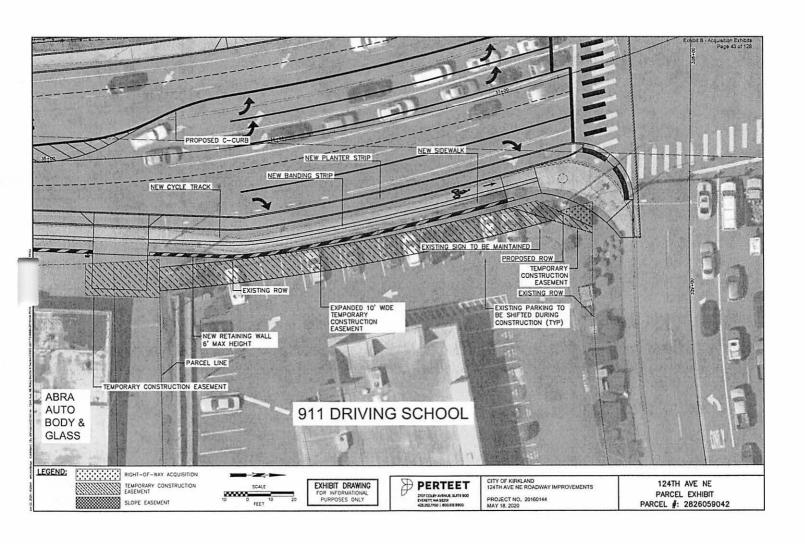
THENCE SOUTH 89°09'08" WEST, ALONG SAID SOUTH LINE, A DISTANCE OF 10.02 FEET TO THE POINT OF BEGINNING.

CONTAINING 1,782 SQUARE FEET, MORE OR LESS.









# EXHIBIT "A" Legal Description of Entire Property

OWNER: S & I of WA, LLC

PARCEL NO. 2826059046

THAT PORTION OF THE NORTH 3.5 ACRES OF THE SOUTHWEST QÚARTER OF THE SOUTHEAST QUARTER OF SECTION 28, TOWNSHIP 26 NORTH, RANGE 5 EAST, W.M., LYING WEST OF COUNTY ROAD NO. 970 (SLATER AVENUE NE, BEING 60 FEET IN WIDTH) IN KING COUNTY, WASHINGTON;

TOGETHER WITH THAT PORTION OF THE SOUTHWEST QUARTER OF THE SOUTHEAST QUARTER OF SAID SECTION 28 DESCRIBED AS FOLLOWS;

BEGINNING AT THE INTERSECTION OF THE NORTHWESTERLY MARGIN OF COUNTY ROAD NO. 970 (SLATER AVENUE NORTHEAST) AND THE SOUTH LINE OF THE NORTH 3.5 ACRES OF SAID SUBDIVISION;

THENCE SOUTH 89°05'54" WEST, ALONG THE SOUTH LINE OF SAID NORTH 3.5 ACRES TO THE WEST LINE OF SAID SUBDIVISION;

THENCE SOUTHERLY ALONG THE WEST LINE 20.7 FEET;

THENCE SOUTH 88°34'56" EAST TO THE WESTERLY MARGIN OF COUNTY ROAD NO. 970 (SLATER AVENUE NORTHEAST):

THENCE NORTHEASTERLY ALONG SAID WESTERLY MARGIN TO THE POINT OF BEGINNING;

EXCEPT THAT PORTION THEREOF LYING WESTERLY OF THE EASTERLY BOUNDARY OF 124TH AVENUE NORTHEAST, AND ITS SOUTHERLY EXTENSION, AS CONVEYED BY DEED RECORDED UNDER RECORDING NUMBER 7101070324:

AND EXCEPT ANY PORTION THEREOF LYING SOUTHERLY OF THE BOUNDARY LINE ESTABLISHED IN KING COUNTY SUPERIOR COURT CAUSE NUMBERS 718510 AND 719479, AND AS DESCRIBED AS FOLLOWS:

COMMENCING AT THE INTERSECTION OF THE SOUTH LINE OF THE NORTH 3.5 ACRES OF THAT PORTION OF SAID SOUTHWEST QUARTER OF THE SOUTHEAST QUARTER OF SAID SECTION 28 LYING WESTERLY OF COUNTY ROAD NO. 970, AND THE WESTERLY MARGIN OF SAID COUNTY ROAD NO. 970:

THENCE WESTERLY ALONG SAID SOUTH LINE TO THE WEST LINE OF SAID SUBDIVISION; THENCE SOUTHERLY ALONG SAID WEST LINE 20.7 FEET TO THE POINT OF BEGINNING OF SAID BOUNDARY LINE;

THENCE EASTERLY 100 FEET TO A POINT WHICH IS 23.24 FEET SOUTHERLY, MEASURED AT RIGHT ANGLES, FROM SAID SOUTH LINE;

THENCE EASTERLY 100 FEET TO A POINT WHICH IS 27.30 FEET SOUTHERLY, MEASURED AT RIGHT ANGLES, FROM SAID SOUTH LINE;

THENCE EASTERLY 100 FEET TO A POINT WHICH IS 31.90 FEET SOUTHERLY, MEASURED AT RIGHT ANGLES, FROM SAID SOUTH LINE;

THENCE EASTERLY 100 FEET TO A POINT WHICH IS 35.60 FEET SOUTHERLY, MEASURED AT RIGHT ANGLES, FROM SAID SOUTH LINE;

THENCE EASTERLY 100 FEET TO A POINT WHICH IS 39.40 FEET SOUTHERLY, MEASURED AT RIGHT ANGLES, FROM SAID SOUTH LINE;

THENCE EASTERLY 100 FEET TO A POINT WHICH IS 43.50 FEET SOUTHERLY, MEASURED AT RIGHT ANGLES, FROM SAID SOUTH LINE;

THENCE EASTERLY 100 FEET TO A POINT WHICH IS 46.40 FEET SOUTHERLY, MEASURED AT RIGHT ANGLES, FROM SAID SOUTH LINE;

THENCE EASTERLY 59 FEET TO A POINT WHICH IS 49.10 FEET SOUTHERLY, MEASURED AT RIGHT ANGLES, FROM SAID SOUTH LINE;

THENCE CONTINUING ON THE SAME COURSE TO THE WESTERLY MARGIN OF SAID COUNTY ROAD NO. 970 AND THE TERMINUS OF SAID BOUNDARY LINE.

AND EXCEPT THAT PORTION CONVEYED TO THE CITY OF KIRKLAND FOR ROAD PURPOSES BY DEED RECORDED UNDER RECORDING NUMBER 20020502002012;

AND EXCEPT THAT PORTION CONVEYED TO THE CITY OF KIRKLAND FOR ROAD PURPOSES BY DEED RECORDED UNDER RECORDING NUMBER 20070919002477 (SAID DEED BEING A CORRECTION OF DEEDS RECORDED UNDER RECORDING NUMBERS 20070419001940 AND 20070718001655).

AND EXCEPT THAT PORTION CONVEYED TO THE CITY OF KIRKLAND FOR ROAD PURPOSES AS RECORDED UNDER RECORDING NUMBER 20130123001745, RECORDS OF KING COUNTY, DESCRIBED AS FOLLOWS.

COMMENCING AT THE SOUTHWEST CORNER OF THE INFINITI PARCEL ON THE EAST MARGIN OF 124TH AVENUE NORTHEAST:

THENCE NORTH 02°26'52" EAST, ALONG SAID MARGIN, A DISTANCE OF 134.98 FEET TO THE POINT OF BEGINNING:

THENCE CONTINUING NORTH 02°26'52" EAST, ALONG SAID MARGIN, A DISTANCE OF 36.34 FEET TO A POINT WHICH IS 35.00 FEET, WHEN MEASURED AT RIGHT ANGLES, FROM THE NORTH LINE OF THE SOUTHWEST QUARTER OF THE SOUTHEAST QUARTER OF SECTION 28, TOWNSHIP 26 NORTH, RANGE 5 EAST, W.M.;

THENCE NORTH 89°09'12: EAST A DISTANCE OF 286.44 FEET;

THENCE NORTH 82°00'54" EAST A DISTANCE OF 281.73 FEET;

THENCE NORTH 89°09'12" EAST A DISTANCE OF 181.36 FEET;

THENCE SOUTH 56°52'39" EAST, A DISTANCE OF 24.72 FEET;

THENCE SOUTH 87°30'22" WEST A DISTANCE OF 236.88 FEET TO THE BEGINNING OF A 464.00 FOOT RADIUS TANGENT CURVE TO THE LEFT;

THENCE WESTERLY, ALONG SAID CURVE, THROUGH A CENTRAL ANGLE OF 5°29'28" AND AN ARC DISTANCE OF 44.47 FEET:

THENCE SOUTH 82°00'54" WEST A DISTANCE OF 135.18 FEET;

THENCE NORTH 07°56'06" WEST A DISTANCE OF 4.00 FEET;

THENCE SOUTH 82°00'54" WEST A DISTANCE OF 65.56 FEET;

THENCE SOUTH 89°09'12" WEST A DISTANCE OF 263.67 FEET;

THENCE SOUTH 43°16'11" WEST A DISTANCE OF 36.60 FEET TO THE POINT OF BEGINNING.

# Legal Description of Right of Way Acquisition

A PORTION OF THE FOLLOWING DESCRIBED PARCEL;

THAT PORTION OF THE NORTH 3.5 ACRES OF THE SOUTHWEST QUARTER OF THE SOUTHEAST QUARTER OF SECTION 28, TOWNSHIP 26 NORTH, RANGE 5 EAST, W.M., LYING WEST OF COUNTY ROAD NO. 970 (SLATER AVENUE NE, BEING 60 FEET IN WIDTH) IN KING COUNTY, WASHINGTON;

TOGETHER WITH THAT PORTION OF THE SOUTHWEST QUARTER OF THE SOUTHEAST QUARTER OF SAID SECTION 28 DESCRIBED AS FOLLOWS;

BEGINNING AT THE INTERSECTION OF THE NORTHWESTERLY MARGIN OF COUNTY ROAD NO. 970 (SLATER AVENUE NORTHEAST) AND THE SOUTH LINE OF THE NORTH 3.5 ACRES OF SAID SUBDIVISION:

THENCE SOUTH 89°05'54" WEST, ALONG THE SOUTH LINE OF SAID NORTH 3.5 ACRES TO THE WEST LINE OF SAID SUBDIVISION;

THENCE SOUTHERLY ALONG THE WEST LINE 20.7 FEET;

THENCE SOUTH 88°34'56" EAST TO THE WESTERLY MARGIN OF COUNTY ROAD NO. 970 (SLATER AVENUE NORTHEAST);

THENCE NORTHEASTERLY ALONG SAID WESTERLY MARGIN TO THE POINT OF BEGINNING;

EXCEPT THAT PORTION THEREOF LYING WESTERLY OF THE EASTERLY BOUNDARY OF 124TH AVENUE NORTHEAST, AND ITS SOUTHERLY EXTENSION, AS CONVEYED BY DEED RECORDED UNDER RECORDING NUMBER 7101070324;

AND EXCEPT ANY PORTION THEREOF LYING SOUTHERLY OF THE BOUNDARY LINE ESTABLISHED IN KING COUNTY SUPERIOR COURT CAUSE NUMBERS 718510 AND 719479, AND AS DESCRIBED AS FOLLOWS:

COMMENCING AT THE INTERSECTION OF THE SOUTH LINE OF THE NORTH 3.5 ACRES OF THAT PORTION OF SAID SOUTHWEST QUARTER OF THE SOUTHEAST QUARTER OF SAID SECTION 28 LYING WESTERLY OF COUNTY ROAD NO. 970, AND THE WESTERLY MARGIN OF SAID COUNTY ROAD NO. 970:

THENCE WESTERLY ALONG SAID SOUTH LINE TO THE WEST LINE OF SAID SUBDIVISION; THENCE SOUTHERLY ALONG SAID WEST LINE 20.7 FEET TO THE POINT OF BEGINNING OF SAID BOUNDARY LINE:

THENCE EASTERLY 100 FEET TO A POINT WHICH IS 23.24 FEET SOUTHERLY, MEASURED AT RIGHT ANGLES, FROM SAID SOUTH LINE;

THENCE EASTERLY 100 FEET TO A POINT WHICH IS 27.30 FEET SOUTHERLY, MEASURED AT RIGHT ANGLES, FROM SAID SOUTH LINE;

THENCE EASTERLY 100 FEET TO A POINT WHICH IS 31.90 FEET SOUTHERLY, MEASURED AT RIGHT ANGLES, FROM SAID SOUTH LINE;

THENCE EASTERLY 100 FEET TO A POINT WHICH IS 35.60 FEET SOUTHERLY, MEASURED AT RIGHT ANGLES, FROM SAID SOUTH LINE;

THENCE EASTERLY 100 FEET TO A POINT WHICH IS 39.40 FEET SOUTHERLY, MEASURED AT RIGHT ANGLES, FROM SAID SOUTH LINE;

THENCE EASTERLY 100 FEET TO A POINT WHICH IS 43.50 FEET SOUTHERLY, MEASURED AT

RIGHT ANGLES, FROM SAID SOUTH LINE;

THENCE EASTERLY 100 FEET TO A POINT WHICH IS 46.40 FEET SOUTHERLY, MEASURED AT RIGHT ANGLES, FROM SAID SOUTH LINE;

THENCE EASTERLY 59 FEET TO A POINT WHICH IS 49.10 FEET SOUTHERLY, MEASURED AT RIGHT ANGLES, FROM SAID SOUTH LINE;

THENCE CONTINUING ON THE SAME COURSE TO THE WESTERLY MARGIN OF SAID COUNTY ROAD NO. 970 AND THE TERMINUS OF SAID BOUNDARY LINE.

AND EXCEPT THAT PORTION CONVEYED TO THE CITY OF KIRKLAND FOR ROAD PURPOSES BY DEED RECORDED UNDER RECORDING NUMBER 20020502002012;

AND EXCEPT THAT PORTION CONVEYED TO THE CITY OF KIRKLAND FOR ROAD PURPOSES BY DEED RECORDED UNDER RECORDING NUMBER 20070919002477 (SAID DEED BEING A CORRECTION OF DEEDS RECORDED UNDER RECORDING NUMBERS 20070419001940 AND 20070718001655).

AND EXCEPT THAT PORTION CONVEYED TO THE CITY OF KIRKLAND FOR ROAD PURPOSES AS RECORDED UNDER RECORDING NUMBER 20130123001745, RECORDS OF KING COUNTY, DESCRIBED AS FOLLOWS.

COMMENCING AT THE SOUTHWEST CORNER OF THE INFINITI PARCEL ON THE EAST MARGIN OF 124TH AVENUE NORTHEAST:

THENCE NORTH 02°26'52" EAST, ALONG SAID MARGIN, A DISTANCE OF 134.98 FEET TO THE POINT OF BEGINNING;

THENCE CONTINUING NORTH 02°26'52" EAST, ALONG SAID MARGIN, A DISTANCE OF 36.34 FEET TO A POINT WHICH IS 35.00 FEET, WHEN MEASURED AT RIGHT ANGLES, FROM THE NORTH LINE OF THE SOUTHWEST QUARTER OF THE SOUTHEAST QUARTER OF SECTION 28, TOWNSHIP 26 NORTH, RANGE 5 EAST, W.M.;

THENCE NORTH 89°09'12: EAST A DISTANCE OF 286.44 FEET;

THENCE NORTH 82°00'54" EAST A DISTANCE OF 281.73 FEET;

THENCE NORTH 89°09'12" EAST A DISTANCE OF 181.36 FEET;

THENCE SOUTH 56°52'39" EAST, A DISTANCE OF 24.72 FEET;

THENCE SOUTH 87°30'22" WEST A DISTANCE OF 236.88 FEET TO THE BEGINNING OF A 464.00 FOOT RADIUS TANGENT CURVE TO THE LEFT;

THENCE WESTERLY, ALONG SAID CURVE, THROUGH A CENTRAL ANGLE OF 5°29'28" AND AN ARC DISTANCE OF 44.47 FEET;

THENCE SOUTH 82°00'54" WEST A DISTANCE OF 135.18 FEET;

THENCE NORTH 07°56'06" WEST A DISTANCE OF 4.00 FEET;

THENCE SOUTH 82°00'54" WEST A DISTANCE OF 65.56 FEET;

THENCE SOUTH 89°09'12" WEST A DISTANCE OF 263.67 FEET;

THENCE SOUTH 43°16'11" WEST A DISTANCE OF 36.60 FEET TO THE POINT OF BEGINNING.

#### SAID ACQUISITION DESCRIBED AS FOLLOWS:

#### BEGINNING AT THE SOUTHWEST CORNER OF SAID PARCEL;

THENCE NORTH 02°26'23" EAST, ALONG THE EAST MARGIN OF 124TH AVENUE NORTHEAST, A DISTANCE OF 134.97 FEET TO AN ANGLE POINT IN THE RIGHT OF WAY AS DEFINED BY RIGHT OF WAY ACQUISITION RECORDED UNDER RECORDING NUMBER 20130123001745, RECORDS OF KING COUNTY;

THENCE NORTH 43°15'43" EAST, ALONG SAID RIGHT OF WAY, A DISTANCE OF 36.60 FEET TO THE SOUTH RIGHT OF WAY MARGIN OF NE 120TH STREET AS DEFINED BY SAID RIGHT OF WAY ACQUISITION;

THENCE NORTH 89°09'12" EAST, ALONG SAID SOUTH MARGIN, A DISTANCE OF 7.78 FEET;


THENCE SOUTH 35°01'18" WEST, A DISTANCE OF 38.58 FEET;

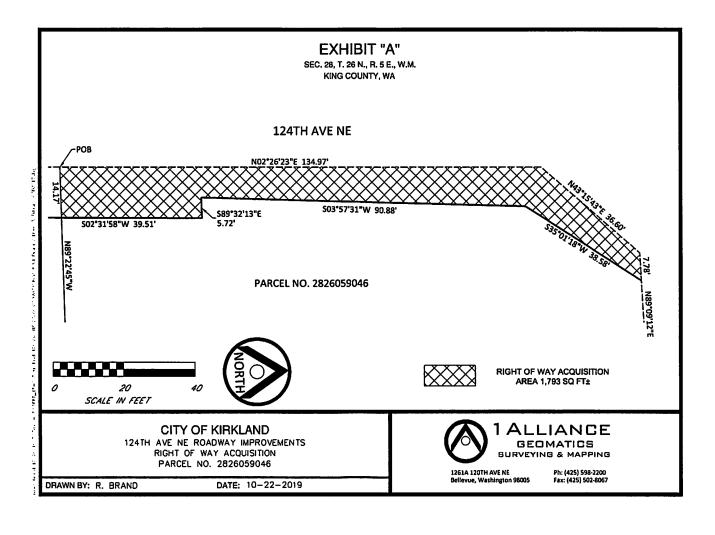
THENCE SOUTH 03°57'31" WEST, A DISTANCE OF 90.88 FEET;

THENCE SOUTH 89°32'13" EAST, A DISTANCE OF 5.72 FEET;

THENCE SOUTH 02°31'58" WEST, A DISTANCE OF 39.51 FEET TO THE SOUTH LINE OF SAID PARCEL; THENCE NORTH 89°22'45" WEST, ALONG SAID SOUTH LINE, A DISTANCE OF 14.17 FEET TO THE POINT OF BEGINNING.

CONTAINING 1,793 SQUARE FEET, MORE OR LESS.





# Legal Description of Entire Property

OWNER: S & I of WA, LLC

PARCEL NO. 2826059046

THAT PORTION OF THE NORTH 3.5 ACRES OF THE SOUTHWEST QUARTER OF THE SOUTHEAST QUARTER OF SECTION 28, TOWNSHIP 26 NORTH, RANGE 5 EAST, W.M., LYING WEST OF COUNTY ROAD NO. 970 (SLATER AVENUE NE, BEING 60 FEET IN WIDTH) IN KING COUNTY, WASHINGTON;

TOGETHER WITH THAT PORTION OF THE SOUTHWEST QUARTER OF THE SOUTHEAST QUARTER OF SAID SECTION 28 DESCRIBED AS FOLLOWS;

BEGINNING AT THE INTERSECTION OF THE NORTHWESTERLY MARGIN OF COUNTY ROAD NO. 970 (SLATER AVENUE NORTHEAST) AND THE SOUTH LINE OF THE NORTH 3.5 ACRES OF SAID SUBDIVISION;

THENCE SOUTH 89°05'54" WEST, ALONG THE SOUTH LINE OF SAID NORTH 3.5 ACRES TO THE WEST LINE OF SAID SUBDIVISION;

THENCE SOUTHERLY ALONG THE WEST LINE 20.7 FEET;

THENCE SOUTH 88°34'56" EAST TO THE WESTERLY MARGIN OF COUNTY ROAD NO. 970 (SLATER AVENUE NORTHEAST);

THENCE NORTHEASTERLY ALONG SAID WESTERLY MARGIN TO THE POINT OF BEGINNING;

EXCEPT THAT PORTION THEREOF LYING WESTERLY OF THE EASTERLY BOUNDARY OF 124TH AVENUE NORTHEAST, AND ITS SOUTHERLY EXTENSION, AS CONVEYED BY DEED RECORDED UNDER RECORDING NUMBER 7101070324;

AND EXEPT ANY PORTION THEREOF LYING SOUTHERLY OF THE BOUNDARY LINE ESTABLISHED IN KING COUNTY SUPERIOR COURT CAUSE NUMBERS 718510 AND 719479, AND AS DESCRIBED AS FOLLOWS:

COMMENCING AT THE INTERSECTION OF THE SOUTH LINE OF THE NORTH 3.5 ACRES OF THAT PORTION OF SAID SOUTHWEST QUARTER OF THE SOUTHEAST QUARTER OF SAID SECTION 28 LYING WESTERLY OF COUNTY ROAD NO. 970, AND THE WESTERLY MARGIN OF SAID COUNTY ROAD NO. 970;

THENCE WESTERLY ALONG SAID SOUTH LINE TO THE WEST LINE OF SAID SUBDIVISION; THENCE SOUTHERLY ALONG SAID WEST LINE 20.7 FEET TO THE POINT OF BEGINNING OF SAID BOUNDARY LINE:

THENCE EASTELRY 100 FEET TO A POINT WHICH IS 23.24 FEET SOUTHERLY, MEASURED AT RIGHT ANGLES, FROM SAID SOUTH LINE;

THENCE EASTERLY 100 FEET TO A POINT WHICH IS 27.30 FEET SOUTHERLY, MEASURED AT RIGHT ANGLES, FROM SAID SOUTH LINE;

THENCE EASTERLY 100 FEET TO A POINT WHICH IS 31.90 FEET SOUTHERLY, MEASURED AT RIGHT ANGLES, FROM SAID SOUTH LINE;

THENCE EASTERLY 100 FEET TO A POINT WHICH IS 35.60 FEET SOUTHERLY, MEASURED AT RIGHT ANGLES, FROM SAID SOUTH LINE;

#### Legal Description of Temporary Construction Easement

THAT PORTION OF THE NORTH 3.5 ACRES OF THE SOUTHWEST QUARTER OF THE SOUTHEAST QUARTER OF SECTION 28, TOWNSHIP 26 NORTH, RANGE 5 EAST, W.M., LYING WEST OF COUNTY ROAD NO. 970 (SLATER AVENUE NE, BEING 60 FEET IN WIDTH) IN KING COUNTY, WASHINGTON;

TOGETHER WITH THAT PORTION OF THE SOUTHWEST QUARTER OF THE SOUTHEAST OUARTER OF SAID SECTION 28 DESCRIBED AS FOLLOWS;

BEGINNING AT THE INTERSECTION OF THE NORTHWESTERLY MARGIN OF COUNTY ROAD NO. 970 (SLATER AVENUE NORTHEAST) AND THE SOUTH LINE OF THE NORTH 3.5 ACRES OF SAID SUBDIVISION;

THENCE SOUTH 89°05'54" WEST, ALONG THE SOUTH LINE OF SAID NORTH 3.5 ACRES TO THE WEST LINE OF SAID SUBDIVISION;

THENCE SOUTHERLY ALONG THE WEST LINE 20.7 FEET;

THENCE SOUTH 88°34'56" EAST TO THE WESTERLY MARGIN OF COUNTY ROAD NO. 970 (SLATER AVENUE NORTHEAST);

THENCE NORTHEASTERLY ALONG SAID WESTERLY MARGIN TO THE POINT OF BEGINNING;

EXCEPT THAT PORTION THEREOF LYING WESTERLY OF THE EASTERLY BOUNDARY OF 124TH AVENUE NORTHEAST, AND ITS SOUTHERLY EXTENSION, AS CONVEYED BY DEED RECORDED UNDER RECORDING NUMBER 7101070324;

AND EXEPT ANY PORTION THEREOF LYING SOUTHERLY OF THE BOUNDARY LINE ESTABLISHED IN KING COUNTY SUPERIOR COURT CAUSE NUMBERS 718510 AND 719479, AND AS DESCRIBED AS FOLLOWS:

COMMENCING AT THE INTERSECTION OF THE SOUTH LINE OF THE NORTH 3.5 ACRES OF THAT PORTION OF SAID SOUTHWEST QUARTER OF THE SOUTHEAST QUARTER OF SAID SECTION 28 LYING WESTERLY OF COUNTY ROAD NO. 970, AND THE WESTERLY MARGIN OF SAID COUNTY ROAD NO. 970:

THENCE WESTERLY ALONG SAID SOUTH LINE TO THE WEST LINE OF SAID SUBDIVISION; THENCE SOUTHERLY ALONG SAID WEST LINE 20.7 FEET TO THE POINT OF BEGINNING OF SAID BOUNDARY LINE;

THENCE EASTELRY 100 FEET TO A POINT WHICH IS 23.24 FEET SOUTHERLY, MEASURED AT RIGHT ANGLES, FROM SAID SOUTH LINE;

THENCE EASTERLY 100 FEET TO A POINT WHICH IS 27.30 FEET SOUTHERLY, MEASURED AT RIGHT ANGLES, FROM SAID SOUTH LINE;

THENCE EASTERLY 100 FEET TO A POINT WHICH IS 31.90 FEET SOUTHERLY, MEASURED AT RIGHT ANGLES, FROM SAID SOUTH LINE;

THENCE EASTERLY 100 FEET TO A POINT WHICH IS 35.60 FEET SOUTHERLY, MEASURED AT RIGHT ANGLES, FROM SAID SOUTH LINE;

THENCE EASTERLY 100 FEET TO A POINT WHICH IS 39.40 FEET SOUTHERLY, MEASURED AT RIGHT ANGLES, FROM SAID SOUTH LINE;

THENCE EASTERLY 100 FEET TO A POINT WHICH IS 43.50 FEET SOUTHERLY, MEASURED AT RIGHT ANGLES, FROM SAID SOUTH LINE;

THENCE EASTERLY 100 FEET TO A POINT WHICH IS 39.40 FEET SOUTHERLY, MEASURED AT RIGHT ANGLES, FROM SAID SOUTH LINE;

THENCE EASTERLY 100 FEET TO A POINT WHICH IS 43.50 FEET SOUTHERLY, MEASURED AT RIGHT ANGLES, FROM SAID SOUTH LINE;

THENCE EASTERLY 100 FEET TO A POINT WHICH IS 46.40 FEET SOUTHERLY, MEASURED AT RIGHT ANGLES, FROM SAID SOUTH LINE;

THENCE EASTERLY 59 FEET TO A POINT WHICH IS 49.10 FEET SOUTHERLY, MEASURED AT RIGHT ANGLES, FROM SAID SOUTH LINE;

THENCE CONTINUING ON THE SAME COURSE TO THE WESTERLY MARGIN OF SAID COUNTY ROAD NO. 970 AND THE TERMINUS OF SAID BOUNDARY LINE.

AND EXCEPT THAT PORTION CONVEYED TO THE CITY OF KIRKLAND FOR ROAD PURPOSES BY DEED RECORDED UNDER RECORDING NUMBER 20020502002012;

AND EXCEPT THAT PORTION CONVEYED TO THE CITY OF KIRKLAND FOR ROAD PURPOSES BY DEED RECORDED UNDER RECORDING NUMBER 20070919002477 (SAID DEED BEING A CORRECTION OF DEEDS RECORDED UNDER RECORDING NUMBERS 20070419001940 AND 20070718001655).

AND EXCEPT THAT PORTION CONVEYED TO THE CITY OF KIRKLAND FOR ROAD PURPOSES AS RECORDED UNDER RECORDING NUMBER 20130123001745, RECORDS OF KING COUNTY, DESCRIBED AS FOLLOWS.

COMMENCING AT THE SOUTHWEST CORNER OF THE INFINITI PARCEL ON THE EAST MARGIN OF 124TH AVENUE NORTHEAST;

THENCE NORTH 02°26'52" EAST, ALONG SAID MARGIN, A DISTANCE OF 134.98 FEET TO THE POINT OF BEGINNING:

THENCE CONTINUING NORTH 02°26'52" EAST, ALONG SAID MARGIN, A DISTANCE OF 36.34 FEET TO A POINT WHICH IS 35.00 FEET, WHEN MEASURED AT RIGHT ANGLES, FROM THE NORTH LINE OF THE SOUTHWEST QUARTER OF THE SOUTHEAST QUARTER OF SECTION 28, TOWNSHIP 26 NORTH, RANGE 5 EAST, W.M.;

THENCE NORTH 89°09'12: EAST A DISTANCE OF 286.44 FEET;

THENCE NORTH 82°00'54" EAST A DISTANCE OF 281.73 FEET;

THENCE NORTH 89°09'12" EAST A DISTANCE OF 181.36 FEET;

THENCE SOUTH 56°52'39" EAST, A DISTANCE OF 24.72 FEET:

THENCE SOUTH 87°30'22" WEST A DISTANCE OF 236.88 FEET TO THE BEGINNING OF A 464.00 FOOT RADIUS TANGENT CURVE TO THE LEFT;

THENCE WESTERLY, ALONG SAID CURVE, THROUGH A CENTRAL ANGLE OF 5°29'28" AND AN ARC DISTANCE OF 44.47 FEET;

THENCE SOUTH 82°00'54" WEST A DISTANCE OF 135.18 FEET;

THENCE NORTH 07°56'06" WEST A DISTANCE OF 4.00 FEET;

THENCE SOUTH 82°00'54" WEST A DISTANCE OF 65.56 FEET;

THENCE SOUTH 89°09'12" WEST A DISTANCE OF 263.67 FEET;

THENCE SOUTH 43°16'11" WEST A DISTANCE OF 36.60 FEET TO THE POINT OF BEGINNING.

THENCE EASTERLY 100 FEET TO A POINT WHICH IS 46.40 FEET SOUTHERLY, MEASURED AT RIGHT ANGLES, FROM SAID SOUTH LINE;

THENCE EASTERLY 59 FEET TO A POINT WHICH IS 49.10 FEET SOUTHERLY, MEASURED AT RIGHT ANGLES, FROM SAID SOUTH LINE;

THENCE CONTINUING ON THE SAME COURSE TO THE WESTERLY MARGIN OF SAID COUNTY ROAD NO. 970 AND THE TERMINUS OF SAID BOUNDARY LINE.

AND EXCEPT THAT PORTION CONVEYED TO THE CITY OF KIRKLAND FOR ROAD PURPOSES BY DEED RECORDED UNDER RECORDING NUMBER 20020502002012;

AND EXCEPT THAT PORTION CONVEYED TO THE CITY OF KIRKLAND FOR ROAD PURPOSES BY DEED RECORDED UNDER RECORDING NUMBER 20070919002477 (SAID DEED BEING A CORRECTION OF DEEDS RECORDED UNDER RECORDING NUMBERS 20070419001940 AND 20070718001655).

AND EXCEPT THAT PORTION CONVEYED TO THE CITY OF KIRKLAND FOR ROAD PURPOSES AS RECORDED UNDER RECORDING NUMBER 20130123001745, RECORDS OF KING COUNTY, DESCRIBED AS FOLLOWS.

COMMENCING AT THE SOUTHWEST CORNER OF THE INFINITI PARCEL ON THE EAST MARGIN OF 124TH AVENUE NORTHEAST;

THENCE NORTH 02°26'52" EAST, ALONG SAID MARGIN, A DISTANCE OF 134.98 FEET TO THE POINT OF BEGINNING;

THENCE CONTINUING NORTH 02°26'52" EAST, ALONG SAID MARGIN, A DISTANCE OF 36.34 FEET TO A POINT WHICH IS 35.00 FEET, WHEN MEASURED AT RIGHT ANGLES, FROM THE NORTH LINE OF THE SOUTHWEST QUARTER OF THE SOUTHEAST QUARTER OF SECTION 28, TOWNSHIP 26 NORTH, RANGE 5 EAST, W.M.;

THENCE NORTH 89°09'12: EAST A DISTANCE OF 286.44 FEET;

THENCE NORTH 82°00'54" EAST A DISTANCE OF 281.73 FEET;

THENCE NORTH 89°09'12" EAST A DISTANCE OF 181.36 FEET;

THENCE SOUTH 56°52'39" EAST, A DISTANCE OF 24.72 FEET;

THENCE SOUTH 87°30'22" WEST A DISTANCE OF 236.88 FEET TO THE BEGINNING OF A 464.00 FOOT RADIUS TANGENT CURVE TO THE LEFT;

THENCE WESTERLY, ALONG SAID CURVE, THROUGH A CENTRAL ANGLE OF 5°29'28" AND AN ARC DISTANCE OF 44.47 FEET;

THENCE SOUTH 82°00'54" WEST A DISTANCE OF 135.18 FEET;

THENCE NORTH 07°56'06" WEST A DISTANCE OF 4.00 FEET;

THENCE SOUTH 82°00'54" WEST A DISTANCE OF 65.56 FEET;

THENCE SOUTH 89°09'12" WEST A DISTANCE OF 263.67 FEET;

THENCE SOUTH 43°16'11" WEST A DISTANCE OF 36.60 FEET TO THE POINT OF BEGINNING.

#### SAID EASEMENT DESCRIBED AS FOLLOWS:

COMMENCING AT THE SOUTHWEST CORNER OF SAID PARCEL;

THENCE SOUTH 89°22'45" EAST, ALONG THE SOUTH LINE OF SAID PARCEL, A DISTANCE OF 14.17 FEET TO THE POINT OF BEGINNING;

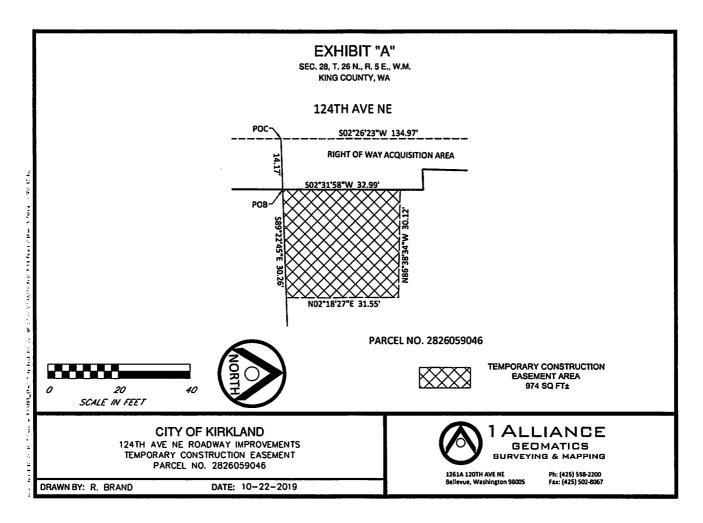
THENCE CONTINUING SOUTH 89°22'45" EAST, ALONG SAID SOUTH LINE, A DISTANCE OF 30.26 FEET;

THENCE NORTH 02°18'27" EAST, A DISTANCE OF 31.55 FEET;

THENCE NORTH 86°38'34" WEST, A DISTANCE OF 30.12 FEET; THENCE SOUTH 02°31'58" WEST, A DISTANCE OF 32.99 FEET TO THE POINT OF BEGINNING.

CONTAINING 974 SQUARE FEET, MORE OR LESS.





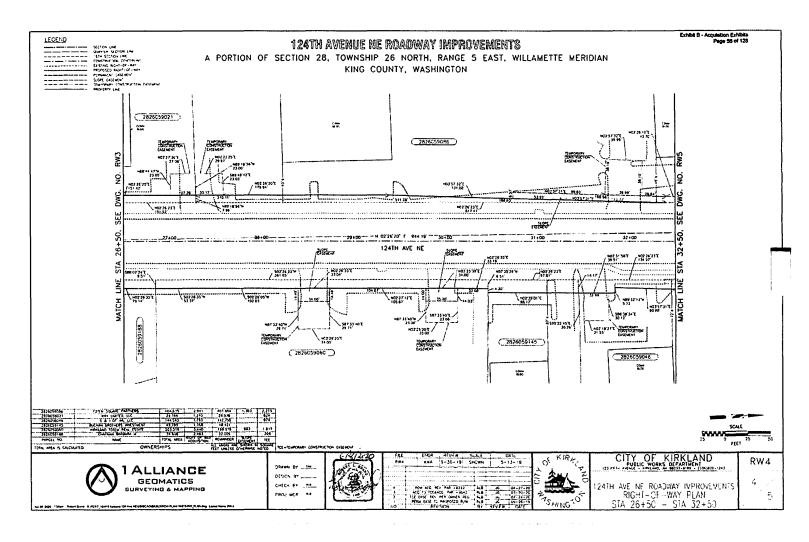
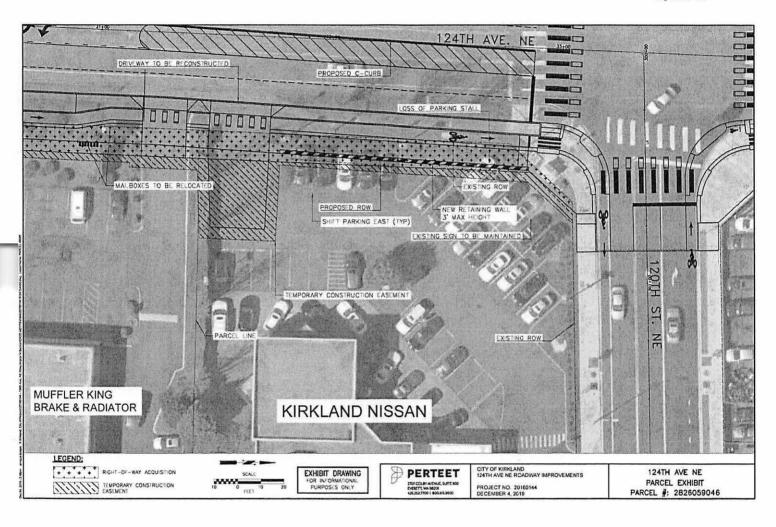


Exhibit B - Acquisition Exhibits Page 57 of 128



### Legal Description of Entire Property

OWNER: Kirkland Totem Real Estate

PARCEL NO. 2826059052

THAT PORTION OF THE SOUTH HALF OF THE SOUTHWEST QUARTER OF THE SOUTHEAST QUARTER OF SECTION 28, TOWNSHIP 26 NORTH, RANGE 5 EAST, W.M., IN KING COUNTY, WASHINGTON, DESCRIBED AS FOLLOWS:

COMMENCING AT THE SOUTHEAST CORNER OF SAID SUBDIVISION;

THENCE SOUTH 88°19'17" WEST, ALONG THE SOUTH LINE THEREOF, A DISTANCE OF 708.81 FEET; THENCE NORTH 01°17'15" EAST A DISTANCE OF 431.82 FEET;

THENCE SOUTH 88°50'58" WEST A DISTANCE OF 326.97 FEET TO THE SOUTHEASTERLY MARGIN OF SLATER AVENUE NORTHEAST;

THENCE SOUTH 41°14'03" WEST, ALONG THE SOUTHEASTERLY MARGIN, A DISTANCE OF 213.71 FEET TO A POINT ON A CURVE, THE CENTER OF WHICH BEARS SOUTH 84°11'27" EAST A DISTANCE OF 360.00 FEET, SAID CENTER HEREINAFTER CALLED POINT 'A';

THENCE SOUTHERLY ALONG SAID CURVE TO THE LEFT, THROUGH A CENTRAL ANGLE OF 5°13'04" AN ARC DISTANCE OF 32.78 FEET TO THE NORTH LINE OF THE SOUTH 310 FEET OF SAID SUBDIVISION AND THE POINT OF BEGINNING;

THENCE SOUTH 88°19'17" WEST A DISTANCE OF 188.52 FEET TO THE EAST MARGIN OF 124TH AVENUE NORTHEAST:

THENCE NORTH 01°43'38" EAST, ALONG THE EAST MARGIN, A DISTANCE OF 117.99 FEET TO THE NORTH LINE OF THE SOUTH ONE ACRE OF THAT PORTION OF SAID SUBDIVISION LYING NORTHWESTERLY O F COUNTY ROAD NO. 970;

THENCE NORTH 88°19'16" EAST, ALONG THE NORTH LINE, A DISTANCE OF 233.33 FEET TO THE NORTHWESTERLY MARGIN OF SLATER AVENUE NORTHEAST;

THENCE SOUTH 41°14'03" WEST, ALONG THE NORTHWESTERLY MARGIN, A DISTANCE OF 9.27 FEET TO A POINT ON A CURVE, THE CENTER OF WHICH IS THE AFOREMENTIONED POINT 'A'; THENCE SOUTHERLY, ALONG THE CURVE TO THE LEFT, THROUGH A CENTRAL ANGLE OF 19°10'55" AN ARC DISTANCE OF 120.52 FEET TO THE POINT OF BEGINNING.

### Legal Description of Right of Way Acquisition

#### A PORTION OF THE FOLLOWING DESCRIBED PARCEL:

THAT PORTION OF THE SOUTH HALF OF THE SOUTHWEST QUARTER OF THE SOUTHEAST QUARTER OF SECTION 28, TOWNSHIP 26 NORTH, RANGE 5 EAST, W.M., IN KING COUNTY, WASHINGTON, DESCRIBED AS FOLLOWS;

COMMENCING AT THE SOUTHEAST CORNER OF SAID SUBDIVISION;

THENCE SOUTH 88°19'17" WEST, ALONG THE SOUTH LINE THEREOF, A DISTANCE OF 708.81 FEET;

THENCE NORTH 01°17'15" EAST A DISTANCE OF 431.82 FEET;

THENCE SOUTH 88°50'58" WEST A DISTANCE OF 326.97 FEET TO THE SOUTHEASTERLY MARGIN OF SLATER AVENUE NORTHEAST;

THENCE SOUTH 41°14'03" WEST, ALONG THE SOUTHEASTERLY MARGIN, A DISTANCE OF 213.71 FEET TO A POINT ON A CURVE, THE CENTER OF WHICH BEARS SOUTH 84°11'27" EAST A DISTANCE OF 360.00 FEET, SAID CENTER HEREINAFTER CALLED POINT 'A';

THENCE SOUTHERLY ALONG SAID CURVE TO THE LEFT, THROUGH A CENTRAL ANGLE OF 5°13'04" AN ARC DISTANCE OF 32.78 FEET TO THE NORTH LINE OF THE SOUTH 310 FEET OF SAID SUBDIVISION AND THE POINT OF BEGINNING;

THENCE SOUTH 88°19'17" WEST A DISTANCE OF 188.52 FEET TO THE EAST MARGIN OF 124TH AVENUE NORTHEAST;

THENCE NORTH 01°43'38" EAST, ALONG THE EAST MARGIN, A DISTANCE OF 117.99 FEET TO THE NORTH LINE OF THE SOUTH ONE ACRE OF THAT PORTION OF SAID SUBDIVISION LYING NORTHWESTERLY OF COUNTY ROAD NO. 970:

THENCE NORTH 88°19'16" EAST, ALONG THE NORTH LINE, A DISTANCE OF 233.33 FEET TO THE NORTHWESTERLY MARGIN OF SLATER AVENUE NORTHEAST;

THENCE SOUTH 41°14'03" WEST, ALONG THE NORTHWESTERLY MARGIN, A DISTANCE OF 9.27 FEET TO A POINT ON A CURVE, THE CENTER OF WHICH IS THE AFOREMENTIONED POINT 'A';

THENCE SOUTHERLY, ALONG THE CURVE TO THE LEFT, THROUGH A CENTRAL ANGLE OF 19°10'55" AN ARC DISTANCE OF 120.52 FEET TO THE POINT OF BEGINNING.

#### SAID ACQUISITION DESCRIBED AS FOLLOWS:

BEGINNING AT THE SOUTHWEST CORNER OF SAID PARCEL;


THENCE NORTH 01°43'25" EAST, ALONG THE EAST MARGIN OF 124TH AVENUE NORTHEAST, A DISTANCE OF 118.00 FEET TO THE NORTH PARCEL LINE;

THENCE NORTH 88°19'14" EAST, ALONG SAID NORTH LINE, A DISTANCE OF 12.03 FEET;

THENCE SOUTH 01°43'36" WEST, A DISTANCE OF 118.00 FEET TO THE SOUTH PARCEL LINE;

THENCE SOUTH 88°19'46" WEST, ALONG SAID SOUTH LINE, A DISTANCE OF 12.02 FEET TO THE POINT OF BEGINNING.

CONTAINING 1,416 SQUARE FEET, MORE OR LESS.



# EXHIBIT "A" SEC. 28, T. 26 N., R. 5 E., W.M. KING COUNTY, WA 124TH AVE NE POB-N01°43'25"E 118.00' S01°43'36"W 118.00 PARCEL NO. 2826059052 RIGHT OF WAY ACQUISITION AREA 1,416 SQ FT± 20 SCALE IN FEET CITY OF KIRKLAND 1 ALLIANCE 124TH AVE NE ROADWAY IMPROVEMENTS GEOMATICS RIGHT OF WAY ACQUISITION PARCEL NO. 2826059052 SURVEYING & MAPPING 1261A 120TH AVE NE Bellevue, Washington 98005 Ph: (425) 598-2200 Fax: (425) 502-8067 DATE: 10-18-2019 DRAWN BY: C. ULERY

# EXHIBIT "A" Legal Description of Entire Property

OWNER: Kirkland Totem Real Estate

PARCEL NO. 2826059060

THAT PORTION OF THE RECORD OF SURVEY LABELED AS "CURRY" AS RECORDED UNDER THE RECORDING NUMBER 7712149014, RECORDS OF KING COUNTY, WASHINGTON.

EXCEPT THAT PORTION LYING WITHIN THE RIGHT OF WAY OF 124TH AVENUE NORTHEAST.

# Legal Description of Right of Way Acquisition

A PORTION OF THE FOLLOWING DESCRIBED PARCEL;

THAT PORTION OF THE RECORD OF SURVEY LABELED AS "CURRY" AS RECORDED UNDER THE RECORDING NUMBER 7712149014, RECORDS OF KING COUNTY, WASHINGTON.

EXCEPT THAT PORTION LYING WITHIN THE RIGHT OF WAY OF 124TH AVENUE NORTHEAST

SAID ACQUISITION DESCRIBED AS FOLLOWS:

BEGINNING AT THE SOUTHWEST CORNER OF SAID PARCEL;

THENCE NORTH 02°26'23" EAST, ALONG THE EAST MARGIN OF 124TH AVENUE NORTHEAST, A DISTANCE OF 361.65 FEET TO THE NORTHWEST CORNER OF SAID PARCEL;

THENCE SOUTH 87°05'26" EAST, ALONG THE NORTH LINE OF SAID PARCEL, A DISTANCE OF 9.51 FEET;

THENCE SOUTH 02°26'20" WEST, A DISTANCE OF 33.18 FEET;

THENCE SOUTH 02°23'39" WEST, A DISTANCE OF 34.00 FEET;

THENCE SOUTH 02°27'12" WEST, A DISTANCE OF 105.87 FEET;


THENCE SOUTH 02°26'33" WEST, A DISTANCE OF 33.04 FEET;

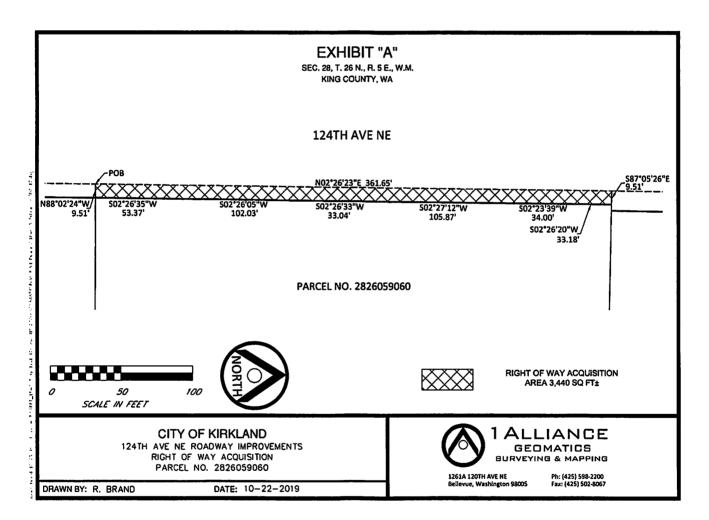
THENCE SOUTH 02°26'05" WEST, A DISTANCE OF 102.03 FEET;

THENCE SOUTH 02°26'35" WEST, A DISTANCE OF 53.37 FEET TO THE SOUTH LINE OF SAID PARCEL;

THENCE NORTH 88°02'24" WEST, ALONG SAID SOUTH LINE, A DISTANCE OF 9.51 FEET TO THE POINT OF BEGINNING.

CONTAINING 3,440 SQUARE FEET, MORE OR LESS.





# Legal Description of Entire Property

OWNER: Kirkland Totem Real Estate

PARCEL NO. 2826059052

THAT PORTION OF THE SOUTH HALF OF THE SOUTHWEST QUARTER OF THE SOUTHEAST QUARTER OF SECTION 28, TOWNSHIP 26 NORTH, RANGE 5 EAST, W.M., IN KING COUNTY, WASHINGTON, DESCRIBED AS FOLLOWS;

COMMENCING AT THE SOUTHEAST CORNER OF SAID SUBDIVISION;

THENCE SOUTH 88°19'17" WEST, ALONG THE SOUTH LINE THEREOF, A DISTANCE OF 708.81 FEET;

THENCE NORTH 01°17'15" EAST A DISTANCE OF 431.82 FEET;

THENCE SOUTH 88°50'58" WEST A DISTANCE OF 326.97 FEET TO THE SOUTHEASTERLY MARGIN OF SLATER AVENUE NORTHEAST;

THENCE SOUTH 41°14'03" WEST, ALONG THE SOUTHEASTERLY MARGIN, A DISTANCE OF 213.71 FEET TO A POINT ON A CURVE, THE CENTER OF WHICH BEARS SOUTH 84°11'27" EAST A DISTANCE OF 360.00 FEET, SAID CENTER HEREINAFTER CALLED POINT 'A';

THENCE SOUTHERLY ALONG SAID CURVE TO THE LEFT, THROUGH A CENTRAL ANGLE OF 5°13'04" AN ARC DISTANCE OF 32.78 FEET TO THE NORTH LINE OF THE SOUTH 310 FEET OF SAID SUBDIVISION AND THE POINT OF BEGINNING;

THENCE SOUTH 88°19'17" WEST A DISTANCE OF 188.52 FEET TO THE EAST MARGIN OF 124TH AVENUE NORTHEAST;

THENCE NORTH 01°43'38" EAST, ALONG THE EAST MARGIN, A DISTANCE OF 117.99 FEET TO THE NORTH LINE OF THE SOUTH ONE ACRE OF THAT PORTION OF SAID SUBDIVISION LYING NORTHWESTERLY O F COUNTY ROAD NO. 970;

THENCE NORTH 88°19'16" EAST, ALONG THE NORTH LINE, A DISTANCE OF 233.33 FEET TO THE NORTHWESTERLY MARGIN OF SLATER AVENUE NORTHEAST;

THENCE SOUTH 41°14'03" WEST, ALONG THE NORTHWESTERLY MARGIN, A DISTANCE OF 9.27 FEET TO A POINT ON A CURVE, THE CENTER OF WHICH IS THE AFOREMENTIONED POINT 'A'.

THENCE SOUTHERLY, ALONG THE CURVE TO THE LEFT, THROUGH A CENTRAL ANGLE OF 19°10'55" AN ARC DISTANCE OF 120.52 FEET TO THE POINT OF BEGINNING.

#### Legal Description of Temporary Construction Easement

THAT PORTION OF THE SOUTH HALF OF THE SOUTHWEST QUARTER OF THE SOUTHEAST QUARTER OF SECTION 28, TOWNSHIP 26 NORTH, RANGE 5 EAST, W.M., IN KING COUNTY, WASHINGTON, DESCRIBED AS FOLLOWS;

COMMENCING AT THE SOUTHEAST CORNER OF SAID SUBDIVISION;

THENCE SOUTH 88°19'17" WEST, ALONG THE SOUTH LINE THEREOF, A DISTANCE OF 708.81 FEET; THENCE NORTH 01°17'15" EAST A DISTANCE OF 431.82 FEET;

THENCE SOUTH 88°50'58" WEST A DISTANCE OF 326.97 FEET TO THE SOUTHEASTERLY MARGIN OF SLATER AVENUE NORTHEAST;

THENCE SOUTH 41°14'03" WEST, ALONG THE SOUTHEASTERLY MARGIN, A DISTANCE OF 213.71 FEET TO A POINT ON A CURVE, THE CENTER OF WHICH BEARS SOUTH 84°11'27" EAST A DISTANCE OF 360.00 FEET, SAID CENTER HEREINAFTER CALLED POINT 'A';

THENCE SOUTHERLY ALONG SAID CURVE TO THE LEFT, THROUGH A CENTRAL ANGLE OF 5°13'04" AN ARC DISTANCE OF 32.78 FEET TO THE NORTH LINE OF THE SOUTH 310 FEET OF SAID SUBDIVISION AND THE POINT OF BEGINNING:

THENCE SOUTH 88°19'17" WEST A DISTANCE OF 188.52 FEET TO THE EAST MARGIN OF 124TH AVENUE NORTHEAST;

THENCE NORTH 01°43'38" EAST, ALONG THE EAST MARGIN, A DISTANCE OF 117.99 FEET TO THE NORTH LINE OF THE SOUTH ONE ACRE OF THAT PORTION OF SAID SUBDIVISION LYING NORTHWESTERLY O F COUNTY ROAD NO. 970;

THENCE NORTH 88°19'16" EAST, ALONG THE NORTH LINE, A DISTANCE OF 233.33 FEET TO THE NORTHWESTERLY MARGIN OF SLATER AVENUE NORTHEAST;

THENCE SOUTH 41°14'03" WEST, ALONG THE NORTHWESTERLY MARGIN, A DISTANCE OF 9.27 FEET TO A POINT ON A CURVE, THE CENTER OF WHICH IS THE AFOREMENTIONED POINT 'A';

THENCE SOUTHERLY, ALONG THE CURVE TO THE LEFT, THROUGH A CENTRAL ANGLE OF 19°10'55" AN ARC DISTANCE OF 120.52 FEET TO THE POINT OF BEGINNING.

#### SAID EASEMENT DESCRIBED AS FOLLOWS:

COMMENCING AT THE SOUTHWEST CORNER OF SAID PARCEL;

THENCE NORTH 88°19'46" EAST, ALONG THE SOUTH PARCEL LINE, A DISTANCE OF 12.02 FEET; THENCE NORTH 01°43'36" EAST, A DISTANCE OF 41.33 FEET TO THE POINT OF BEGINNING;


THENCE CONTINUING NORTH 01°43'36" EAST, A DISTANCE OF 38.00 FEET;

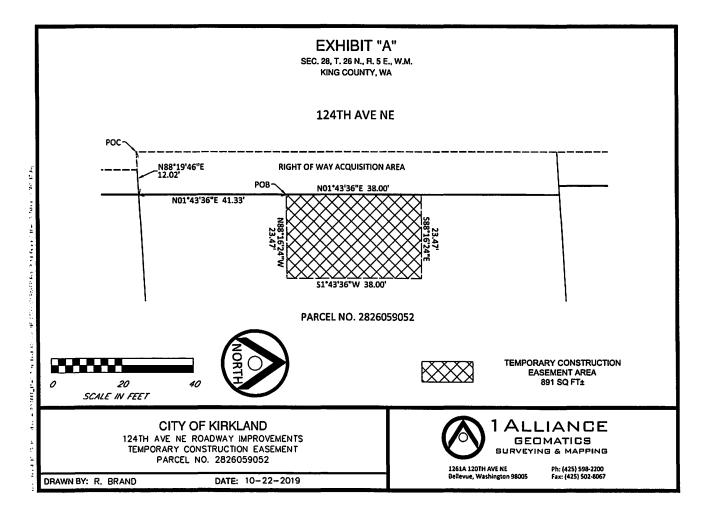
THENCE SOUTH 88°16'24" EAST, A DISTANCE OF 23.47 FEET;

THENCE SOUTH 01°43'36" WEST, A DISTANCE OF 38.00 FEET;

THENCE NORTH 88°16'24" WEST, A DISTANCE OF 23.47 FEET TO THE POINT OF BEGINNING.

CONTAINING 891 SQUARE FEET, MORE OR LESS.





# EXHIBIT "A" Legal Description of Entire Property

OWNER: Kirkland Totem Real Estate

PARCEL NO. 2826059060

THAT PORTION OF THE RECORD OF SURVEY LABELED AS "CURRY" AS RECORDED UNDER THE RECORDING NUMBER 7712149014, RECORDS OF KING COUNTY, WASHINGTON.

EXCEPT THAT PORTION LYING WITHIN THE RIGHT OF WAY OF 124TH AVENUE NORTHEAST.

# Legal Description of Temporary Construction Easement

THAT PORTION OF THE RECORD OF SURVEY LABELED AS "CURRY" AS RECORDED UNDER THE RECORDING NUMBER 7712149014, RECORDS OF KING COUNTY, WASHINGTON.

EXCEPT THAT PORTION LYING WITHIN THE RIGHT OF WAY OF 124TH AVENUE NORTHEAST.

#### SAID EASEMENT DESCRIBED AS FOLLOWS:

COMMENCING AT THE NORTHWEST CORNER OF SAID PARCEL;

THENCE SOUTH 87°05'26" EAST, ALONG THE NORTH LINE OF SAID PARCEL, A DISTANCE OF 9.51 FEET:

THENCE SOUTH 02°26'20" WEST, A DISTANCE OF 33.18 FEET;

THENCE SOUTH 02°23'39" WEST, A DISTANCE OF 34.00 FEET:

THENCE SOUTH 02°27'12" WEST, A DISTANCE OF 0.50 FEET TO A POINT HEREINAFTER KNOWN AS POINT 'A';

THENCE SOUTH 87°33'40" EAST, A DISTANCE OF 14.00 FEET TO THE POINT OF BEGINNING;

THENCE CONTINUING SOUTH 87°33'40" EAST, A DISTANCE OF 23.06 FEET:

THENCE NORTH 02°26'20" EAST, A DISTANCE OF 35.00 FEET:

THENCE NORTH 87°33'40" WEST, A DISTANCE OF 23.06 FEET;

THENCE SOUTH 02°26'20" WEST, A DISTANCE OF 35.00 FEET TO THE POINT OF BEGINNING.

## TOGETHER WITH:

#### COMMENCING AT SAID POINT 'A';

THENCE SOUTH 02°27'12" WEST, A DISTANCE OF 104.87 FEET;

THENCE SOUTH 87°32'48" EAST, A DISTANCE OF 14.49 FEET TO THE POINT OF BEGINNING;

THENCE SOUTH 02°26'20" WEST, A DISTANCE OF 34.00 FEET;

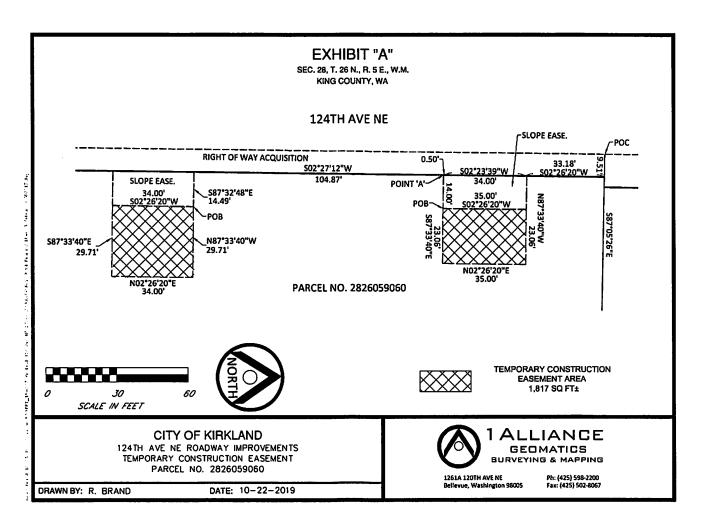
THENCE SOUTH 87°33'40" EAST, A DISTANCE OF 29.71 FEET:

THENCE NORTH 02°26'20" EAST, A DISTANCE OF 34.00 FEET;

THENCE NORTH 87°33'40" WEST, A DISTANCE OF 29.71 FEET TO THE POINT OF BEGINNING.

CONTAINING 1,817 SQUARE FEET, MORE OR LESS.





# EXHIBIT "A" Legal Description of Entire Property

OWNER: Kirkland Totem Real Estate

PARCEL NO. 2826059060

THAT PORTION OF THE RECORD OF SURVEY LABELED AS "CURRY" AS RECORDED UNDER THE RECORDING NUMBER 7712149014, RECORDS OF KING COUNTY, WASHINGTON.

EXCEPT THAT PORTION LYING WITHIN THE RIGHT OF WAY OF 124TH AVENUE NORTHEAST.

## Legal Description of Slope Easement

THAT PORTION OF THE RECORD OF SURVEY LABELED AS "CURRY" AS RECORDED UNDER THE RECORDING NUMBER 7712149014, RECORDS OF KING COUNTY, WASHINGTON.

EXCEPT THAT PORTION LYING WITHIN THE RIGHT OF WAY OF 124TH AVENUE NORTHEAST.

#### SAID EASEMENT DESCRIBED AS FOLLOWS:

COMMENCING AT THE NORTHWEST CORNER OF SAID PARCEL;

THENCE SOUTH 87°05'26" EAST, ALONG THE NORTH LINE OF SAID PARCEL, A DISTANCE OF 9.51 FEET:

THENCE SOUTH 02°26'20" WEST, A DISTANCE OF 32.68 FEET TO THE POINT OF BEGINNING;

THENCE CONTINUING SOUTH 02°26'20" WEST, A DISTANCE OF 0.50 FEET;

THENCE SOUTH 02°23'39" WEST, A DISTANCE OF 34.00 FEET;

THENCE SOUTH 02°27'12" WEST, A DISTANCE OF 0.50 FEET TO A POINT HEREINAFTER KNOWN AS POINT 'A';

THENCE SOUTH 87°33'40" EAST, A DISTANCE OF 14.00 FEET;

THENCE NORTH 02°26'20" EAST, A DISTANCE OF 35.00 FEET;

THENCE NORTH 87°33'40" WEST, A DISTANCE OF 14.03 FEET TO THE POINT OF BEGINNING.

#### TOGETHER WITH;

#### COMMENCING AT SAID POINT 'A';

THENCE SOUTH 02°27'12" WEST, A DISTANCE OF 104.87 FEET TO THE POINT OF BEGINNING;

THENCE CONTINUING SOUTH 02°27'12" WEST, A DISTANCE OF 0.50 FEET;

THENCE SOUTH 02°26'33" WEST, A DISTANCE OF 33.04 FEET;


THENCE SOUTH 02°26'05" WEST, A DISTANCE OF 0.50 FEET;

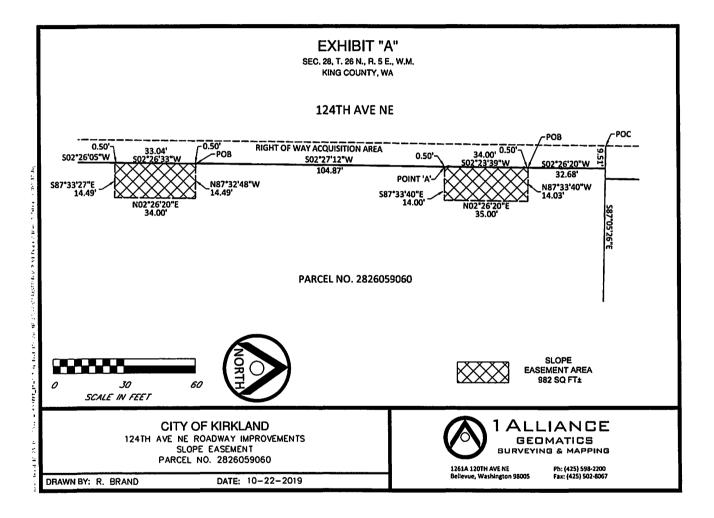
THENCE SOUTH 87°33'27" EAST, A DISTANCE OF 14.49 FEET;

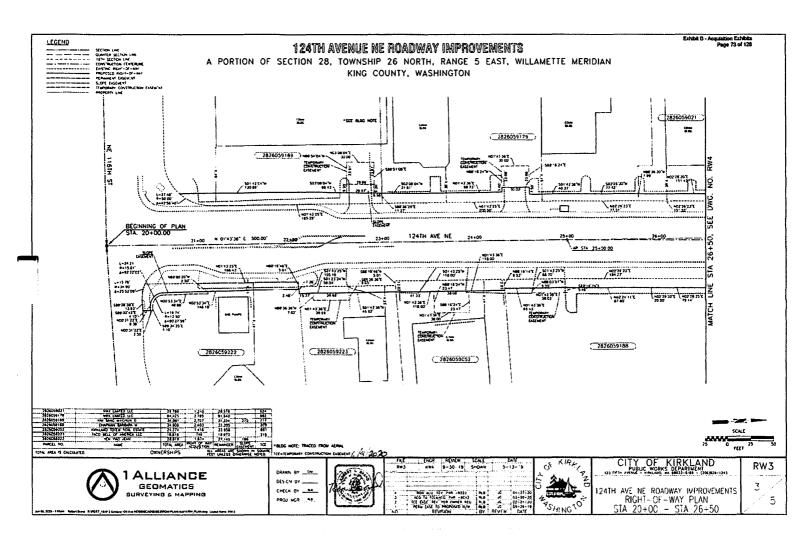
THENCE NORTH 02°26'20" EAST, A DISTANCE OF 34.00 FEET;

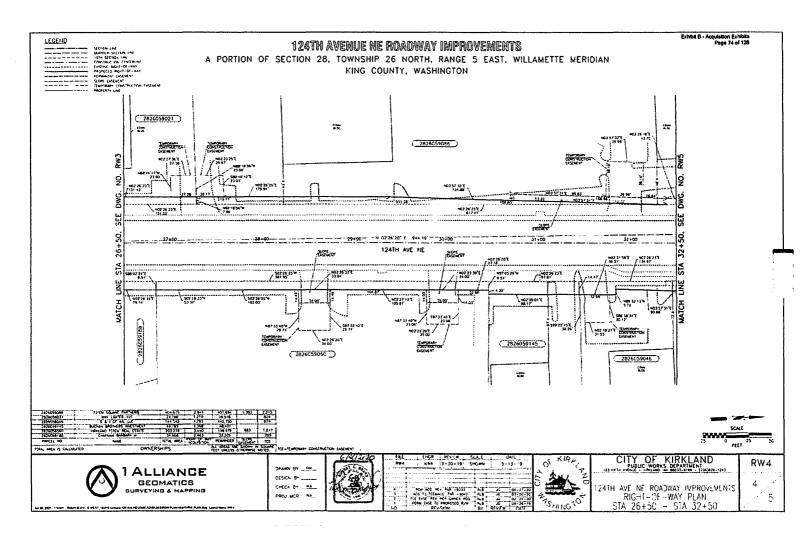
THENCE NORTH 87°32'48" WEST, A DISTANCE OF 14.49 FEET TO THE POINT OF BEGINNING.

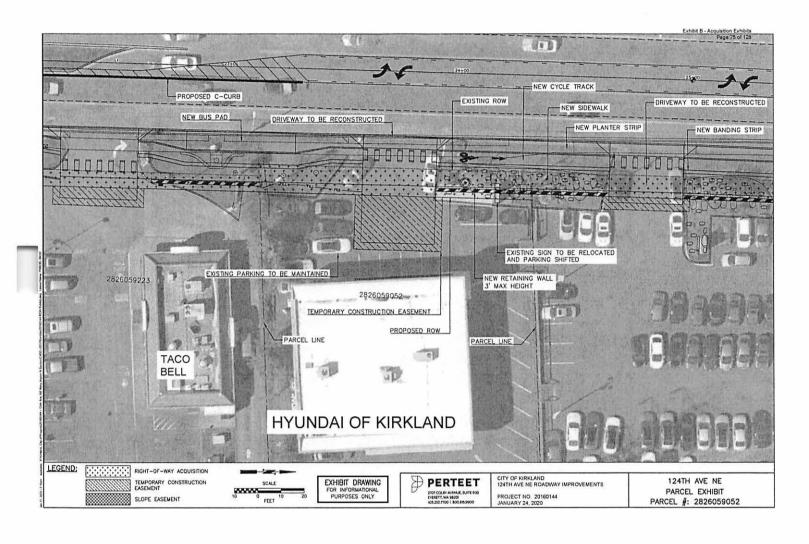
CONTAINING 982 SQUARE FEET, MORE OR LESS.




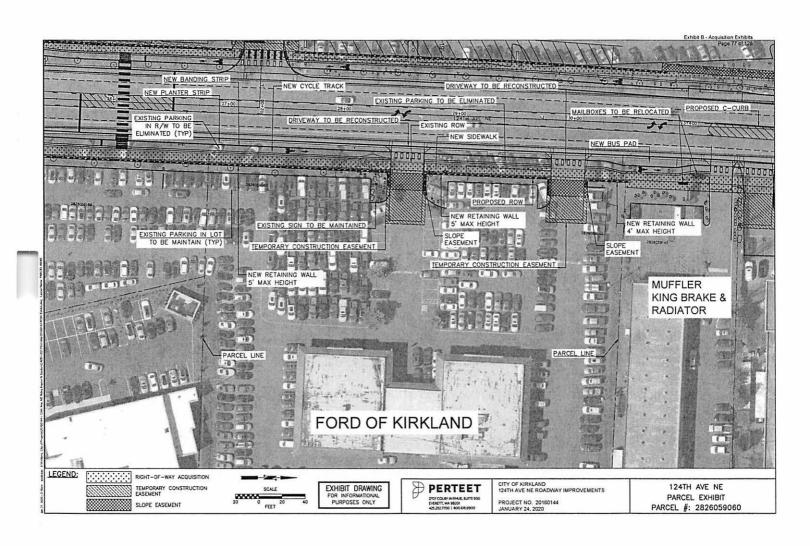












# Legal Description of Entire Property

**OWNER: Totem Square Partners** 

PARCEL NO. 2826059086

THAT PORTION OF THE SOUTHEAST QUARTER OF THE SOUTHWEST QUARTER OF SECTION 28, TOWNSHIP 26 NORTH, RANGE 5 EAST, W.M., IN KING COUNTY, WASHINGTON, DESCRIBED AS FOLLOWS:

BEGINNING AT THE SOUTHEAST CORNER OF SAID SUBDIVISION;

THENCE NORTH 01°43'38" EAST ALONG THE EAST LINE THEREOF A DISTANCE OF 1,346.94 FEET TO THE NORTHEAST CORNER OF SAID SUBDIVISION;

THENCE NORTH 89°19'00" WEST ALONG THE NORTH LINE OF SAID SUBDIVISION A DISTANCE OF 332.98 FEET TO THE TRUE POINT OF BEGINNING, SAID POINT ALSO BEING THE NORTHWEST CORNER OF THE EAST HALF OF THE EAST HALF OF SAID SUBDIVISION;

THENCE SOUTH 01°38'29" WEST ALONG THE WEST LINE THEREOF A DISTANCE OF 328.85 FEET; THENCE NORTH 89°19'00" WEST A DISTANCE OF 491.06 FEET TO THE EASTERLY RIGHT OF WAY MARGIN OF THE NORTHERN PACIFIC RAILROAD COMPANY, AS CONVEYED BY DEEDS RECORDED UNDER RECORDING NUMBERS 266024 AND 268920;

THENCE SOUTH 41°32'07" WEST ALONG SAID EASTERLY RIGHT OF WAY LINE A DISTANCE OF 258.24 FEET TO THE EASTERLY LINE OF PRIMARY STATE HIGHWAY NUMBER 1, AS RECORDED UNDER RECORDING NUMBER 4562538;

THENCE ALONG A CURVE TO THE RIGHT, THE CENTER OF WHICH BEARS SOUTH 73°45'17" WEST, HAVING A RADIUS OF 4,422.50 FEET, AN ARC DISTANCE OF 253.49 FEET;

THENCE NORTH 77°02'21" EAST ALONG A RADIAL LINE, A DISTANCE OF 185.00 FEET;

THENCE ALONG SAID HIGHWAY LINE ON A CURVE TO THE RIGHT WITH A RADIUS OF 4,607.50 FEET, A CENTRAL ANGLE OF 00°33'44", AN ARC DISTANCE OF 45.09 FEET TO THE SOUTH LINE OF THE NORTH 100 FEET OF THE EAST 5 ACRES OF THE SOUTHWEST QUARTER OF THE SOUTHEAST QUARTER OF THE SOUTHWEST QUARTER OF SAID SECTION;

THENCE ALONG SAID SOUTH LINE SOUTH 88°57'48" EAST 63.79 FEET;

THENCE NORTH 01°33'18" EAST A DISTANCE OF 100.00 FEET:

THENCE SOUTH 88°57'48" EAST 331.94 FEET TO THE WEST LINE OF THE EAST HALF OF THE EAST HALF OF THE SOUTHEAST QUARTER OF THE SOUTHWEST QUARTER OF SAID SECTION 28;

THENCE NORTH 01°38'29" EAST ALONG SAID WEST LINE A DISTANCE OF 54.57 FEET;

THENCE SOUTH 89°19'00" EAST A DISTANCE OF 292.91 FEET TO THE WESTERLY MARGIN OF 124TH AVENUE NORTHEAST:

THENCE NORTH 02°26'36" EAST ALONG SAID WESTERLY MARGIN A DISTANCE OF 617.17 FEET TO A POINT ON THE NORTH LINE OF THE SOUTHEAST QUARTER OF THE SOUTHWEST QUARTER OF SAID SECTION 28, WHICH BEARS SOUTH 89°19'00" EAST FROM THE TRUE POINT OF BEGINNING; THENCE NORTH 89°19'00" WEST ALONG SAID NORTH LINE A DISTANCE OF 301.55 FEET TO THE TRUE POINT OF BEGINNING;

EXCEPT THAT PORTION CONDEMNED FOR PRIMARY STATE HIGHWAY NUMBER 1 (SR-405) BY KING COUNTY SUPERIOR COURT CAUSE NUMBER 699764.

# Legal Description of Temporary Construction Easement

A PORTION OF THE FOLLOWING DESCRIBED PARCEL:

THAT PORTION OF THE SOUTHEAST QUARTER OF THE SOUTHWEST QUARTER OF SECTION 28, TOWNSHIP 26 NORTH, RANGE 5 EAST, W.M., IN KING COUNTY, WASHINGTON, DESCRIBED AS FOLLOWS:

BEGINNING AT THE SOUTHEAST CORNER OF SAID SUBDIVISION;

THENCE NORTH 01°43'38" EAST ALONG THE EAST LINE THEREOF A DISTANCE OF 1,346.94 FEET TO THE NORTHEAST CORNER OF SAID SUBDIVISION;

THENCE NORTH 89°19'00" WEST ALONG THE NORTH LINE OF SAID SUBDIVISION A DISTANCE OF 332.98 FEET TO THE TRUE POINT OF BEGINNING, SAID POINT ALSO BEING THE NORTHWEST CORNER OF THE EAST HALF OF THE EAST HALF OF SAID SUBDIVISION:

THENCE SOUTH 01°38'29" WEST ALONG THE WEST LINE THEREOF A DISTANCE OF 328.85 FEET; THENCE NORTH 89°19'00" WEST A DISTANCE OF 491.06 FEET TO THE EASTERLY RIGHT OF WAY MARGIN OF THE NORTHERN PACIFIC RAILROAD COMPANY, AS CONVEYED BY DEEDS RECORDED UNDER RECORDING NUMBERS 266024 AND 268920;

THENCE SOUTH 41°32'07" WEST ALONG SAID EASTERLY RIGHT OF WAY LINE A DISTANCE OF 258.24 FEET TO THE EASTERLY LINE OF PRIMARY STATE HIGHWAY NUMBER 1, AS RECORDED UNDER RECORDING NUMBER 4562538:

THENCE ALONG A CURVE TO THE RIGHT, THE CENTER OF WHICH BEARS SOUTH 73°45'17" WEST, HAVING A RADIUS OF 4,422.50 FEET, AN ARC DISTANCE OF 253.49 FEET;

THENCE NORTH 77°02'21" EAST ALONG A RADIAL LINE, A DISTANCE OF 185.00 FEET;

THENCE ALONG SAID HIGHWAY LINE ON A CURVE TO THE RIGHT WITH A RADIUS OF 4,607.50 FEET, A CENTRAL ANGLE OF 00°33'44", AN ARC DISTANCE OF 45.09 FEET TO THE SOUTH LINE OF THE NORTH 100 FEET OF THE EAST 5 ACRES OF THE SOUTHWEST QUARTER OF THE SOUTHEAST QUARTER OF THE SOUTHWEST QUARTER OF SAID SECTION;

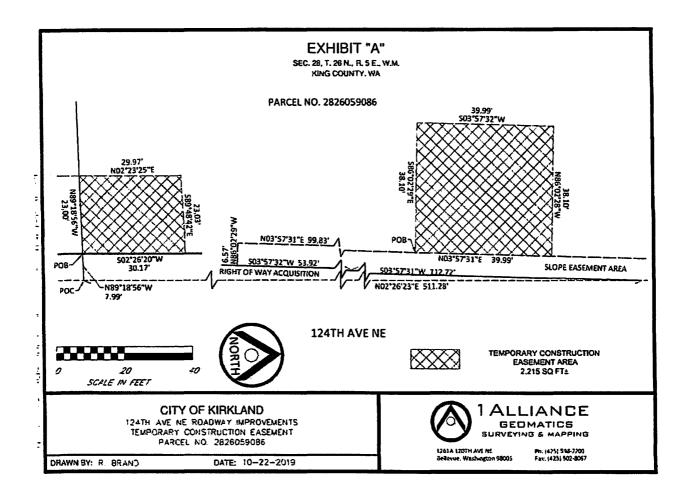
THENCE ALONG SAID SOUTH LINE SOUTH 88°57'48" EAST 63.79 FEET:

THENCE NORTH 01°33'18" EAST A DISTANCE OF 100.00 FEET;

THENCE SOUTH 88°57'48" EAST 331.94 FEET TO THE WEST LINE OF THE EAST HALF OF THE EAST HALF OF THE SOUTHEAST QUARTER OF THE SOUTHWEST QUARTER OF SAID SECTION 28; THENCE NORTH 01°38'29" EAST ALONG SAID WEST LINE A DISTANCE OF 54.57 FEET; THENCE SOUTH 89°19'00" EAST A DISTANCE OF 292.91 FEET TO THE WESTERLY MARGIN OF 124TH AVENUE NORTHEAST;

THENCE NORTH 02°26'36" EAST ALONG SAID WESTERLY MARGIN A DISTANCE OF 617.17 FEET TO A POINT ON THE NORTH LINE OF THE SOUTHEAST QUARTER OF THE SOUTHWEST QUARTER OF SAID SECTION 28, WHICH BEARS SOUTH 89°19'00" EAST FROM THE TRUE POINT OF BEGINNING; THENCE NORTH 89°19'00" WEST ALONG SAID NORTH LINE A DISTANCE OF 301.55 FEET TO THE TRUE POINT OF BEGINNING;

EXCEPT THAT PORTION CONDEMNED FOR PRIMARY STATE HIGHWAY NUMBER 1 (SR-405) BY KING COUNTY SUPERIOR COURT CAUSE NUMBER 699764.



## Legal Description of Entire Property

**OWNER: Totem Square Partners** 

PARCEL NO. 2826059086

THAT PORTION OF THE SOUTHEAST QUARTER OF THE SOUTHWEST QUARTER OF SECTION 28, TOWNSHIP 26 NORTH, RANGE 5 EAST, W.M., IN KING COUNTY, WASHINGTON, DESCRIBED AS FOLLOWS:

BEGINNING AT THE SOUTHEAST CORNER OF SAID SUBDIVISION;

THENCE NORTH 01°43'38" EAST ALONG THE EAST LINE THEREOF A DISTANCE OF 1,346.94 FEET TO THE NORTHEAST CORNER OF SAID SUBDIVISION:

THENCE NORTH 89°19'00" WEST ALONG THE NORTH LINE OF SAID SUBDIVISION A DISTANCE OF 332.98 FEET TO THE TRUE POINT OF BEGINNING, SAID POINT ALSO BEING THE NORTHWEST CORNER OF THE EAST HALF OF THE EAST HALF OF SAID SUBDIVISION;

THENCE SOUTH 01°38'29" WEST ALONG THE WEST LINE THEREOF A DISTANCE OF 328.85 FEET; THENCE NORTH 89°19'00" WEST A DISTANCE OF 491.06 FEET TO THE EASTERLY RIGHT OF WAY MARGIN OF THE NORTHERN PACIFIC RAILROAD COMPANY, AS CONVEYED BY DEEDS RECORDED UNDER RECORDING NUMBERS 266024 AND 268920:

THENCE SOUTH 41°32'07" WEST ALONG SAID EASTERLY RIGHT OF WAY LINE A DISTANCE OF 258.24 FEET TO THE EASTERLY LINE OF PRIMARY STATE HIGHWAY NUMBER 1, AS RECORDED UNDER RECORDING NUMBER 4562538:

THENCE ALONG A CURVE TO THE RIGHT, THE CENTER OF WHICH BEARS SOUTH 73°45'17" WEST, HAVING A RADIUS OF 4,422.50 FEET, AN ARC DISTANCE OF 253.49 FEET;

THENCE NORTH 77°02'21" EAST ALONG A RADIAL LINE, A DISTANCE OF 185.00 FEET;

THENCE ALONG SAID HIGHWAY LINE ON A CURVE TO THE RIGHT WITH A RADIUS OF 4,607.50 FEET, A CENTRAL ANGLE OF 00°33'44", AN ARC DISTANCE OF 45.09 FEET TO THE SOUTH LINE OF THE NORTH 100 FEET OF THE EAST 5 ACRES OF THE SOUTHWEST QUARTER OF THE SOUTHEAST OUARTER OF THE SOUTHWEST OUARTER OF SAID SECTION;

THENCE ALONG SAID SOUTH LINE SOUTH 88°57'48" EAST 63.79 FEET;

THENCE NORTH 01°33'18" EAST A DISTANCE OF 100.00 FEET;

THENCE SOUTH 88°57'48" EAST 331.94 FEET TO THE WEST LINE OF THE EAST HALF OF THE EAST HALF OF THE SOUTHEAST QUARTER OF THE SOUTHWEST QUARTER OF SAID SECTION 28;

THENCE NORTH 01°38'29" EAST ALONG SAID WEST LINE A DISTANCE OF 54.57 FEET;

THENCE SOUTH 89°19'00" EAST A DISTANCE OF 292.91 FEET TO THE WESTERLY MARGIN OF 124TH AVENUE NORTHEAST:

THENCE NORTH 02°26'36" EAST ALONG SAID WESTERLY MARGIN A DISTANCE OF 617.17 FEET TO A POINT ON THE NORTH LINE OF THE SOUTHEAST QUARTER OF THE SOUTHWEST QUARTER OF SAID SECTION 28, WHICH BEARS SOUTH 89°19'00" EAST FROM THE TRUE POINT OF BEGINNING; THENCE NORTH 89°19'00" WEST ALONG SAID NORTH LINE A DISTANCE OF 301.55 FEET TO THE TRUE POINT OF BEGINNING;

EXCEPT THAT PORTION CONDEMNED FOR PRIMARY STATE HIGHWAY NUMBER 1 (SR-405) BY KING COUNTY SUPERIOR COURT CAUSE NUMBER 699764.

## Legal Description of Right of Way Acquisition

#### A PORTION OF THE FOLLOWING DESCRIBED PARCEL:

THAT PORTION OF THE SOUTHEAST QUARTER OF THE SOUTHWEST QUARTER OF SECTION 28, TOWNSHIP 26 NORTH, RANGE 5 EAST, W.M., IN KING COUNTY, WASHINGTON, DESCRIBED AS FOLLOWS:

BEGINNING AT THE SOUTHEAST CORNER OF SAID SUBDIVISION;

THENCE NORTH 01°43'38" EAST ALONG THE EAST LINE THEREOF A DISTANCE OF 1,346.94 FEET TO THE NORTHEAST CORNER OF SAID SUBDIVISION;

THENCE NORTH 89°19'00" WEST ALONG THE NORTH LINE OF SAID SUBDIVISION A DISTANCE OF 332.98 FEET TO THE TRUE POINT OF BEGINNING, SAID POINT ALSO BEING THE NORTHWEST CORNER OF THE EAST HALF OF THE EAST HALF OF SAID SUBDIVISION;

THENCE SOUTH 01°38'29" WEST ALONG THE WEST LINE THEREOF A DISTANCE OF 328.85 FEET; THENCE NORTH 89°19'00" WEST A DISTANCE OF 491.06 FEET TO THE EASTERLY RIGHT OF WAY MARGIN OF THE NORTHERN PACIFIC RAILROAD COMPANY, AS CONVEYED BY DEEDS RECORDED UNDER RECORDING NUMBERS 266024 AND 268920;

THENCE SOUTH 41°32'07" WEST ALONG SAID EASTERLY RIGHT OF WAY LINE A DISTANCE OF 258.24 FEET TO THE EASTERLY LINE OF PRIMARY STATE HIGHWAY NUMBER 1, AS RECORDED UNDER RECORDING NUMBER 4562538;

THENCE ALONG A CURVE TO THE RIGHT, THE CENTER OF WHICH BEARS SOUTH 73°45'17" WEST, HAVING A RADIUS OF 4,422.50 FEET, AN ARC DISTANCE OF 253.49 FEET;

THENCE NORTH 77°02'21" EAST ALONG A RADIAL LINE, A DISTANCE OF 185.00 FEET;

THENCE ALONG SAID HIGHWAY LINE ON A CURVE TO THE RIGHT WITH A RADIUS OF 4,607.50 FEET, A CENTRAL ANGLE OF 00°33'44", AN ARC DISTANCE OF 45.09 FEET TO THE SOUTH LINE OF THE NORTH 100 FEET OF THE EAST 5 ACRES OF THE SOUTHWEST QUARTER OF THE SOUTHEAST QUARTER OF THE SOUTHWEST QUARTER OF SAID SECTION;

THENCE ALONG SAID SOUTH LINE SOUTH 88°57'48" EAST 63.79 FEET:

THENCE NORTH 01°33'18" EAST A DISTANCE OF 100.00 FEET;

THENCE SOUTH 88°57'48" EAST 331.94 FEET TO THE WEST LINE OF THE EAST HALF OF THE EAST HALF OF THE SOUTHEAST QUARTER OF THE SOUTHWEST QUARTER OF SAID SECTION 28;

THENCE NORTH 01°38'29" EAST ALONG SAID WEST LINE A DISTANCE OF 54.57 FEET;

THENCE SOUTH 89°19'00" EAST A DISTANCE OF 292.91 FEET TO THE WESTERLY MARGIN OF 124TH AVENUE NORTHEAST;

THENCE NORTH 02°26'36" EAST ALONG SAID WESTERLY MARGIN A DISTANCE OF 617.17 FEET TO A POINT ON THE NORTH LINE OF THE SOUTHEAST QUARTER OF THE SOUTHWEST QUARTER OF SAID SECTION 28, WHICH BEARS SOUTH 89°19'00" EAST FROM THE TRUE POINT OF BEGINNING; THENCE NORTH 89°19'00" WEST ALONG SAID NORTH LINE A DISTANCE OF 301.55 FEET TO THE TRUE POINT OF BEGINNING;

EXCEPT THAT PORTION CONDEMNED FOR PRIMARY STATE HIGHWAY NUMBER 1 (SR-405) BY KING COUNTY SUPERIOR COURT CAUSE NUMBER 699764.

#### SAID ACQUISITION DESCRIBED AS FOLLOWS:

BEGINNING AT THE SOUTHEAST CORNER OF THE ABOVE DESCRIBED PARCEL;

THENCE NORTH 02°26'23" EAST, ALONG THE WEST RIGHT OF WAY MARGIN OF 124TH AVENUE

NORTHEAST, A DISTANCE OF 511.28 FEET TO A POINT HEREINAFTER KNOWN AS POINT 'A';

THENCE SOUTH 03°57'31" WEST, A DISTANCE OF 112.72 FEET;

THENCE SOUTH 03°57'32" WEST, A DISTANCE OF 188.80 FEET;

THENCE SOUTH 02°26'20" WEST, A DISTANCE OF 210.11 FEET TO THE SOUTH LINE OF SAID PARCEL;

THENCE SOUTH 89°18'56" EAST, ALONG SAID SOUTH LINE, A DISTANCE OF 7.99 FEET TO THE POINT OF BEGINNING.

# TOGETHER WITH:

COMMENCING AT SAID POINT 'A';

THENCE NORTH 02°26'23" EAST, ALONG SAID MARGIN, A DISTANCE OF 89.15 FEET TO THE POINT OF BEGINNING:


THENCE CONTINUING NORTH 02°26'23" EAST, ALONG SAID MARGIN, A DISTANCE OF 16.98 FEET TO THE NORTHEAST CORNER OF SAID PARCEL;

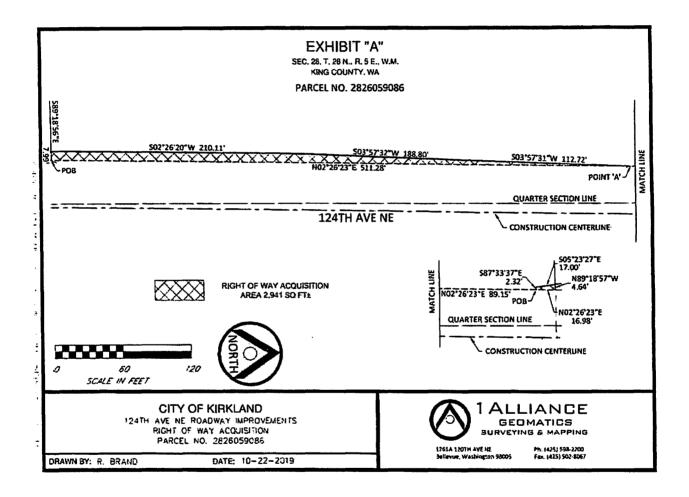
THENCE NORTH 89°18'57" WEST, ALONG THE NORTH LINE OF SAID PARCEL, A DISTANCE OF 4.64 FEET;

THENCE SOUTH 05°23'27" EAST, A DISTANCE OF 17.00 FEET;

THENCE SOUTH 87°33'37" EAST. A DISTANCE OF 2.32 FEET TO THE POINT OF BEGINNING.

CONTAINING 2,941 SQUARE FEET, MORE OR LESS.





# EXHIBIT "A" Legal Description of Entire Property

**OWNER: Totem Square Partners** 

PARCEL NO. 2826059086

THAT PORTION OF THE SOUTHEAST QUARTER OF THE SOUTHWEST QUARTER OF SECTION 28, TOWNSHIP 26 NORTH, RANGE 5 EAST, W.M., IN KING COUNTY, WASHINGTON, DESCRIBED AS FOLLOWS:

BEGINNING AT THE SOUTHEAST CORNER OF SAID SUBDIVISION:

THENCE NORTH 01°43'38" EAST ALONG THE EAST LINE THEREOF A DISTANCE OF 1,346.94 FEET TO THE NORTHEAST CORNER OF SAID SUBDIVISION:

THENCE NORTH 89°19'00" WEST ALONG THE NORTH LINE OF SAID SUBDIVISION A DISTANCE OF 332.98 FEET TO THE TRUE POINT OF BEGINNING, SAID POINT ALSO BEING THE NORTHWEST CORNER OF THE EAST HALF OF THE EAST HALF OF SAID SUBDIVISION;

THENCE SOUTH 01°38'29" WEST ALONG THE WEST LINE THEREOF A DISTANCE OF 328.85 FEET; THENCE NORTH 89°19'00" WEST A DISTANCE OF 491.06 FEET TO THE EASTERLY RIGHT OF WAY MARGIN OF THE NORTHERN PACIFIC RAILROAD COMPANY, AS CONVEYED BY DEEDS RECORDED UNDER RECORDING NUMBERS 266024 AND 268920;

THENCE SOUTH 41°32'07" WEST ALONG SAID EASTERLY RIGHT OF WAY LINE A DISTANCE OF 258.24 FEET TO THE BASTERI.Y I.INF OF PRIMARY STATE HIGHWAY NUMBER 1, AS RECORDED UNDER RECORDING NUMBER 4562538;

THENCE ALONG A CURVE TO THE RIGHT, THE CENTER OF WHICH BEARS SOUTH 73°45'17" WEST, HAVING A RADIUS OF 4,422.50 FEET, AN ARC DISTANCE OF 253.49 FEET;

THENCE NORTH 77°02'21" EAST ALONG A RADIAL LINE, A DISTANCE OF 185.00 FEET;

THENCE ALONG SAID HIGHWAY LINE ON A CURVE TO THE RIGHT WITH A RADIUS OF 4,607.50 FEET, A CENTRAL ANGLE OF 00°33'44", AN ARC DISTANCE OF 45.09 FEET TO THE SOUTH LINE OF THE NORTH 100 FEET OF THE EAST 5 ACRES OF THE SOUTHWEST QUARTER OF THE SOUTHEAST QUARTER OF THE SOUTHWEST OUARTER OF SAID SECTION;

THENCE ALONG SAID SOUTH LINE SOUTH 88°57'48" EAST 63.79 FEET;

THENCE NORTH 01°33'18" EAST A DISTANCE OF 100.00 FEET:

THENCE SOUTH 88°57'48" EAST 331.94 FEET TO THE WEST LINE OF THE EAST HALF OF THE EAST HALF OF THE SOUTHEAST QUARTER OF THE SOUTHWEST QUARTER OF SAID SECTION 28; THENCE NORTH 01°38'29" EAST ALONG SAID WEST LINE A DISTANCE OF 54.57 FEET;

THENCE SOUTH 89°19'00" EAST A DISTANCE OF 292.91 FEET TO THE WESTERLY MARGIN OF 124TH AVENUE NORTHEAST;

THENCE NORTH 02°26'36" EAST ALONG SAID WESTERLY MARGIN A DISTANCE OF 617.17 FEET TO A POINT ON THE NORTH LINE OF THE SOUTHEAST QUARTER OF THE SOUTHWEST QUARTER OF SAID SECTION 28, WHICH BEARS SOUTH 89°19'00" EAST FROM THE TRUE POINT OF BEGINNING; THENCE NORTH 89°19'00" WEST ALONG SAID NORTH LINE A DISTANCE OF 301.55 FEET TO THE TRUE POINT OF BEGINNING:

EXCEPT THAT PORTION CONDEMNED FOR PRIMARY STATE HIGHWAY NUMBER 1 (SR-405) BY KING COUNTY SUPERIOR COURT CAUSE NUMBER 699764.

## Legal Description of Slope Easement

#### A PORTION OF THE FOLLOWING DESCRIBED PARCEL;

THAT PORTION OF THE SOUTHEAST QUARTER OF THE SOUTHWEST QUARTER OF SECTION 28, TOWNSHIP 26 NORTH, RANGE 5 EAST, W.M., IN KING COUNTY, WASHINGTON, DESCRIBED AS FOLLOWS:

BEGINNING AT THE SOUTHEAST CORNER OF SAID SUBDIVISION;

THENCE NORTH 01°43'38" EAST ALONG THE EAST LINE THEREOF A DISTANCE OF 1,346.94 FEET TO THE NORTHEAST CORNER OF SAID SUBDIVISION:

THENCE NORTH 89°19'00" WEST ALONG THE NORTH LINE OF SAID SUBDIVISION A DISTANCE OF 332.98 FEET TO THE TRUE POINT OF BEGINNING, SAID POINT ALSO BEING THE NORTHWEST CORNER OF THE EAST HALF OF THE EAST HALF OF SAID SUBDIVISION:

THENCE SOUTH 01°38'29" WEST ALONG THE WEST LINE THEREOF A DISTANCE OF 328.85 FEET; THENCE NORTH 89°19'00" WEST A DISTANCE OF 491.06 FEET TO THE EASTERLY RIGHT OF WAY MARGIN OF THE NORTHERN PACIFIC RAILROAD COMPANY, AS CONVEYED BY DEEDS RECORDED UNDER RECORDING NUMBERS 266024 AND 268920:

THENCE SOUTH 41°32'07" WEST ALONG SAID EASTERLY RIGHT OF WAY LINE A DISTANCE OF 258.24 FEET TO THE EASTERLY LINE OF PRIMARY STATE HIGHWAY NUMBER 1, AS RECORDED UNDER RECORDING NUMBER 4562538;

THENCE ALONG A CURVE TO THE RIGHT, THE CENTER OF WHICH BEARS SOUTH 73°45'17" WEST, HAVING A RADIUS OF 4,422.50 FEET, AN ARC DISTANCE OF 253.49 FEET;

THENCE NORTH 77°02'21" EAST ALONG A RADIAL LINE, A DISTANCE OF 185.00 FEET;

THENCE ALONG SAID HIGHWAY LINE ON A CURVE TO THE RIGHT WITH A RADIUS OF 4,607.50 FEET, A CENTRAL ANGLE OF 00°33'44", AN ARC DISTANCE OF 45.09 FEET TO THE SOUTH LINE OF THE NORTH 100 FEET OF THE EAST 5 ACRES OF THE SOUTHWEST QUARTER OF THE SOUTHEAST QUARTER OF THE SOUTHWEST QUARTER OF SAID SECTION;

THENCE ALONG SAID SOUTH LINE SOUTH 88°57'48" EAST 63.79 FEET:

THENCE NORTH 01°33'18" EAST A DISTANCE OF 100.00 FEET;

THENCE SOUTH 88°57'48" EAST 331.94 FEET TO THE WEST LINE OF THE EAST HALF OF THE EAST HALF OF THE SOUTHEAST QUARTER OF THE SOUTHWEST QUARTER OF SAID SECTION 28;

THENCE NORTH 01°38'29" EAST ALONG SAID WEST LINE A DISTANCE OF 54.57 FEET;

THENCE SOUTH 89°19'00" EAST A DISTANCE OF 292.91 FEET TO THE WESTERLY MARGIN OF 124TH AVENUE NORTHEAST;

THENCE NORTH 02°26'36" EAST ALONG SAID WESTERLY MARGIN A DISTANCE OF 617.17 FEET TO A POINT ON THE NORTH LINE OF THE SOUTHEAST QUARTER OF THE SOUTHWEST QUARTER OF SAID SECTION 28, WHICH BEARS SOUTH 89°19'00" EAST FROM THE TRUE POINT OF BEGINNING; THENCE NORTH 89°19'00" WEST ALONG SAID NORTH LINE A DISTANCE OF 301.55 FEET TO THE TRUE POINT OF BEGINNING:

EXCEPT THAT PORTION CONDEMNED FOR PRIMARY STATE HIGHWAY NUMBER 1 (SR-405) BY KING COUNTY SUPERIOR COURT CAUSE NUMBER 699764.

#### SAID EASEMENT DESCRIBED AS FOLLOWS:

COMMENCING AT THE SOUTHEAST CORNER OF THE ABOVE DESCRIBED PARCEL; THENCE NORTH 02°26'23" EAST, ALONG THE WEST RIGHT OF WAY MARGIN OF 124TH AVENUE NORTHEAST, A DISTANCE OF 511.28 FEET TO THE POINT OF BEGINNING;

THENCE SOUTH 03°57'31" WEST, A DISTANCE OF 112.72 FEET;

THENCE SOUTH 03°57'32" WEST, A DISTANCE OF 53.92 FEET;

THENCE NORTH 86°02'29" WEST, A DISTANCE OF 6.57 FEET;

THENCE NORTH 03°57'31" EAST, A DISTANCE OF 166.66 FEET;

THENCE NORTH 02°26'10" EAST, A DISTANCE OF 43.70 FEET;

THENCE SOUTH 87°33'50" EAST, A DISTANCE OF 6.57 FEET TO SAID MARGIN;

THENCE SOUTH 02°26'23" WEST, ALONG SAID MARGIN, A DISTANCE OF 43.89 FEET TO THE POINT OF BEGINNING.

CONTAINING 1,383 SQUARE FEET, MORE OR LESS.



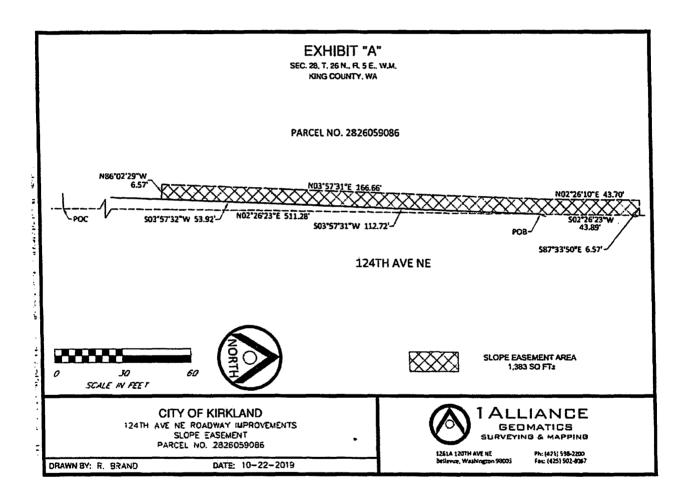

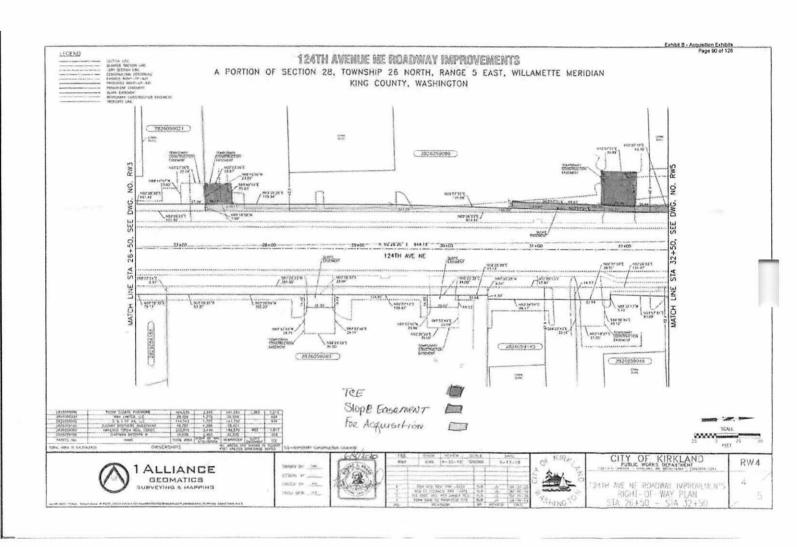
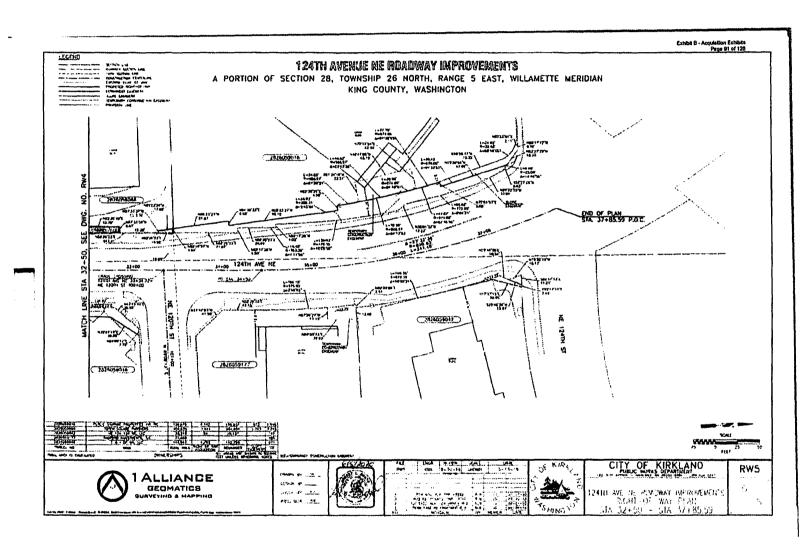


Exhibit B - Acquisition Exhibits Page 89 of 128







# Legal Description of Entire Property

OWNER: Sang M. Kim and Chun O. Kim, husband and wife

PARCEL NO. 2826059169

#### PARCEL A:

THAT SOUTH 300 FEET OF THE EAST QUARTER OF THE SOUTHEAST QUARTER OF THE SOUTHWEST QUARTER OF SECTION 28, TOWNSHIP 26 NORTH, RANGE 5 EAST, W.M., IN KING COUNTY, WASHINGTON;

EXCEPT THE WEST 142 FEET THEREOF;

AND EXCEPT THE SOUTH 30 FEET FOR COUNTY ROAD:

AND EXCEPT THAT PORTION THEREOF WHICH LIES WITHIN THE MARGINS OF SLATER AVENUE NORTHEAST, AS CONDEMNED BY KING COUNTY SUPERIOR COURT CAUSE NO. 930166;

AND EXCEPT THE NORTH 35 FEET OF THE SOUTH 65 FEET AS CONVEYED TO THE STATE OF WASHINGTON BY DEED RECORDED UNDER RECORDING NO. 6375631;

AND EXCEPT THE EAST 42 FEET AS CONVEYED TO KIN COUNTY BY DEEDS RECORDED UNDER RECORDING NOS. 6463988 AND 6465842.

#### PARCEL B:

AN EASEMENT FOR INGRESS AND EGRESS OVER THE EAST 10 FEET OF THE WEST 142 FEET OF THE SOUTH 300 FEET OF THE EAST QUARTER OF THE SOUTHEAST QUARTER OF THE SOUTHWEST QUARTER OF SECTION 28, TOWNSHIP 26 NORTH, RANGE 5 EAST, W.M., IN KING COUNTY WASHINGTON.

SITUATE IN THE CITY OF KIRKLAND, COUNTY OF KING, STATE OF WASHINGTON.

# Legal Description of Right of Way Acquisition

A PORTION OF THE FOLLOWING DESCRIBED PARCEL;

#### PARCEL A:

THAT SOUTH 300 FEET OF THE EAST QUARTER OF THE SOUTHEAST QUARTER OF THE SOUTHWEST QUARTER OF SECTION 28, TOWNSHIP 26 NORTH, RANGE 5 EAST, W.M., IN KING COUNTY, WASHINGTON;

**EXCEPT THE WEST 142 FEET THEREOF;** 

AND EXCEPT THE SOUTH 30 FEET FOR COUNTY ROAD;

AND EXCEPT THAT PORTION THEREOF WHICH LIES WITHIN THE MARGINS OF SLATER AVENUE NORTHEAST, AS CONDEMNED BY KING COUNTY SUPERIOR COURT CAUSE NO. 930166;

AND EXCEPT THE NORTH 35 FEET OF THE SOUTH 65 FEET AS CONVEYED TO THE STATE OF WASHINGTON BY DEED RECORDED UNDER RECORDING NO. 6375631;

AND EXCEPT THE EAST 42 FEET AS CONVEYED TO KIN COUNTY BY DEEDS RECORDED UNDER RECORDING NOS. 6463988 AND 6465842.

#### PARCEL B:

AN EASEMENT FOR INGRESS AND EGRESS OVER THE EAST 10 FEET OF THE WEST 142 FEET OF THE SOUTH 300 FEET OF THE EAST QUARTER OF THE SOUTHEAST QUARTER OF THE SOUTHWEST QUARTER OF SECTION 28, TOWNSHIP 26 NORTH, RANGE 5 EAST, W.M., IN KING COUNTY WASHINGTON.

SITUATE IN THE CITY OF KIRKLAND, COUNTY OF KING, STATE OF WASHINGTON.

SAID ACQUISITION DESCRIBED AS FOLLOWS:

BEGINNING AT THE NORTHEAST CORNER OF THE ABOVE DESCRIBED PARCEL;

THENCE SOUTH 01°42'25" WEST, ALONG THE WEST MARGIN OF 124TH AVENUE NORTHEAST, A DISTANCE OF 185.29 FEET TO A TANGENT CURVE TO THE RIGHT WITH A RADIUS OF 50.00 FEET;


THENCE SOUTHWESTERLY, ALONG SAID CURVE AND MARGIN, THROUGH A CENTRAL ANGLE OF 42°56'40" AND AN ARC LENGTH OF 37.48 FEET;

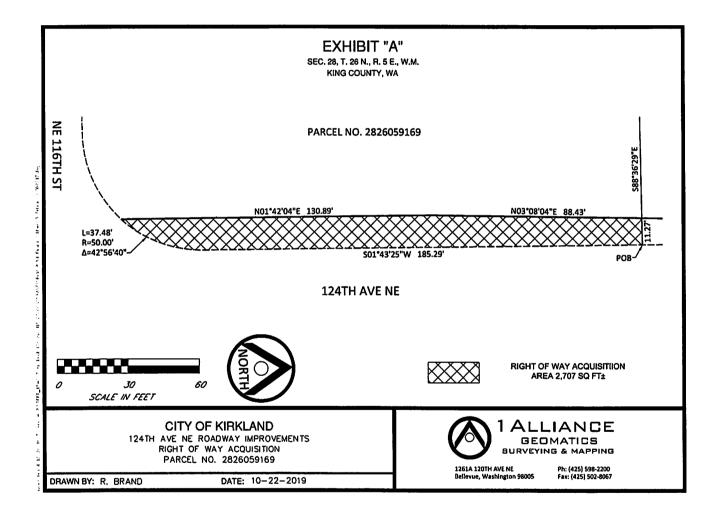
THENCE NORTH 01°43'04" EAST, A DISTANCE OF 130.89 FEET;

THENCE NORTH 03°08'04" EAST, A DISTANCE OF 88.43 FEET TO THE NORTH LINE OF SAID PARCEL;

THENCE SOUTH 88°36'29" EAST, ALONG SAID NORTH LINE, A DISTANCE OF 11.27 FEET TO THE POINT OF BEGINNING.

CONTAINING 2,707 SOUARE FEET, MORE OR LESS.





# Legal Description of Entire Property

OWNER: Sang M. Kim and Chun O. Kim, husband and wife

PARCEL NO. 2826059169

#### PARCEL A:

THAT SOUTH 300 FEET OF THE EAST QUARTER OF THE SOUTHEAST QUARTER OF THE SOUTHWEST QUARTER OF SECTION 28, TOWNSHIP 26 NORTH, RANGE 5 EAST, W.M., IN KING COUNTY, WASHINGTON;

EXCEPT THE WEST 142 FEET THEREOF;

AND EXCEPT THE SOUTH 30 FEET FOR COUNTY ROAD;

AND EXCEPT THAT PORTION THEREOF WHICH LIES WITHIN THE MARGINS OF SLATER AVENUE NORTHEAST, AS CONDEMNED BY KING COUNTY SUPERIOR COURT CAUSE NO. 930166;

AND EXCEPT THE NORTH 35 FEET OF THE SOUTH 65 FEET AS CONVEYED TO THE STATE OF WASHINGTON BY DEED RECORDED UNDER RECORDING NO. 6375631;

AND EXCEPT THE EAST 42 FEET AS CONVEYED TO KIN COUNTY BY DEEDS RECORDED UNDER RECORDING NOS. 6463988 AND 6465842.

#### PARCEL B:

AN EASEMENT FOR INGRESS AND EGRESS OVER THE EAST 10 FEET OF THE WEST 142 FEET OF THE SOUTH 300 FEET OF THE EAST QUARTER OF THE SOUTHEAST QUARTER OF THE SOUTHWEST QUARTER OF SECTION 28, TOWNSHIP 26 NORTH, RANGE 5 EAST, W.M., IN KING COUNTY WASHINGTON.

SITUATE IN THE CITY OF KIRKLAND, COUNTY OF KING, STATE OF WASHINGTON.

## Legal Description of Slope Easement

#### PARCEL A:

THAT SOUTH 300 FEET OF THE EAST QUARTER OF THE SOUTHEAST QUARTER OF THE SOUTHWEST QUARTER OF SECTION 28, TOWNSHIP 26 NORTH, RANGE 5 EAST, W.M., IN KING COUNTY, WASHINGTON;

EXCEPT THE WEST 142 FEET THEREOF;

AND EXCEPT THE SOUTH 30 FEET FOR COUNTY ROAD;

AND EXCEPT THAT PORTION THEREOF WHICH LIES WITHIN THE MARGINS OF SLATER AVENUE NORTHEAST, AS CONDEMNED BY KING COUNTY SUPERIOR COURT CAUSE NO. 930166;

AND EXCEPT THE NORTH 35 FEET OF THE SOUTH 65 FEET AS CONVEYED TO THE STATE OF WASHINGTON BY DEED RECORDED UNDER RECORDING NO. 6375631:

AND EXCEPT THE EAST 42 FEET AS CONVEYED TO KIN COUNTY BY DEEDS RECORDED UNDER RECORDING NOS. 6463988 AND 6465842.

#### PARCEL B:

AN EASEMENT FOR INGRESS AND EGRESS OVER THE EAST 10 FEET OF THE WEST 142 FEET OF THE SOUTH 300 FEET OF THE EAST QUARTER OF THE SOUTHEAST QUARTER OF THE SOUTHWEST QUARTER OF SECTION 28, TOWNSHIP 26 NORTH, RANGE 5 EAST, W.M., IN KING COUNTY WASHINGTON.


SITUATE IN THE CITY OF KIRKLAND, COUNTY OF KING, STATE OF WASHINGTON.

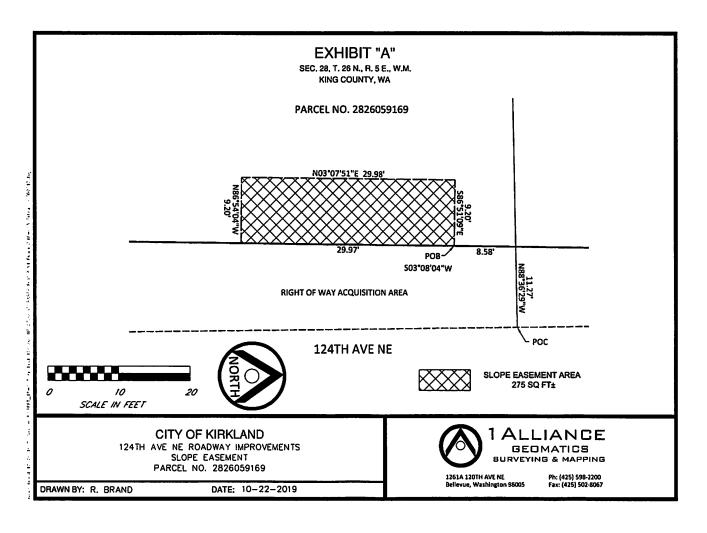
SAID EASEMENT DESCRIBED AS FOLLOWS:

COMMENCING AT THE NORTHEAST CORNER OF SAID PARCEL; THENCE NORTH 88°36'29" WEST, ALONG THE NORTH PARCEL LINE, A DISTANCE OF 11.27 FEET; THENCE SOUTH 03°08'04" WEST, A DISTANCE OF 8.58 FEET TO THE POINT OF BEGINNING;

THENCE CONTINUING SOUTH 03°08'04" WEST, A DISTANCE OF 29.97 FEET;
THENCE NORTH 86°54'04" WEST, A DISTANCE OF 9.20 FEET;
THENCE NORTH 03°07'51" EAST, A DISTANCE OF 29.98 FEET;
THENCE SOUTH 86°51'09" EAST, A DISTANCE OF 9.20 FEET TO THE POINT OF BEGINNING.

CONTAINING 275 SQUARE FEET, MORE OR LESS.





# Legal Description of Entire Property

OWNER: Sang M. Kim and Chun O. Kim, husband and wife

PARCEL NO. 2826059169

#### PARCEL A:

THAT SOUTH 300 FEET OF THE EAST QUARTER OF THE SOUTHEAST QUARTER OF THE SOUTHWEST QUARTER OF SECTION 28, TOWNSHIP 26 NORTH, RANGE 5 EAST, W.M., IN KING COUNTY, WASHINGTON;

EXCEPT THE WEST 142 FEET THEREOF;

AND EXCEPT THE SOUTH 30 FEET FOR COUNTY ROAD;

AND EXCEPT THAT PORTION THEREOF WHICH LIES WITHIN THE MARGINS OF SLATER AVENUE NORTHEAST, AS CONDEMNED BY KING COUNTY SUPERIOR COURT CAUSE NO. 930166;

AND EXCEPT THE NORTH 35 FEET OF THE SOUTH 65 FEET AS CONVEYED TO THE STATE OF WASHINGTON BY DEED RECORDED UNDER RECORDING NO. 6375631;

AND EXCEPT THE EAST 42 FEET AS CONVEYED TO KIN COUNTY BY DEEDS RECORDED UNDER RECORDING NOS. 6463988 AND 6465842.

#### PARCEL B:

AN EASEMENT FOR INGRESS AND EGRESS OVER THE EAST 10 FEET OF THE WEST 142 FEET OF THE SOUTH 300 FEET OF THE EAST QUARTER OF THE SOUTHEAST QUARTER OF THE SOUTHWEST QUARTER OF SECTION 28, TOWNSHIP 26 NORTH, RANGE 5 EAST, W.M., IN KING COUNTY WASHINGTON.

SITUATE IN THE CITY OF KIRKLAND, COUNTY OF KING, STATE OF WASHINGTON.

# Legal Description of Temporary Construction Easement

#### PARCEL A:

THAT SOUTH 300 FEET OF THE EAST QUARTER OF THE SOUTHEAST QUARTER OF THE SOUTHWEST QUARTER OF SECTION 28, TOWNSHIP 26 NORTH, RANGE 5 EAST, W.M., IN KING COUNTY, WASHINGTON;

EXCEPT THE WEST 142 FEET THEREOF;

AND EXCEPT THE SOUTH 30 FEET FOR COUNTY ROAD:

AND EXCEPT THAT PORTION THEREOF WHICH LIES WITHIN THE MARGINS OF SLATER AVENUE NORTHEAST, AS CONDEMNED BY KING COUNTY SUPERIOR COURT CAUSE NO. 930166;

AND EXCEPT THE NORTH 35 FEET OF THE SOUTH 65 FEET AS CONVEYED TO THE STATE OF WASHINGTON BY DEED RECORDED UNDER RECORDING NO. 6375631;

AND EXCEPT THE EAST 42 FEET AS CONVEYED TO KIN COUNTY BY DEEDS RECORDED UNDER RECORDING NOS. 6463988 AND 6465842.

#### PARCEL B:

AN EASEMENT FOR INGRESS AND EGRESS OVER THE EAST 10 FEET OF THE WEST 142 FEET OF THE SOUTH 300 FEET OF THE EAST QUARTER OF THE SOUTHEAST QUARTER OF THE SOUTHWEST QUARTER OF SECTION 28, TOWNSHIP 26 NORTH, RANGE 5 EAST, W.M., IN KING COUNTY WASHINGTON.

SITUATE IN THE CITY OF KIRKLAND, COUNTY OF KING, STATE OF WASHINGTON.

SAID EASEMENT DESCRIBED AS FOLLOWS:

COMMENCING AT THE NORTHEAST CORNER OF SAID PARCEL;

THENCE NORTH 88°36'29" WEST, ALONG THE NORTH PARCEL LINE, A DISTANCE OF 11.27 FEET;

THENCE SOUTH 03°08'04" WEST, A DISTANCE OF 8.58 FEET;

THENCE NORTH 86°51'09" WEST, A DISTANCE OF 9.20 FEET TO THE POINT OF BEGINNING;


THENCE CONTINUING NORTH 86°51'09" WEST, A DISTANCE OF 23.91 FEET;

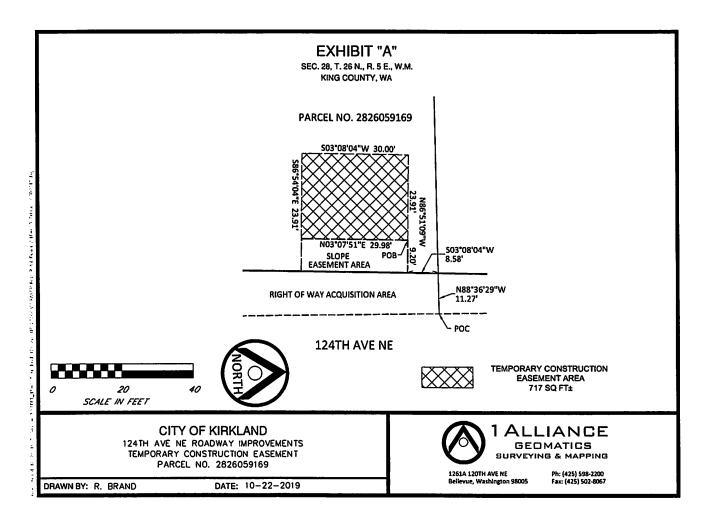
THENCE SOUTH 03°08'04" WEST, A DISTANCE OF 30.00 FEET;

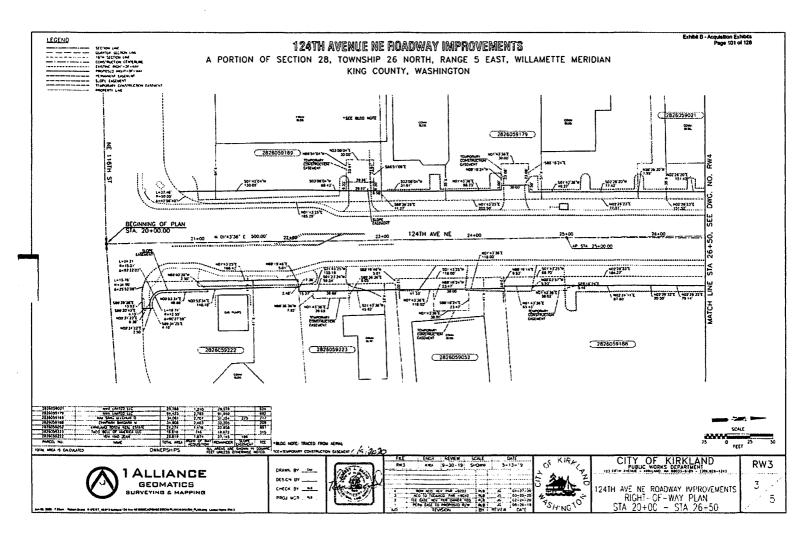
THENCE SOUTH 86°54'04" EAST, A DISTANCE OF 23.91 FEET;

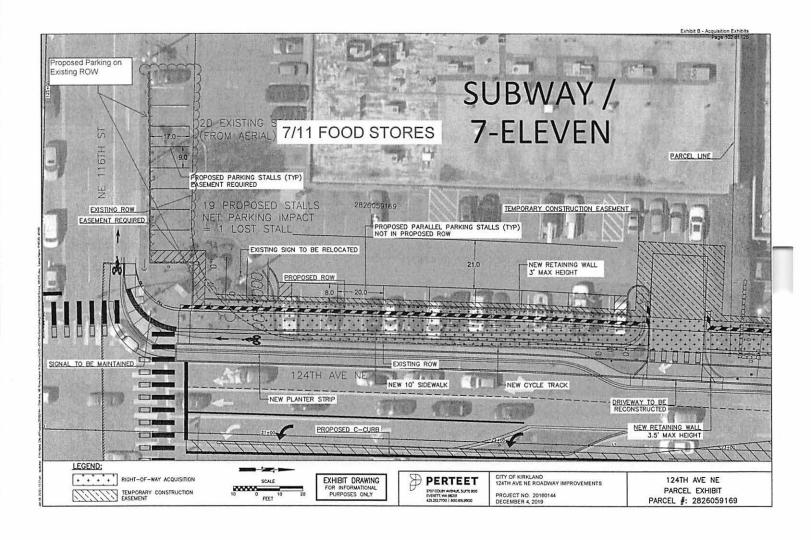
THENCE NORTH 03°07'51" EAST, A DISTANCE OF 29.98 FEET TO THE POINT OF BEGINNING.

CONTAINING 717 SQUARE FEET, MORE OR LESS.









## EXHIBIT "A" Legal Description of Entire Property

OWNER: RTL LLC

PARCEL NO. 2826059177

THAT PORTION OF THE NORTHWEST QUARTER OF THE SOUTHEAST QUARTER OF SECTION 28, TOWNSHIP 26 NORTH, RANGE 5 EAST, W.M., IN KING COUNTY, WASHINGTON, DESCRIBED AS FOLLOWS;

BEGINNING AT A POINT ON THE SOUTH LINE OF SAID SUBDIVISION, WHICH IS NORTH 89°08'55" EAST 177.68 FEET FROM THE SOUTHWEST CORNER THEREOF; THENCE NORTH 01°43'38" EAST PARALLEL WITH THE WEST LINE OF SAID SUBDIVISION 200.01 FEET;

THENCE SOUTH 89°08'55" WEST 128.94 FEET TO THE EASTERLY LINE OF 124TH AVENUE NORTHEAST, AS CONVEYED TO KING COUNTY BY DEED RECORDED UNDER RECORDING NO. 7101110275 (BEING A CORRECTION OF RECORDING NO. 6333571); THENCE SOUTHERLY ALONG SAID EASTERLY LINE TO THE SOUTH LINE OF SAID SUBDIVISION;

THENCE NORTH 89°08'55" EAST 125.0 FEET TO THE POINT OF BEGINNING;

EXCEPT THEREFROM THAT PORTION CONVEYED TO THE CITY OF KIRKLAND BY DEED RECORDED UNDER RECORDING NUMBER 20130617001621.

## Legal Description of Temporary Construction Easement

THAT PORTION OF THE NORTHWEST QUARTER OF THE SOUTHEAST QUARTER OF SECTION 28, TOWNSHIP 26 NORTH, RANGE 5 EAST, W.M., IN KING COUNTY, WASHINGTON, DESCRIBED AS FOLLOWS;

BEGINNING AT A POINT ON THE SOUTH LINE OF SAID SUBDIVISION, WHICH IS NORTH 89°08'55" EAST 177.68 FEET FROM THE SOUTHWEST CORNER THEREOF;

THENCE NORTH 01°43'38" EAST PARALLEL WITH THE WEST LINE OF SAID SUBDIVISION 200.01 FEET:

THENCE SOUTH 89°08'55" WEST 128.94 FEET TO THE EASTERLY LINE OF 124TH AVENUE NORTHEAST, AS CONVEYED TO KING COUNTY BY DEED RECORDED UNDER RECORDING NO. 7101110275 (BEING A CORRECTION OF RECORDING NO. 6333571);

THENCE SOUTHERLY ALONG SAID EASTERLY LINE TO THE SOUTH LINE OF SAID SUBDIVISION:

THENCE NORTH 89°08'55" EAST 125.0 FEET TO THE POINT OF BEGINNING;

EXCEPT THEREFROM THAT PORTION CONVEYED TO THE CITY OF KIRKLAND BY DEED RECORDED UNDER RECORDING NUMBER 20130617001621.

#### SAID EASEMENT DESCRIBED AS FOLLOWS:

BEGINNING AT THE NORTHWEST CORNER OF SAID PARCEL:


THENCE NORTH 89°09'08" EAST, ALONG THE NORTH LINE OF SAID PARCEL, A DISTANCE OF 16.57 FEET;

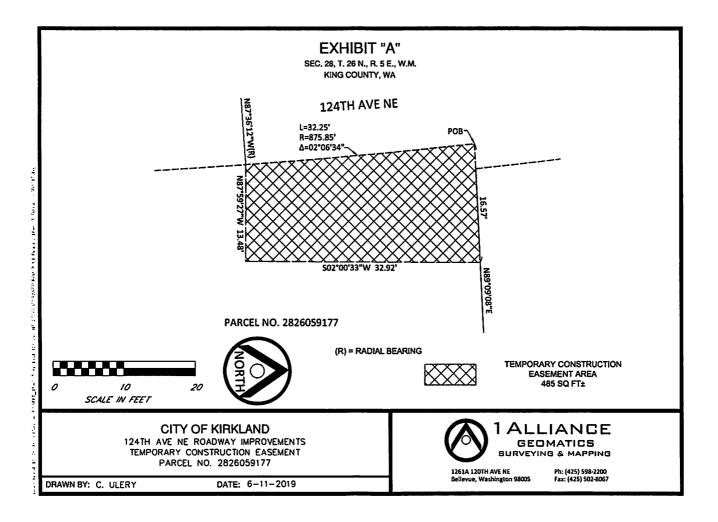
THENCE SOUTH 02°00'33" WEST, A DISTANCE OF 32.92 FEET;

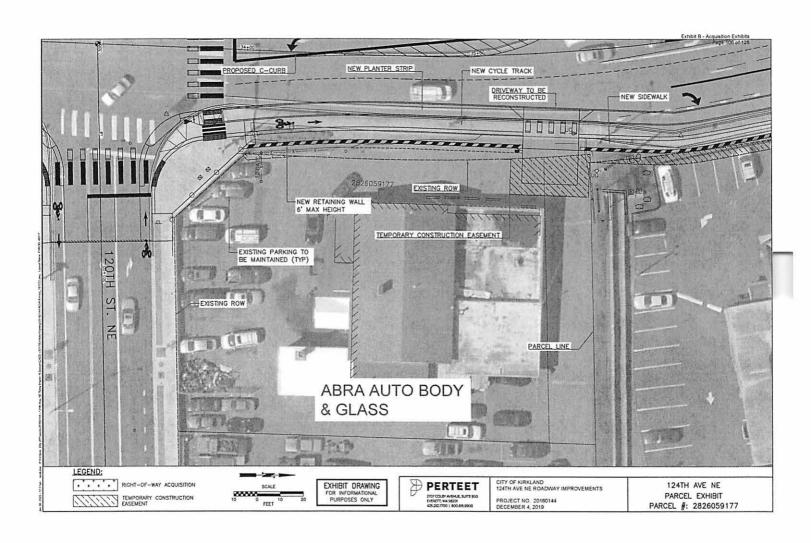
THENCE NORTH 87°59'27" WEST, A DISTANCE OF 13.48 FEET TO THE EAST MARGIN OF 124TH AVENUE NORTHEAST AND A NON-TANGENT CURVE TO THE LEFT WITH A RADIUS OF 875.85 FEET AND A RADIAL BEARING OF SOUTH 87°36'12" WEST;

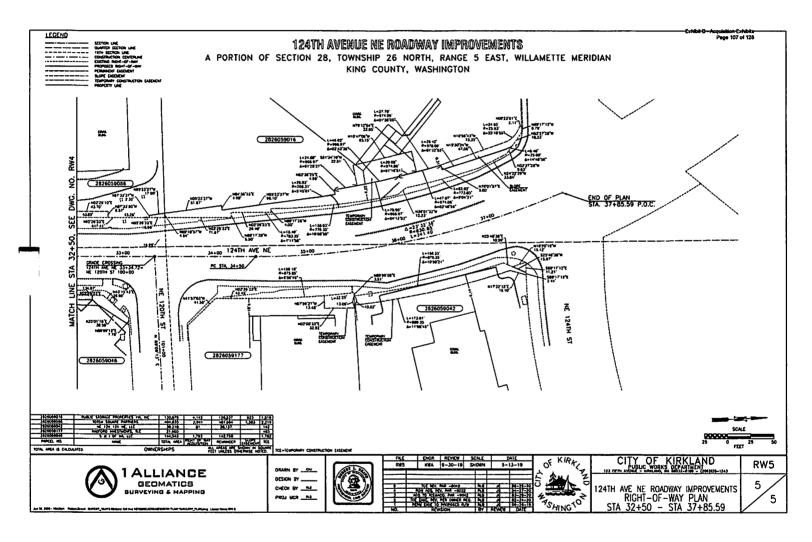
THENCE NORTHERLY, ALONG SAID CURVE AND EAST MARGIN, THORUGH A CENTRAL ANGLE OF 02°06'34" AND AN ARC DISTANCE OF 32.25 FEET TO THE POINT OF BEGINNING.

CONTAINING 485 SQUARE FEET, MORE OR LESS.









## EXHIBIT "A" Legal Description of Entire Property

OWNER: Barbara M. Chapman

PARCEL NO. 2826059188

PARCEL 2, KING COUNTY SHORT PLAT NUMBER 377058 REVISION, RECORDED UNDER RECORDING NUMBER 7909190757, BEING A REVISION OF THE SHORT PLAT RECORDED UNDER RECORDING NUMBER 7708180970 IN KING COUNTY, WASHINGTON.

LOCATED ON: 124TH AVE NE, KIRKLAND, WA 98034

## Legal Description of Right of Way Acquisition

A PORTION OF THE FOLLOWING DESCRIBED PARCEL;

THAT PORTION OF PARCEL 2, KING COUNTY SHORT PLAT NUMBER 377058 REVISION, RECORDED UNDER RECORDING NUMBER 7909190757, BEING A REVISION OF THE SHORT PLAT RECORDED UNDER RECORDING NUMBER 7708180970 IN KING COUNTY, WASHINGTON.

LOCATED ON: 124TH AVE NE, KIRKLAND, WA 98034

SAID ACQUISITION DESCRIBED AS FOLLOWS:

BEGINNING ON THE SOUTHWEST CORNER OF SAID PARCEL;

THENCE NORTH 01°43'25" EAST, ALONG THE EAST MARGIN OF 124TH AVENUE NORTHEAST, A DISTANCE OF 68.70 FEET TO AN ANGLE POINT IN SAID EAST MARGIN;

THENCE NORTH 02°26'23" EAST, ALONG SAID MARGIN, A DISTANCE OF 184.27 FEET TO THE NORTHWEST CORNER OF SAID PARCEL;

THENCE SOUTH 88°02'24" EAST, ALONG THE NORTH LINE OF SAID PARCEL, A DISTANCE OF 9.51 FEET:

THENCE SOUTH 02°26'35" WEST, A DISTANCE OF 79.14 FEET;

THENCE SOUTH 02°29'32" WEST, A DISTANCE OF 20.00 FEET;

THENCE SOUTH 02°24'11" WEST, A DISTANCE OF 87.80 FEET;

THENCE SOUTH 01°43'36" WEST, A DISTANCE OF 65.43 FEET TO THE SOUTH LINE OF SAID PARCEL, THENCE SOUTH 88°19'14" WEST, ALONG SAID PARCEL LINE, A DISTANCE OF 9.53 FEET TO THE POINT OF BEGINNING.

CONTAINING 2,403 SQUARE FEET, MORE OR LESS.



## EXHIBIT "A" SEC. 28, T. 26 N., R. 5 E., W.M. KING COUNTY, WA 124TH AVE NE NO1\*43'25"E 68.70' N02\*26'23"E 184.27' 502°29'32"W 20.00' S02°24'11"W 87.80 PARCEL NO. 2826059188 RIGHT OF WAY ACQUISITION AREA 2,403 SQ FT± 30 SCALE IN FEET 1 ALLIANCE CITY OF KIRKLAND 124TH AVE NE ROADWAY IMPROVEMENTS GEOMATICS RIGHT OF WAY ACQUISITION SURVEYING & MAPPING PARCEL NO. 2826059188 1261A 120TH AVE NE Bellevue, Washington 98005 Ph: (425) 598-2200 Fax: (425) 502-8067 DATE: 10-22-2019 DRAWN BY: R. BRAND

## EXHIBIT "A" Legal Description of Entire Property

OWNER: Barbara M. Chapman

PARCEL NO. 2826059188

PARCEL 2, KING COUNTY SHORT PLAT NUMBER 377058 REVISION, RECORDED UNDER RECORDING NUMBER 7909190757, BEING A REVISION OF THE SHORT PLAT RECORDED UNDER RECORDING NUMBER 7708180970 IN KING COUNTY, WASHINGTON.

LOCATED ON: 124TH AVE NE, KIRKLAND, WA 98034

1

## Legal Description of Temporary Construction Easement

THAT PORTION OF PARCEL 2, KING COUNTY SHORT PLAT NUMBER 377058 REVISION, RECORDED UNDER RECORDING NUMBER 7909190757, BEING A REVISION OF THE SHORT PLAT RECORDED UNDER RECORDING NUMBER 7708180970 IN KING COUNTY, WASHINGTON.

LOCATED ON: 124TH AVE NE, KIRKLAND, WA 98034

SAID EASEMENT DESCRIBED AS FOLLOWS:

COMMENCING ON THE SOUTHWEST CORNER OF SAID PARCEL, THENCE NORTH 88°19'14" EAST, ALONG THE SOUTH LINE OF SAID PARCEL, A DISTANCE OF 9.53 FEET:

THENCE NORTH 01°43'36" EAST, A DISTANCE OF 30.43 FEET TO THE POINT OF BEGINNING;

THENCE CONTINUING 01°43'36" EAST, A DISTANCE OF 35.00 FEET;


THENCE NORTH 02°24'11" EAST, A DISTANCE OF 3.00 FEET;

THENCE SOUTH 88°16'24" EAST, A DISTANCE OF 5.46 FEET;

THENCE SOUTH 01°43'36" WEST, A DISTANCE OF 38.02 FEET;

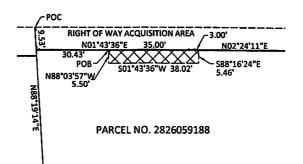
THENCE NORTH 88°03'57" WEST, A DISTANCE OF 5.50 FEET TO THE POINT OF BEGINNING.

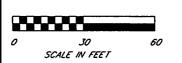
CONTAINING 209 SQUARE FEET, MORE OR LESS.



## **EXHIBIT "A"** SEC. 28, T. 26 N., R. 5 E., W.M. KING COUNTY, WA

#### 124TH AVE NE









TEMPORARY CONSTRUCTION EASEMENT AREA 209 SQ FT±

# CITY OF KIRKLAND

124TH AVE NE ROADWAY IMPROVEMENTS TEMPORARY CONSTRUCTION EASEMENT PARCEL NO. 2826059188

DRAWN BY: R. BRAND

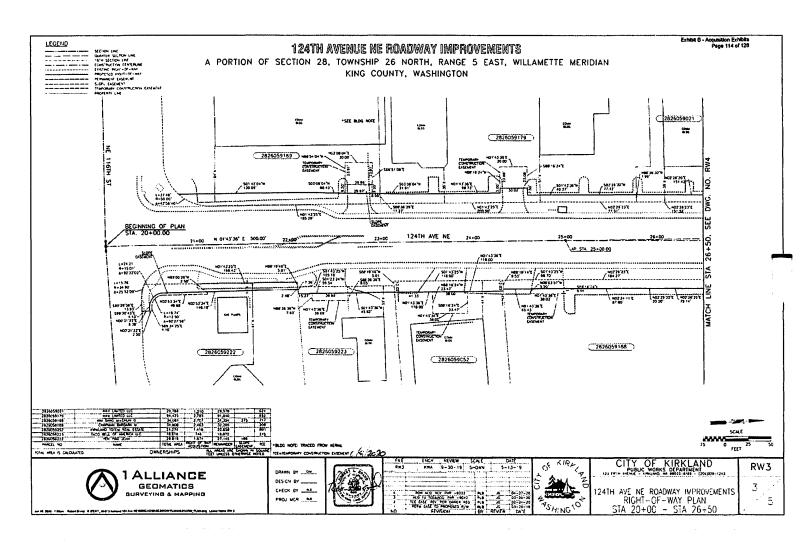
DATE: 10-22-2019




1 ALLIANCE GEOMATICS SURVEYING & MAPPING

1261A 120TH AVE NE Bellevue, Washington 98005

Ph: (425) 598-2200 Fax: (425) 502-8067





## Legal Description of Entire Property

OWNER: Yen Yiao Jean

PARCEL NO. 2826059222

THAT PORTION OF THE SOUTH HALF OF THE SOUTHWEST QUARTER OF THE SOUTHEAST OUARTER OF SECTION 28, TOWNSHIP 26 NORTH, RANGE 5 EAST, W.M., DESCRIBED AS FOLLOWS;

BEGINNING AT THE SOUTHEAST CORNER OF SAID SUBDIVISION;

THENCE SOUTH 88°19'17" WEST, ALONG THE SOUTH LINE OF SAID SUBDIVISION, A DISTANCE OF 708.81 FEET;

THENCE NORTH 01°17'15" EAST 431.82 FEET;

THENCE SOUTH 88°50'58" WEST 326.97 FEET TO THE SOUTHEASTERLY MARGIN OF SLATER AVENUE NORTHEAST;

THENCE SOUTH 41°14'03" WEST, ALONG SAID SOUTHEASTERLY MARGIN, 213.71 FEET TO A POINT ON A CURVE, THE CENTER OF WHICH BEARS SOUTH 84°11'27" EAST 360.00 FEET;

THENCE SOUTHERLY ALONG SAID CURVE TO THE LEFT, THROUGH A CENTRAL ANGLE OF 01°53'33" AN ARC DISTANCE OF 11.89 FEET;

THENCE SOUTH 03°55'00" WEST 61.21 FEET TO THE NORTH LINE OF THE SOUTH 205.00 FEET OF SAID SUBDIVISION AND TO THE TRUE POINT OF BEGINNING;

THENCE SOUTH 03°55'00" WEST, 153.17 FEET TO A POINT OF A CURVE;

THENCE ON A CURVE TO THE RIGHT, HAVING A RADIUS OF 25.00 FEET, THROUGH A CENTRAL ANGLE OF 84°24'17", AN ARC DISTANCE OF 36.83 FEET TO A POINT OF TANGENCY ON THE NORTH MARGIN OF NORTHEAST 116TH STREET;

THENCE SOUTH 89°19'17" WEST, ALONG SAID NORTH MARGIN, 152.30 FEET TO THE EAST MARGIN OF 124TH AVENUE NORTHEAST;

THENCE NORTH 01°43'38" EAST, ALONG SAID EAST MARGIN, 175.31 FEET TO THE NORTH LINE OF THE SOUTH 205.00 FEET OF SAID SUBDIVISION;

THENCE NORTH 88°19'17" EAST, ALONG SAID NORTH LINE, 181.70 FEE TO THE TRUE POINT OF BEGINNING;

EXCEPT THAT PORTION THEREOF CONVEYED TO THE CITY OF KIRKLAND BY DEED RECORDED UNDER RECORDING NO. 20020628003321;

(ALSO KNOWN AS A PORTION OF PARCEL A OF UNRECORDED KING COUNTY LOT LINE ADJUSTMENT NO. 384067);

TOGETHER WITH AN EASEMENT FOR INGRESS AND EGRESS OVER THAT PORTION OF THE SOUTH HALF OF THE SOUTHWEST QUARTER OF THE SOUTHEAST QUARTER OF SECTION 28, TOWNSHIP 26 NORTH, RANGE 5 EAST, W.M., DESCRIBED AS FOLLOWS;

BEGINNING AT THE SOUTHEAST CORNER OF SAID SUBDIVISION;

THENCE SOUTH 88°19'17" WEST, ALONG THE SOUTH LINE OF SAID SUBDIVISION, A DISTANCE OF 708.81 FEET;

THENCE NORTH 01°17'15" EAST, 431.82 FEET;

THENCE SOUTH 88°50'58" EAST 326.97 FEET TO THE SOUTHEASTERLY MARGIN OF SLATER AVE NORTHEAST;

THENCE SOUTH 41°14'03" WEST, ALONG SAID SOUTHEASTERLY MARGIN, 213.71 FEET TO A POINT ON A CURVE, THE CENTER OF WHICH BEARS SOUTH 84°11'27" EAST, 360.00 FEET;

THENCE SOUTHERLY ALONG SAID CURVE TO THE LEFT, THROUGH A CENTRAL ANGLE OF 01°53'33" AN ARC DISTANCE OF 11.89 FEET;

THENCE SOUTH 03°55'00" WEST 61.21 FEET TO THE NORTH LINE OF THE SOUTH 205.00 FEET OF SAID SUBDIVISION;

THENCE SOUTH 88°19'17" WEST, ALONG SAID NORTH LINE, 181.70 FEET TO THE EAST MARGIN OF 124TH AVENUE NORTHEAST AND THE TRUE POINT OF BEGINNING;

THENCE NORTH 01°43'38" EAST ALONG SAID EAST MARGIN 55.00 FEET;

THENCE SOUTH 44°58'33" EAST, 75.44 FEET TO A POINT WHICH BEARS NORTH 88°19'17" EAST 55.00 FEET FROM THE TRUE POINT OF BEGINNING;

THENCE SOUTH 88°19'17" WEST 55.00 FEET TO THE TRUE POINT OF BEGINNING;

(ALSO KNOWN AS A PORTION OF PARCEL B OF THE UNRECORDED KING COUNTY LOT LINE ADJUSTMENT NO. 384067);

SITUATE IN THE CITY OF KIRKLAND, COUNTY OF KING, STATE OF WASHINGTON.

## Legal Description of Right of Way Acquisition

A PORTION OF THE FOLLOWING DESCRIBED PARCEL;

THAT PORTION OF THE SOUTH HALF OF THE SOUTHWEST QUARTER OF THE SOUTHEAST QUARTER OF SECTION 28, TOWNSHIP 26 NORTH, RANGE 5 EAST, W.M., DESCRIBED AS FOLLOWS;

BEGINNING AT THE SOUTHEAST CORNER OF SAID SUBDIVISION;

THENCE SOUTH 88°19'17" WEST, ALONG THE SOUTH LINE OF SAID SUBDIVISION, A DISTANCE OF 708.81 FEET:

THENCE NORTH 01°17'15" EAST 431.82 FEET;

THENCE SOUTH 88°50'58" WEST 326.97 FEET TO THE SOUTHEASTERLY MARGIN OF SLATER AVENUE NORTHEAST;

THENCE SOUTH 41°14'03" WEST, ALONG SAID SOUTHEASTERLY MARGIN, 213.71 FEET TO A POINT ON A CURVE. THE CENTER OF WHICH BEARS SOUTH 84°11'27" EAST 360.00 FEET;

THENCE SOUTHERLY ALONG SAID CURVE TO THE LEFT, THROUGH A CENTRAL ANGLE OF 01°53'33" AN ARC DISTANCE OF 11.89 FEET;

THENCE SOUTH 03°55'00" WEST 61.21 FEET TO THE NORTH LINE OF THE SOUTH 205.00 FEET OF SAID SUBDIVISION AND TO THE TRUE POINT OF BEGINNING;

THENCE SOUTH 03°55'00" WEST, 153.17 FEET TO A POINT OF A CURVE;

THENCE ON A CURVE TO THE RIGHT, HAVING A RADIUS OF 25.00 FEET, THROUGH A CENTRAL ANGLE OF 84°24'17", AN ARC DISTANCE OF 36.83 FEET TO A POINT OF TANGENCY ON THE NORTH MARGIN OF NORTHEAST 116TH STREET;

THENCE SOUTH 89°19'17" WEST, ALONG SAID NORTH MARGIN, 152.30 FEET TO THE EAST MARGIN OF 124TH AVENUE NORTHEAST:

THENCE NORTH 01°43'38" EAST, ALONG SAID EAST MARGIN, 175.31 FEET TO THE NORTH LINE OF THE SOUTH 205.00 FEET OF SAID SUBDIVISION;

THENCE NORTH 88°19'17" EAST, ALONG SAID NORTH LINE, 181.70 FEE TO THE TRUE POINT OF BEGINNING;

EXCEPT THAT PORTION THEREOF CONVEYED TO THE CITY OF KIRKLAND BY DEED RECORDED UNDER RECORDING NO. 20020628003321;

(ALSO KNOWN AS A PORTION OF PARCEL A OF UNRECORDED KING COUNTY LOT LINE ADJUSTMENT NO. 384067);

TOGETHER WITH AN EASEMENT FOR INGRESS AND EGRESS OVER THAT PORTION OF THE SOUTH HALF OF THE SOUTHWEST QUARTER OF THE SOUTHEAST QUARTER OF SECTION 28, TOWNSHIP 26 NORTH, RANGE 5 EAST, W.M., DESCRIBED AS FOLLOWS;

BEGINNING AT THE SOUTHEAST CORNER OF SAID SUBDIVISION:

THENCE SOUTH 88°19'17" WEST, ALONG THE SOUTH LINE OF SAID SUBDIVISION, A DISTANCE OF 708.81 FEET;

THENCE NORTH 01°17'15" EAST, 431.82 FEET;

THENCE SOUTH 88°50'58" EAST 326.97 FEET TO THE SOUTHEASTERLY MARGIN OF SLATER AVE NORTHEAST;

THENCE SOUTH 41°14'03" WEST, ALONG SAID SOUTHEASTERLY MARGIN, 213.71 FEET TO A POINT ON A CURVE, THE CENTER OF WHICH BEARS SOUTH 84°11'27" EAST, 360.00 FEET;

THENCE SOUTHERLY ALONG SAID CURVE TO THE LEFT, THROUGH A CENTRAL ANGLE OF 01°53'33" AN ARC DISTANCE OF 11.89 FEET;

THENCE SOUTH 03°55'00" WEST 61.21 FEET TO THE NORTH LINE OF THE SOUTH 205.00 FEET OF SAID SUBDIVISION;

THENCE SOUTH 88°19'17" WEST, ALONG SAID NORTH LINE, 181.70 FEET TO THE EAST MARGIN OF 124TH AVENUE NORTHEAST AND THE TRUE POINT OF BEGINNING;

THENCE NORTH 01°43'38" EAST ALONG SAID EAST MARGIN 55.00 FEET;

THENCE SOUTH 44°58'33" EAST, 75.44 FEET TO A POINT WHICH BEARS NORTH 88°19'17" EAST 55.00 FEET FROM THE TRUE POINT OF BEGINNING;

THENCE SOUTH 88°19'17" WEST 55.00 FEET TO THE TRUE POINT OF BEGINNING;

(ALSO KNOWN AS A PORTION OF PARCEL B OF THE UNRECORDED KING COUNTY LOT LINE ADJUSTMENT NO. 384067);

SITUATE IN THE CITY OF KIRKLAND, COUNTY OF KING, STATE OF WASHINGTON.

SAID RIGHT OF WAY ACQUISITION DESCRIBED AS FOLLOWS:

BEGINNING AT THE SOUTHWEST CORNER OF SAID PARCEL, SAID CORNER BEING THE INTERSECTION OF THE EAST MARGIN OF 124TH AVENUE NORTHEAST AND THE NORTH MARGIN OF NORTHEAST 116TH STREET;

THENCE NORTH 01°43'25" EAST, ALONG SAID EAST MARGIN, A DISTANCE OF 166.43 FEET TO THE NORTHWEST CORNER OF SAID PARCEL AND AN ANGLE POINT IN SAID EAST MARGIN;

THENCE NORTH 88°19'46" EAST, ALONG SAID EAST MARGIN, A DISTANCE OF 5.01 FEET TO A POINT 47 FEET PERPENDICULARLY EAST OF THE CENTERLINE FOR 124TH AVENUE NORTHEAST;

THENCE CONTINUING NORTH 88°19'46" EAST, ALONG THE NORTH LINE OF SAID PARCEL, A DISTANCE OF 2.48 FEET:

THENCE SOUTH 00°53'34" WEST, A DISTANCE OF 146.18 FEET TO A NON-TANGENT CURVE TO THE LEFT, THE CENTER OF WHICH BEARS SOUTH 87°10'58" EAST WITH A RADIUS OF 15.01 FEET;

THENCE SOUTHEASTERLY, ALONG SAID CURVE, THROUGH A CENTRAL ANGLE OF 92°22'02" AND AN ARC DISTANCE OF 24.21 FEET;

THENCE SOUTH 89°30'43" EAST, A DISTANCE OF 4.10 FEET;

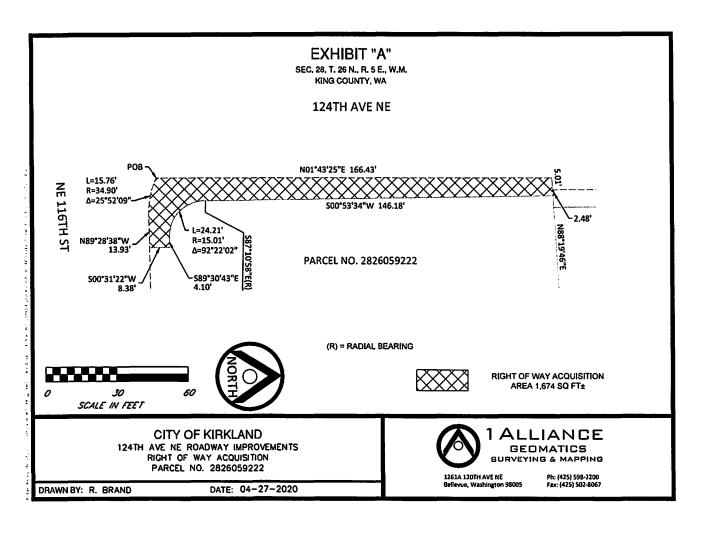
THENCE SOUTH 00°31'22" WEST, A DISTANCE OF 8.38 FEET TO THE NORTH MARGIN OF NORTHEAST 116TH STREET;

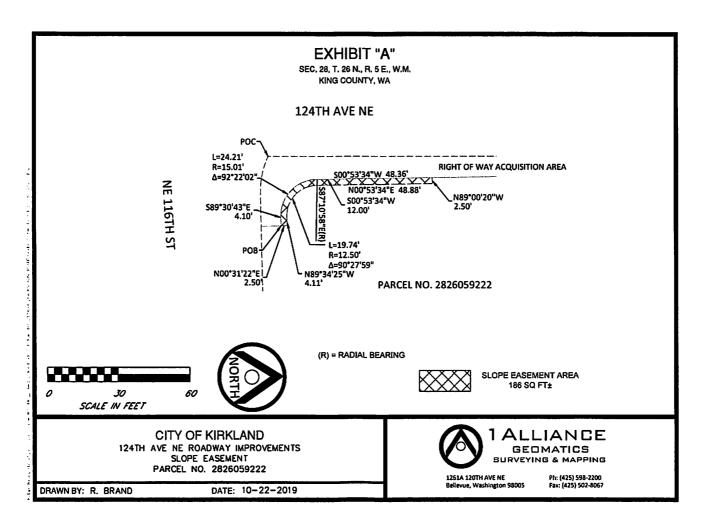
THENCE NORTH 89°28'38" WEST, ALONG SAID NORTH MARGIN, A DISTANCE OF 13.93 FEET TO A TANGENT CURVE TO THE RIGHT WITH A RADIUS OF 34.90 FEET;

THENCE WESTERLY ALONG SAID CURVE, THROUGH A CENTRAL ANGLE OF 25°52'09" AND AN ARC DISTANCE OF 15.76 FEET TO THE POINT OF BEGINNING.

CONTAINING 1,674 SQUARE FEET, MORE OR LESS.







## Legal Description of Entire Property

OWNER: Taco Bell of America LLC

PARCEL NO. 2826059223

THAT PORTION OF THE SOUTH HALF OF THE SOUTHWEST QUARTER OF THE SOUTHEAST QUARTER OF SECTION 28, TOWNSHIP 26 NORTH, RANGE 5 EAST, W.M., IN KING COUNTY, WASHINGTON, DESCRIBED AS FOLLOWS;

COMMENCING AT THE SOUTHEAST CORNER OF SAID SUBDIVISION;

THENCE SOUTH 88°19'17" WEST ALONG THE SOUTH LINE OF SAID SUBDIVISION A DISTANCE OF 708.81 FEET:

THENCE NORTH 01°17'15" EAST 431.82 FEET;

THENCE SOUTH 88°50'58" WEST 326.97 FEET TO THE SOUTHEASTERLY MARGIN OF SLATER AVENUE NORTHEAST;

THENCE SOUTH 41°14'03" WEST ALONG SAID SOUTHEASTERLY MARGIN 213.71 FEET TO A POINT ON A CURVE, THE CENTER OF WHICH BEARS SOUTH 84°11'27" EAST 360.00 FEET, SAID CENTER HEREINAFTER CALLED POINT 'A';

THENCE SOUTHERLY ALONG SAID CURVE TO THE LEFT, THROUGH A CENTRAL ANGLE OF 1°53'33" AN ARC DISTANCE OF 11.89 FEET TO THE POINT OF BEGINNING;

THENCE NORTHEASTERLY ALONG SAID CURVE TO THE RIGHT, THE CENTER OF SAID CURVE BEING AFOREMENTIONED POINT 'A', THROUGH A CENTRAL ANGLE OF 7°06'37", AN ARC DISTANCE OF 44.67 FEET TO THE NORTH LINE OF THE SOUTH 310.00 FEET OF SAID SUBDIVISION; THENCE SOUTH 88°19'17" WEST ALONG SAID SOUTH LINE 188.52 FEET TO THE EAST MARGIN OF 124TH AVENUE NORTHEAST;

THENCE NORTH 88°19'17" EAST ALONG SAID NORTH LINE 181.70 FEET TO A POINT WHICH BEARS SOUTH 03°55'00" WEST FROM THE POINT OF BEGINNING:

THENCE NORTH 03°55'00" EAST 61.21 FEET TO THE POINT OF BEGINNING;

EXCEPT FOR THE WESTERLY 5 FEET AS DESCRIBED IN WARRANTY DEED PER RECORDING NUMBER 20151027001104, RECORDS OF KING COUNTY, WASHINGTON.

## Legal Description of Right of Way Acquisition

#### A PORTION OF THE FOLLOWING DESCRIBED PARCEL;

THAT PORTION OF THE SOUTH HALF OF THE SOUTHWEST QUARTER OF THE SOUTHEAST QUARTER OF SECTION 28, TOWNSHIP 26 NORTH, RANGE 5 EAST, W.M., IN KING COUNTY, WASHINGTON, DESCRIBED AS FOLLOWS;

COMMENCING AT THE SOUTHEAST CORNER OF SAID SUBDIVISION:

THENCE SOUTH 88°19'17" WEST ALONG THE SOUTH LINE OF SAID SUBDIVISION A DISTANCE OF 708.81 FEET; THENCE NORTH 01°17'15" EAST 431.82 FEET; THENCE SOUTH 88°50'58" WEST 326.97 FEET TO THE SOUTHEASTERLY MARGIN OF SLATER AVENUE

THENCE SOUTH 88°50'58" WEST 326.97 FEET TO THE SOUTHEASTERLY MARGIN OF SLATER AVENUE NORTHEAST;

THENCE SOUTH 41°14'03" WEST ALONG SAID SOUTHEASTERLY MARGIN 213.71 FEET TO A POINT ON A CURVE, THE CENTER OF WHICH BEARS SOUTH 84°11'27" EAST 360.00 FEET, SAID CENTER HEREINAFTER CALLED POINT 'A':

THENCE SOUTHERLY ALONG SAID CURVE TO THE LEFT, THROUGH A CENTRAL ANGLE OF 1°53'33" AN ARC DISTANCE OF 11.89 FEET TO THE POINT OF BEGINNING;

THENCE NORTHEASTERLY ALONG SAID CURVE TO THE RIGHT, THE CENTER OF SAID CURVE BEING AFOREMENTIONED POINT 'A', THROUGH A CENTRAL ANGLE OF 7°06'37", AN ARC DISTANCE OF 44.67 FEET TO THE NORTH LINE OF THE SOUTH 310.00 FEET OF SAID SUBDIVISION;

THENCE SOUTH 88°19'17" WEST ALONG SAID SOUTH LINE 188.52 FEET TO THE EAST MARGIN OF 124TH AVENUE NORTHEAST:

THENCE NORTH 88°19'17" EAST ALONG SAID NORTH LINE 181.70 FEET TO A POINT WHICH BEARS SOUTH 03°55'00" WEST FROM THE POINT OF BEGINNING;

THENCE NORTH 03°55'00" EAST 61.21 FEET TO THE POINT OF BEGINNING:

EXCEPT FOR THE WESTERLY 5 FEET AS DESCRIBED IN WARRANTY DEED PER RECORDING NUMBER 20151027001104, RECORDS OF KING COUNTY, WASHINGTON.

#### SAID ACQUISITION DESCRIBED AS FOLLOWS:

BEGINNING AT THE SOUTHWEST CORNER OF SAID PARCEL BEING THE EAST MARGIN OF 124TH AVENUE NE, A DISTANCE OF 47 FEET PERPENDICULARLY EAST OF THE ROAD CENTERLINE;


THENCE NORTH 88°19'46" EAST, ALONG THE SOUTH LINE OF SAID PARCEL, A DISTANCE OF 7.36 FEET; THENCE NORTH 01°23'24" EAST, A DISTANCE OF 54.96 FEET;

THENCE NORTH 88°36'36" WEST, A DISTANCE OF 2.03 FEET TO A LINE 5 FEET PERPENDICULARLY EAST OF AND PARALLEL WITH SAID EAST MARGIN:

THENCE NORTH 01°43'25" EAST, ALONG SAID PARALLEL LINE, A DISTANCE OF 50.09 FEET TO THE NORTH PARCEL LINE;

THENCE SOUTH 88°19'46" WEST, ALONG SAID NORTH LINE, A DISTANCE OF 5.01 FEET TO SAID EAST MARGIN; THENCE SOUTH 01°43'25" EAST, ALONG SAID EAST MARGIN, A DISTANCE OF 105.18 FEET TO THE POINT OF BEGINNING.

CONTAINING 646 SQUARE FEET, MORE OR LESS.



## Legal Description of Entire Property

OWNER: Taco Bell of America LLC

PARCEL NO. 2826059223

THAT PORTION OF THE SOUTH HALF OF THE SOUTHWEST QUARTER OF THE SOUTHEAST QUARTER OF SECTION 28, TOWNSHIP 26 NORTH, RANGE 5 EAST, W.M., IN KING COUTY, WASHINGTON, DESCRIBED AS FOLLOWS;

COMMENCING AT THE SOUTHEAST CORNER OF SAID SUBDIVISION;

THENCE SOUTH 88°19'17" WEST ALONG THE SOUTH LINE OF SAID SUBDIVISION A DISTANCE OF 708.81 FEET;

THENCE NORTH 01°17'15" EAST 431.82 FEET:

THENCE SOUTH 88°50'58" WEST 326.97 FEET TO THE SOUTHEASTERLY MARGIN OF SLATER AVENUE NORTHEAST;

THENCE SOUTH 41°14'03" WEST ALONG SAID SOUTHEASTERLY MARGIN 213.71 FEET TO A POINT ON A CURVE, THE CENTER OF WHICH BEARS SOUTH 84°11'27" EAST 360.00 FEET, SAID CENTER HEREINAFTER CALLED POINT 'A';

THENCE SOUTHERLY ALONG SAID CURVE TO THE LEFT, THROUGH A CENTRAL ANGLE OF 1°53'33" AN ARC DISTANCE OF 11.89 FEET TO THE POINT OF BEGINNING;

THENCE NORTHEASTERLY ALONG SAID CURVE TO THE RIGHT, THE CENTER OF SAID CURVE BEING AFOREMENTIONED POINT 'A', THROUGH A CENTRAL ANGLE OF 7°06'37", AN ARC DISTANCE OF 44.67 FEET TO THE NORTH LINE OF THE SOUTH 310.00 FEET OF SAID SUBDIVISION;

THENCE SOUTH 88°19'17" WEST ALONG SAID SOUTH LINE 188.52 FEET TO THE EAST MARGIN OF 124TH AVENUE NORTHEAST;

THENCE NORTH 88°19'17" EAST ALONG SAID NORTH LINE 181.70 FEET TO A POINT WHICH BEARS SOUTH 03°55'00" WEST FROM THE POINT OF BEGINNING:

THENCE NORTH 03°55'00" EAST 61.21 FEET TO THE POINT OF BEGINNING;

EXCEPT FOR THE WESTERLY 5 FEET AS DESCRIBED IN WARRANTY DEED PER RECORDING NUMBER 20151027001104, RECORDS OF KING COUNTY, WASHINGTON.

### Legal Description of Temporary Construction Easement

THAT PORTION OF THE SOUTH HALF OF THE SOUTHWEST QUARTER OF THE SOUTHEAST QUARTER OF SECTION 28, TOWNSHIP 26 NORTH, RANGE 5 EAST, W.M., IN KING COUTY, WASHINGTON, DESCRIBED AS FOLLOWS:

COMMENCING AT THE SOUTHEAST CORNER OF SAID SUBDIVISION;

THENCE SOUTH 88°19'17" WEST ALONG THE SOUTH LINE OF SAID SUBDIVISION A DISTANCE OF 708.81 FEET;

THENCE NORTH 01°17'15" EAST 431.82 FEET:

THENCE SOUTH 88°50'58" WEST 326.97 FEET TO THE SOUTHEASTERLY MARGIN OF SLATER AVENUE NORTHEAST;

THENCE SOUTH 41°14'03" WEST ALONG SAID SOUTHEASTERLY MARGIN 213.71 FEET TO A POINT ON A CURVE, THE CENTER OF WHICH BEARS SOUTH 84°11'27" EAST 360.00 FEET, SAID CENTER HEREINAFTER CALLED POINT 'A';

THENCE SOUTHERLY ALONG SAID CURVE TO THE LEFT, THROUGH A CENTRAL ANGLE OF 1°53'33" AN ARC DISTANCE OF 11.89 FEET TO THE POINT OF BEGINNING;

THENCE NORTHEASTERLY ALONG SAID CURVE TO THE RIGHT, THE CENTER OF SAID CURVE BEING AFOREMENTIONED POINT 'A', THROUGH A CENTRAL ANGLE OF 7°06'37", AN ARC DISTANCE OF 44.67 FEET TO THE NORTH LINE OF THE SOUTH 3 10.00 FEET OF SAID SUBDIVISION:

THENCE SOUTH 88°19'17" WEST ALONG SAID SOUTH LINE 188.52 FEET TO THE EAST MARGIN OF 124TH AVENUE NORTHEAST:

THENCE NORTH 88°19'17" EAST ALONG SAID NORTH LINE 181.70 FEET TO A POINT WHICH BEARS SOUTH 03°55'00" WEST FROM THE POINT OF BEGINNING;

THENCE NORTH 03°55'00" EAST 61.21 FEET TO THE POINT OF BEGINNING;

EXCEPT FOR THE WESTERLY 5 FEET AS DESCRIBED IN WARRANTY DEED PER RECORDING NUMBER 20151027001104, RECORDS OF KING COUNTY, WASHINGTON.

SAID EASEMENT DESCRIBED AS FOLLOWS:

COMMENCING AT THE SOUTHWEST CORNER OF SAID PARCEL BEING THE EAST MARGIN OF 124TH AVENUE NE, A DISTANCE OF 47 FEET PERPENDICULARLY EAST OF THE ROAD CENTERLINE; THENCE NORTH 88°19'46" EAST, ALONG THE SOUTH LINE OF SAID PARCEL, A DISTANCE OF 7.36 FEET; THENCE NORTH 01°23'24" EAST, A DISTANCE OF 15.27 FEET TO THE POINT OF BEGINNING;

THENCE CONTINUING NORTH 01°23'24" EAST, A DISTANCE OF 39.69 FEET TO A POINT HEREINAFTER KNOWN AS POINT A:

THENCE SOUTH 88°36'36" EAST, A DISTANCE OF 8.05 FEET;

THENCE SOUTH 01°43'36" WEST, A DISTANCE OF 39.69 FEET;

THENCE NORTH 88°36'36" WEST, A DISTANCE OF 7.82 FEET TO THE POINT OF BEGINNING.

TOGETHER WITH THE FOLLOWING DESCRIBED AREA:

COMMENCING AT SAID POINT A, THENCE NORTH 88°36'36" WEST, A DISTANCE OF 2.03 FEET TO A LINE 5 FEET PERPENDICULARLY EAST OF AND PARALLEL WITH SAID EAST MARGIN; THENCE NORTH 01°43'25" EAST, ALONG SAID PARALLEL LINE, A DISTANCE OF 29.16 FEET TO THE POINT OF BEGINNING;

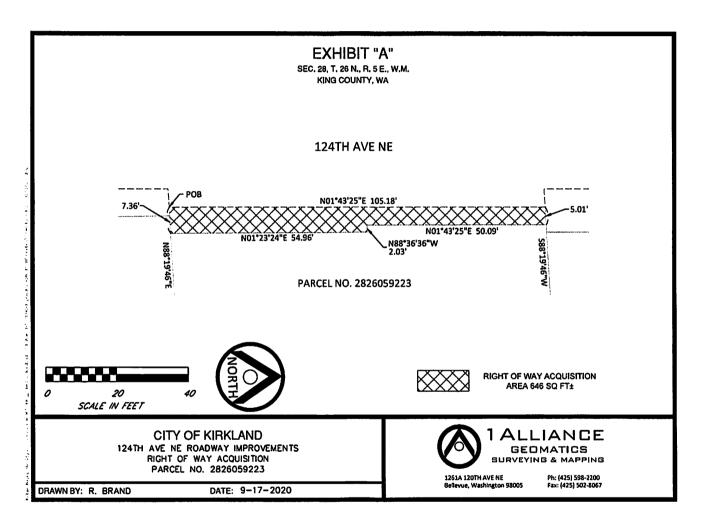
THENCE CONTINUING NORTH 01°43'25" EAST, ALONG SAID PARALLEL LINE, A DISTANCE OF 20.93 FEET TO THE NORTH LINE OF SAID PARCEL;

THENCE NORTH 88°19'46" EAST, ALONG SAID NORTH LINE, A DISTANCE OF 5.13 FEET;

THENCE SOUTH 01°43'36" WEST, A DISTANCE OF 7.68 FEET TO A NON-TANGENT CURVE TO THE LEFT WITH A RADIUS OF 20.50 FEET AND A RADIAL BEARING OF SOUTH 46°53'35" WEST; THENCE SOUTHWESTERLY, ALONG SAID CURVE TO THE LEFT, THROUGH A CENTRAL ANGLE OF 41°22'34" AND AN ARC LENGTH OF 14.80 FEET TO THE POINT OF BEGINNING.

CONTAINING 375 SQUARE FEET, MORE OR LESS.





#### **EXHIBIT "A"** SEC. 28, T. 26 N., R. 5 E., W.M. KING COUNTY, WA 124TH AVE NE N01\*43'25"E N01\*43'25"E 29.16 -POC 20.93 RIGHT OF WAY ACQUISITION AREA POB-N01°23'24"E 39.69 N88\*36'36"W POB-2.03 Δ=41\*22'34" R=20.50' POINT A S01°43'36"W 39.69 L=14.80' S88\*36'36"E N88\*36'36"W 7.82 8.05 S01°43'36"W\_ 7.68 PARCEL NO. 2826059223 R(1) = RADIAL BEARING = \$46°53'35"E TEMPORARY CONSTRUCTION EASEMENT AREA 20 375 SQ FT± SCALE IN FEET CITY OF KIRKLAND 1 ALLIANCE 124TH AVE NE ROADWAY IMPROVEMENTS GEOMATICS TEMPORARY CONSTRUCTION EASEMENT SURVEYING & MAPPING PARCEL NO. 2826059223 1261A 120TH AVE NE Bellevue, Washington 98005 Ph: (425) 598-2200 Fax: (425) 502-8067 DRAWN BY: R. BRAND DATE: 9-17-2020